# **ANNUAL REPORT**

# On the Greek National Fisheries Data Collection Program for 2012

(IN APPLICATION OF EC DECISION 93/2010)

# MINISTRY OF RURAL DEVELOPMENT AND FOOD DIRECTORATE GENERAL FOR FISHERIES

**MAY 2013** 

## TABLE OF CONTENTS

I. GENERAL FRAMEWORK	5
II. NATIONAL DATA COLLECTION ORGANIZATION	6
II. A. National correspondent and participating institutes	6
II B Regional and International coordination	7
II B 1 Attendance of International meetings	7
II B 2 Follow-up of regional and international recommendations	7
III MODULE OF THE EVALUATION OF THE FISHING SECTOR	9
III A General description of the fishing sector	9
III B Economic variables	9
III B 1 Achievements: results and deviation from NP proposal	9
III B 2 Data quality: results and deviation from NP proposal	9
III B 3 Follow-up of Regional and international recommendations	9
III B 4 Actions to avoid shortfalls	9
III C. Metier-related variables	9
III C 1 Achievements: results and deviation from NP proposal	9
III C 2 Data quality: results and deviation from NP proposal	10
III C 3 Follow-up of Regional and international recommendations	10
III C 4 Actions to avoid shortfalls	12
III D. Recreational fisheries	12
III D 1 Achievements: results and deviation from NP proposal	12
III D 2 Data quality: results and deviation from NP proposal	12
III D 3 Follow-up of Regional and international recommendations	12
III D 4 Actions to avoid shortfalls	13
III E Stock-related variables	13
III E 1 Achievements: results and deviation from NP proposal	13
III E 2 Data quality: results and deviation from NP proposal	13
III E 3 Follow-up of Regional and international recommendations	13
III E 4 Actions to avoid shortfalls	13
III E 5 Monitoring of commercial eel	13
III F Transversal variables	13
III F 1 Capacity	13
III F 1 1 Achievements: results and deviation from NP proposal	13
III F 1 2 Data quality: results and deviation from NP proposal	13
III F 1 3 Actions to avoid shortfalls	14
III F 2 Effort	14
III F 2 1 Achievements: results and deviation from NP proposal	14

III F 2 2 Data qualit	y: results and deviation from NP proposal	14
III F 2 3 Follow-up	of Regional and international recommendations	14
III F 2 4 Actions to	avoid shortfalls	14
III F 3 Landings		14
III F 3 1 Achieveme	ents: results and deviation from NP proposal	14
III F 3 2 Data qualit	y: results and deviation from NP proposal	14
III F 3 3 Follow-up	of Regional and international recommendations	14
III F 3 4 Actions to	avoid shortfalls	14
III G Research surveys	s at sea	14
III G 1 Achievemen	ts: results and deviation from NP proposal	14
III G 2 Data quality	: results and deviation from NP proposal	18
III G 3 Follow-up of	f Regional and international recommendations	18
III G 4 Actions to av	void shortfalls	18
IV MODULE OF THE AQUACULTURE AND PE	E EVALUATION OF THE ECONOMIC SITUATION OF THE ROCESSING INDUSTRY	19
IV A Collection of	data concerning the aquaculture	19
IV A 1 Achievemen	nts: results and deviation from NP proposal	19
IV A 2 Data quality	: results and deviation from NP proposal	19
IV A 3 Follow-up of	f Regional and international recommendations	19
IV A 4 Actions to a	void shortfalls	19
IV B Collection of	data concerning the processing industry	19
IV B 1 Achievemen	ts: results and deviation from NP proposal	19
IV.B.2 Data quality:	: Results and deviation from NP proposal	20
IV.B.3 Follow-up of	f Regional and international recommendations	21
IV.B.4: Actions to a	void shortfalls	21
V. MODULE OF EVAL MARINE ECOSYSTEM	UATION OF THE EFFECTS OF THE FISHING SECTOR ON THE	21
V. 1. Achievements	: results and deviation from NP proposal	21
V 2 Actions to avoid	d shortfalls	21
VI. MODULE FOR MAN	IAGEMENT AND USE OF THE DATA	21
VI 1 Achievements:	results and deviation from NP proposal	21
VI 2 Actions to avoi	id shortfalls	22
VII FOLLOW-UP OF ST	ECF RECOMMENDATIONS	22
VIII LIST OF ACRONYN	MS AND ABBREVIATIONS	29
IX. COMMENTS, SUGG	ESTIONS AND REFLECTIONS	30
X. REFERENCES		30
XI. ANNEXES		31
ANNEX I: PILOT STUDY	Y FOR THE EEL 2012	31

1	Intro	duction	36
	1.1	General information for Greece.	36
	1.2	Organization of the Eel Management Units	37
	1.3	Description of the Eel Management Units	37
	1.4	Fishing activity	39
	1.5	Life cycle of the species A. anguilla	40
2	Time	e-series data	42
	2.1	Landings	42
	2.1. 2.1. <b>2.2</b>	$\epsilon$	42 42 42
	2.2. 2.2. <b>2.3</b>		42 55 55
	2.3. 2.3. <b>2.4</b>	11 7 6	55 55 56
	2.4. 2.4. <b>2.5</b>		56 57 57
3	Fish	ing Effort	58
	3.1	Glass eels	58
	3.2	Yellow eels	58
	3.3	Silver eels	58
4	Catc	hes and landings for year 2012	59
	4.1	Glass eels	59
	4.2	Yellow eels	59
	4.3	Silver eels	59
	4.3. 4.3. <b>4.4</b>		59 60 61
5	Catc	h composition by age and length for 2012	62
	5.1	Length-frequency distribution	62
	5.1. 5.1. <b>5.2</b>		62 63 64
6	5.2. 5.2. Othe		64 64 66
	6.1	Lengths, weights and Growth	66
	6.1	1 Eastern Macedonia and Thrace	66

6.1.2 Western Greece 6.2 Parasites and other diseases	66 67
<ul><li>6.2.1 Eastern Macedonia and Thrace</li><li>6.3 Contaminants</li></ul>	67 68
6.4 Predators	68
7 Standardization and harmonization of methodo	ology 69
8 Other anthropogenic impacts.	72
8.1 Dams	72
9 Scientific studies for the restoration of the fish	stock. 73
10 Overview, conclusions and recommendations	73
11 References	76

#### I. GENERAL FRAMEWORK

The current document presents the Annual Report on the work carried for the Greek National Programme (NP) for the collection of data in the fisheries sector for the year 2012. The programme has been carried out following the rules of the:

Commission Regulation No 199/2008 establishing a Community framework for the collection, management and use of data in the fisheries sector and support for scientific advice regarding the Common Fisheries Policy

Commission Regulation No 665/2008 laying down detailed rules for the application of Council Regulation (EC) No 199/2008 concerning the establishment of a Community framework for the collection, management and use of data in the fisheries sector and support for scientific advice regarding the Common Fisheries Policy.

Commission Decision 2010/93/EU adopting a multiannual Community programme for the collection, management and use of data in the fisheries sector for the period 2011-2013.

The format of the document follows the most recent guidelines from the Commission.

Due to administrative and financial obstacles, DCF has not been applied since 2007 (with the exception of 2nd half of 2008). The Greek Law 4072/2012 (passed in April 2012), resolved the main problems. However the late authorization of the budget in December 2012 allowed the implementation of only some modules of 2012 NP. Thus, collection of data concerning the processing industry (IV.B) and a pilot study on eel fishery (III.D) was fully implemented. Concerning the research surveys at sea (III.G.) only a part from the MEDIAS survey was implemented. Data for Metier-related variables (III.C) and Stock-related variables (III.F) were collected only for the longline métier targeting swordfish (LLD\_LPF\_0\_0\_0 SWO).

The only derogation requested by Greece is presented in the following table:

Short title of derogation	NP proposal section	Type of data - Variable	Region	Derogation approved or rejected	Year of approval or rejection	Reason / Justification for derogation
Derogation in relation to the collection of catches of Bluefin tuna by recreational fisheries	OF THE	Catches	Mediterran ean Sea	Approved	2005	The Fishery of large pelagic species(i) can only be practiced by professional fishermen with a special licence, (ii) is forbidden by the Greek law for recreational fishermen

#### II. NATIONAL DATA COLLECTION ORGANIZATION

#### II. A. National correspondent and participating institutes

National correspondent: General Directorate of Fisheries Focal Point : Apostolos Karagiannakos

Address: General Directorate of Fisheries, Ministry of Rural Development and Food (MRDF)

150 Sygrou Ave., 17671, Athens, Greece

Tel. +30-210-9287183 Fax: +30-210-9287120 e-mail: syg023@minagric.gr

The National Fisheries Data Collection Program for Greece was carried out by the following

institutes.

#### HELLENIC AGRICULTURAL ORGANIZATION – DEMETER Project Co-ordinator

Address: 1 Androu & Patision Aven., 11 257 Athens, GREECE

Tel: +30-210-8231277 E-mail: mdir@otenet.gr Fax: +30-210-8231438

#### FISHERIES RESEARCH INSTITUTE (F.R.I)

Address: 64007 N. Peramos, Kavala, GREECE

Tel.: +30 25940 22691-3 Fax: +30 25940 22222

E-mail: fri@inale.gr, akallian@inale.gr;

web-site: http://www.inale.gr

The FRI is a semi state marine research organisation charged with the collection of scientific data on the fisheries sector in North and Central Aegean Sea, and on processing industry.

#### AGRICULTURAL ECONOMICS AND POLICY RESEARCH INSTITUTE (AG.E.P.R.I)

Address: Terma Alkmanos, Ilisia

115 28, Athens, GREECE Tel. +30-210-2756596 Fax +30-210-2751937

Email: tzouramani.inagrop@nagref.gr

http://www.agreri.gr

The AG.E.P.R.I is a semi state research organisation charged with the collection of economic data on the fisheries sector and on processing industry.

#### HELLENIC CENTRE FOR MARINE RESEARCH (H.C.M.R.)

Address: 16604 A. Kosmas, Hellinikon, Athens, Greece

Tel.: +30 210 9821354 Fax : +30 210 9811713 E-mail: amachias@hcmr.gr

# HELLENIC CENTRE FOR MARINE RESEARCH (H.C.M.R.) INSTITUTE OF MARINE BIOLOGY OF CRETE

Address :P.O. Box 2214 71003 Iraklion, Crete, Greece

Tel: +30-2810-337801 Fax: +30-2810-337853 Email: gtserpes@hcmr.gr

The H.C.M.R is a semi state marine research organisation charged with the collection of scientific data on the fisheries sector in South Aegean Sea, Ionian Sea and Cretan Sea.

No national co-ordination meetings have been held as the modules that were implemented didn't need coordination of the participating institutes.

#### **II B Regional and International coordination**

#### II B 1 ATTENDANCE OF INTERNATIONAL MEETINGS

Standard table II.B.1 indicates which meetings have been attended by Greece.

Only a small number of meetings were attended by MS because the travelling expenses were not covered by the MS as a result of the reduction of public expenses. Consequently, the staff of the institutes participated in some of the meetings by covering the travelling expenses with their own expenditure.

#### II B 2 FOLLOW-UP OF REGIONAL AND INTERNATIONAL RECOMMENDATIONS

The list of recommendations made by the RCM and the action taken by the MS is reported in the following table:

Metier-related variables: on the accuracy of geographical origin of landings				
	and effort data			
RCM Med&BS 2012 Recommendation	The RCM Med&BS recalls its 2008 recommendation and recommends MS to investigate the accuracy of the geographical origin of landings and effort data (using the VMS data where possible). This information should be reviewed during the next RCM Med & BS.	MS has followed the recommendation		
Follow-up actions needed	Wed & BS.			
Responsible persons fo follow-up actions	,			
Time frame (Deadline)	Before next RCM Med& BS			
	se			
RCM Med&BS 2012 Recommendation	On the regional database  M Med&BS 2012  The Group agreed that the Med&BS RDB will include biological and transversal data. It was decided that economic and survey data will be excluded for the time being from the RDB, following the decision by PGECON to develop one European Database for including economic and transversal data from all supra-regions. The Group agreed that the Mediterranean & Black Sea regional database could be hosted by GFCM and that the Steering Committee for the development of the RDB will include 1 person per MS, 2 economists for the transversal data, the Chairs of Medias and Medits and a GFCM representative. It was further agreed that the RDB steering group will be represented at the planned GFCM Workshop for the finalization of GFCM Task 1 and Task 2.			
Follow-up actions needed				
Responsible persons for follow-up actions	DGMARE, MS, LM, RCM MED&BS, GFCM			

Time frame (Deadline)	Before the new DCMAP	
*** Workshop on large pela	ngic	
RCM Med&BS 2012 Recommendation	recommendation by RCM Med&BS and RCM LDF on a joined workshop among ICCAT representatives, scientists involved in large pelagic sampling, as well as representatives from RCM LDF and RCM MED&BS for harmonising the biological sampling issues on large pelagic and specifying additional data or modifications that should be included in the future DCF,	MS participated in the workshop
	taking into account the ICCAT requirements for stock assessment.	
Follow-up actions needed		
Responsible persons for follow-up actions	DG MARE; Liaison meeting; STECF; RCM LDF; RCM MED&BS ICCAT; MS	
Time frame (Deadline)	Before the new DCMAP	

## 

Review feedback from data end users: Data presentation			
RCM Med&BS 2011	Following a review of the 2011-2013 NPs of	MS has already adopt the	
Recommendation	the Mediterranean MS concerning the	time period of 6 months	
	availability of the data to end users (see data	following the reference	
	presentation in each section of NPs), the	year of the collection of	
	group recommends MS to agree on a	data for biological and	
	harmonized time period required for data to	transversal variables in	
	be available for transmission to end-users.	2011-2013 NP	
	The group suggests, for all transversal and		
	biological data collected, a time period of 6		
	months following the reference year of the		
	collection of data; this time period should be		
	respected by the data calls and the end users		
Follow-up actions needed MS modify national programmes accordingly			
Responsible persons for	MS, JRC, SGMED, DG MARE, Liaison		
follow-up actions Meeting; RCMMED&BS			
Time frame (Deadline)			
Large pelagic issue: participation in the ICCAT working group meetings			
RCM Med&BS 2011 and		MS has participated during	
RCM LDF	the ICCAT working groups depends on the	the previous years to	
Recommendation	adequate participation of experts, the two	ICCAT meetings and will	
	groups strongly recommend the	continue to do this.	
	participation of experts to the ICCAT		
	scientific meetings. It is reminded that		
	ICCAT scientific meetings are eligible for		
participation under the DCF.			
Follow-up actions needed MS modify national programmes accordingly			
Responsible persons for MS, EU DG MARE,			
follow-up actions			
Time frame (Deadline)	Annual bases, ICCAT calendar		

#### III MODULE OF THE EVALUATION OF THE FISHING SECTOR

#### III A General description of the fishing sector

The Greek fishery sector has some distinctive features, which differentiate it from the other Mediterranean fishery sectors. These features include the exploitation of an extended coastline with many islands and the existence of numerous small vessels of a multi-gear character, which form the largest artisanal fleet segment among all EC countries. Fishing activities are mainly extended down to 500 m, which suggests that fishing grounds below that depth are under-exploited. The fishery sector is separated into 2 categories: (a) small scale (coastal fisheries) and (b) medium (trawlers, purseseiners and large pelagic longliners). The fleet comprises of about 17,500 vessels in total while there are around 40,000 active professional fishermen. Both number of vessels and fishermen are the highest among European Union member states. Greek fisheries are characterised by great spatio-temporal variation and scattering of fishing activity in the extensive Greek coastal zone (the Greek coastline length is higher than 17,000 km), resulting to difficulties in the monitoring of fishing activity and production. Due to the multi-species and multi-gear nature of the Greek fisheries, more than 70 species have been recorded in the commercially retained catches. Greek fishing activities cover three GSAs: (a) Aegean Sea (GSA 22), (b) Ionian Sea (GSA 20) and (c) Crete (GSA 23).

For a general description of the sector see Table III.A.1

#### III B Economic variables

#### III B 1 ACHIEVEMENTS: RESULTS AND DEVIATION FROM NP PROPOSAL

No data collection was taken in 2012, due to late authorization of the budget in December 2012

#### III B 2 DATA QUALITY: RESULTS AND DEVIATION FROM NP PROPOSAL

Not applicable

#### III B 3 FOLLOW-UP OF REGIONAL AND INTERNATIONAL RECOMMENDATIONS

Not applicable

#### III B 4 ACTIONS TO AVOID SHORTFALLS

Not applicable

#### III C. Metier-related variables

Sampling covered only the longline métier targeting swordfish (LLD\_LPF\_0\_0\_0 SWO).

#### III C 1 ACHIEVEMENTS: RESULTS AND DEVIATION FROM NP PROPOSAL

Tables III.C.3, III.C.4, III.C.5 and III.C.6 provide information on the data collected. Data collection was accomplished through sampling both on landings and at-sea, as foreseen in the submitted proposal. The planned sampling intensity, in terms of number of trips was not achieved due to financing problems.

#### III C 2 DATA QUALITY: RESULTS AND DEVIATION FROM NP PROPOSAL

The achieved precision estimate of length is higher than the required target value.

#### III C 3 FOLLOW-UP OF REGIONAL AND INTERNATIONAL RECOMMENDATIONS

In 2012, the sampling plan (i.e. number of individuals to sample) for drifting longlines was set following the Regional agreement (RCMMed&BS reports 2009, 2010 and 2011). However, due to delays in starting the DCF the spatiotemporal sampling coverage was incomplete.

RCMMed&BS 2011 Recommendations	Actions
Large pelagic issue: RCMMed&BS 2011 strongly recommends that the large pelagic species included in the Appendix VII of DCF Decision under the Mediterranean and Black Sea remain under the responsibility of the RCMMed&BS, for what concern the data collection (the minimum number of individual that each Member States must sample; the collection of stock related variables) and Regional coordination issues (the CV calculation as requested by EC Reg. 193/2010 must be calculated at stock level and for large pelagic this requires a Regional approach).	Greece supports the recommendation
Concerning the issue on large pelagic, RCMMed&BS recommends to continue the exercise carried out during PGMed 2011 reviewing yearly the sampling figures for métier related (length) and to estimate CV at regional level. MS should adjust their NP accordingly to these results. Moreover, RCMMed&BS recommend using the conversion table finalized during the meeting to transmit the data to the different end-users (i.e. ICCAT and/or European Commission).	Greece agrees with the recommendation but could not follow in 2012 due to incomplete sampling.
RCMMed&BS and RCM Long Distance Fishery 2011 Recommendations	Actions
Considering that the quality of the work of the ICCAT working groups depends on the adequate participation of experts, the two groups strongly recommend the participation of experts to the ICCAT	Greece agrees with the recommendation and strongly promotes the participation of experts in the ICCAT working groups

scientific meetings. It is reminded that ICCAT scientific meetings are eligible for participation under the DCF.	
The two groups propose a joined workshop among ICCAT representatives, scientists involved in large pelagic sampling, as well as representatives from RCM LDF and RCM MED&BS in order to harmonize the biological sampling issues on large pelagic and specify additional data or modifications that should be included in the future DCF, taking into account the ICCAT requirements for stock assessment.	Greece supports the recommendation
Liaison Meeting 2011 Recommendations	Actions
Concerning Metier related variables: Large pelagic sampling - Concerning the issue on large pelagic, RCM Med&BS recommends to continue the exercise carried out during PGMed 2011 reviewing yearly the sampling figures for métier related (length) and to estimate CV at regional level. MS should adjust their NP accordingly to these results. Moreover, RCM Med&BS recommend to use the conversion table finalized during the meeting to transmit the data to the different end-users (i.e. ICCAT and/or European Commission).	Greece supports the recommendation
Concerning Large pelagic issue: Workshop proposal concerning large pelagic sampling: The two groups (RCM LDF and RCM MED&BS) propose a joined workshop among ICCAT representatives, scientists involved in large pelagic sampling, as well as representatives from RCM LDF and RCM MED&BS in order to harmonize the biological sampling issues on large pelagic and specify additional data or modifications that should be included in the future DCF, taking into account the ICCAT requirements for stock assessment.	Greece supports the recommendation

#### III C 4 ACTIONS TO AVOID SHORTFALLS

The existing shortfalls (sampling intensity lower than the required levels) are related to the late financing of the project which resulted in poor coverage of the 2012 fishing activities. It is expected that such problems will be solved if the project is financed on time.

#### III D. Recreational fisheries

#### III D 1 ACHIEVEMENTS: RESULTS AND DEVIATION FROM NP PROPOSAL

#### Recreational fisheries of bluefin tuna

There is no recreational fisheries of bluefin tuna in Greece. According to the Ministerial Decision 170317/162669/20-4-2004) which lays down specific rules for the fisheries of large pelagic species (*Thunnus thynnus*, *Thunnus alalunga* and *Xiphias gladius*) in Greek waters, the fisheries for these species (i) can only be practiced by professional fishermen with a special licence, and (ii) is strictly forbidden for recreational fishermen.

Also, in 2003, a derogation was requested by Greece concerning blue fin tuna and the derogation was justified according to SGRN document: 05-01 Evaluation of NP for 2005\_Sec(2005)-255 (pages 55, 103-104)

#### Recreational fisheries of eels

According to pilot study conducted in 2012 for eel fishery (Annex 1), no recreational fishery for eels was recorded.

#### Recreational fisheries of sharks

Sharks and rays are not target but by-catch species in commercial fishery of Greece. In recreational fishery, according to recreational fishing associations, the capture of sharks and rays is rare and random. However, in the submission of the new NP (2015-20) Greece intends to include a pilot study in order to investigate the existence of recreational fishery of sharks.

#### III D 2 DATA QUALITY: RESULTS AND DEVIATION FROM NP PROPOSAL

#### Not applicable

#### III D 3 FOLLOW-UP OF REGIONAL AND INTERNATIONAL RECOMMENDATIONS

RCM Recommendations, May 2010	Actions
The RCMMed & BS recommends that all the Mediterranean countries that are not performing biological samplings on eel (Anguilla anguilla) in Mediterranean area should present their grounds for not doing it. RCMMed & BS reminds that eel is Group 1 species and is under Recovery Plan. Metier data (i.e. length frequencies distribution) shall be collected by MS. Stock related variables (sex, age, weight and maturity) should be also collected. In case eel Stock variables are not collected justification shall be provided.	Greece conducted pilot study for eel fishery in 2012 and according to the findings of the study will proceed to data collection in 2013
RCMMed & BS considers that sampling of recreational fisheries on eel in marine waters is not necessary, this activity not really being a real targeted practice.	According to pilot study conducted in 2012 for eel fishery (Annex 1), no recreational fishery for eels was recorded.

#### **III D 4 ACTIONS TO AVOID SHORTFALLS**

Not applicable

#### **III E Stock-related variables**

#### III E 1 ACHIEVEMENTS: RESULTS AND DEVIATION FROM NP PROPOSAL

Sampling covered only the swordfish fishery by longlines (LLD\_LPF\_0\_0\_0 SWO) in the GSAs 22 & 23. The sampling unit has been the fishing day (corresponding to the fishing trip). The survey has covered almost one-year period Data have been obtained from sampling on board commercial vessels.

Table III.E.3 provide information on the data collected. The planned sampling intensity, in terms of number of individuals measured has been achieved.

#### III E 2 DATA QUALITY: RESULTS AND DEVIATION FROM NP PROPOSAL

The collected age and maturity data have not been analyzed yet; hence precision estimates are not available.

#### III E 3 FOLLOW-UP OF REGIONAL AND INTERNATIONAL RECOMMENDATIONS

RCMMed&BS Recommendations	Actions
RCMMed&BS 2011 recommended each MS organize the stock related variables sampling for large pelagic along the three years period, accordingly to their own suitability. MS should adjust their NP accordingly to these results.	Greece, followed this decision, and will organize the stock related variables sampling for large pelagic along the three years period.

#### III E 4 ACTIONS TO AVOID SHORTFALLS

Not any

#### III E 5 MONITORING OF COMMERCIAL EEL

Greece conducted pilot study for eel fishery in 2012 (Annex 1) and according to the findings of the study MS will proceed to data collection on commercial eel fishery in 2013. However data for the evaluation of the stock variables (length, weight, sex and maturity) were also collected in 2012 in the frames of the pilot study (Annex 1).

#### III F Transversal variables

#### III F 1 CAPACITY

III F 1 1 ACHIEVEMENTS: RESULTS AND DEVIATION FROM NP PROPOSAL

No data collection was taken in 2012, due to late authorization of the budget in December 2012

III F 1 2 DATA QUALITY: RESULTS AND DEVIATION FROM NP PROPOSAL

Not applicable

#### III F 1 3 ACTIONS TO AVOID SHORTFALLS

Not applicable

#### III F 2 EFFORT

III F 2 1 ACHIEVEMENTS: RESULTS AND DEVIATION FROM NP PROPOSAL

No data collection was taken in 2012, due to late authorization of the budget in December 2012

III F 2 2 DATA QUALITY: RESULTS AND DEVIATION FROM NP PROPOSAL

Not applicable

III F 2 3 FOLLOW-UP OF REGIONAL AND INTERNATIONAL RECOMMENDATIONS

Not applicable

III F 2 4 ACTIONS TO AVOID SHORTFALLS

Not applicable

#### III F 3 LANDINGS

III F 3 1 ACHIEVEMENTS: RESULTS AND DEVIATION FROM NP PROPOSAL

No data collection was taken in 2012, due to late authorization of the budget in December 2012

III F 3 2 DATA QUALITY: RESULTS AND DEVIATION FROM NP PROPOSAL

Not applicable

III F 3 3 FOLLOW-UP OF REGIONAL AND INTERNATIONAL RECOMMENDATIONS

Not applicable

III F 3 4 ACTIONS TO AVOID SHORTFALLS

Not applicable

#### III G Research surveys at sea

III G 1 ACHIEVEMENTS: RESULTS AND DEVIATION FROM NP PROPOSAL

According to appendix IX of DCF (EU Dec. 93/2010), the Greek National Program for 20011-2013 included two surveys:

- MEDITs, MEDiterranean International bottom Trawl Survey
- MEDIAS, Pan-Mediterranean pelagic survey.

The MEDITS survey was not performed in 2012 due to the delayed start of the program (December)

#### **MEDIAS**

The MEDIAS acoustic research survey was carried out in December 2012. Collected data were used for abundance and biomass estimation of anchovy and sardine stocks by acoustics.

The realized survey covered 33% of the planned days at sea. The survey covered 5% of the planned survey in terms of area covered. Fish hauls and CTD stations covered 27% and 16% respectively of the target (Table III.G.1). Deviations were due to the delayed start of the program (December) and thus the limited time available for sampling.

The survey followed the MEDIAS protocol. Acoustic echoes were registered continuously along pre-defined transects in the study area in December 2012 (Fig. 1) with a Biosonics Split Beam 38 kHz DT-X. The partitioning of integrated deflection was done by comparing the echogram at corresponding times. Echograms were examined in order to identify school marks that characterize anchovy and sardine (MacLennan and Simmonds, 1992). Acoustic survey covered a total area of 1,719 km2 of echo-integration acquisition.

In order to estimate anchovy and sardine's biomass, the weight-length relationship is required as well as species length frequency distribution per area. Therefore, 37 pelagic trawls were held along transects in the positions of high fish concentrations (Fig. 2)

The density of targets (F) from the observed echo integrals were estimated according to the equation  $F=(K/<\sigma>)E$ , were K is the calibration factor,  $<\sigma>$  is the mean cross-section and E is the Echo integral after partitioning (MacLennan and Simmonds 1992). The  $\langle \sigma \rangle$  was calculated for the mean total fish length of each area according to the equations  $<\!\!\sigma\!\!>=\!4\pi\!\sum_f{}_i10^{TS/10}$  , where  $f_I$  is the corresponding length

frequency as deduced from the fishing samples.

The abundance Q was estimated separately for the eastern and the western part of the study area. The abundance Q in each elementary statistical sampling area was calculated from the average density within each sub-area according to the equation:

$$Q = A_k \sum_i F_i / N_k,$$

where F<sub>I</sub> is the I sample; A<sub>k</sub> is the area of each elementary statistical sampling area and  $N_k$  is transects in  $A_k$ . The variance V was estimated as  $V = \sum_{i=1}^{n} (AF_i - Q)^2 / [N_r(N_{r-1} - 1)]$ 

$$V = \sum_{i} (AF_{i}-Q)^{2}/[N_{r}(N_{r-1}-1)]$$

The data have been log transformed and the means and variances of F estimated according to the following equations:

 $F=\exp(m)G_N[0.5 \text{ S/(n-1)}; V=F^2-\exp(2m) G_N[\text{S(n-2)/(n-1)}^2];$ 

where m = average (lnF); S = variance (lnF) and n = independent observations of FThe total abundance Q<sub>t</sub> and its variance are obtained by summing the results for each region  $Q_t=Q_1+Q_2+...$ , and  $V_t=V_1+V_2+...$  Standard error of  $Q_t$  is the square root of V (MacLennan and Simmonds, 1992).

Anchovy and sardine distribution in the study area is presented in Figure 3 and 4.



**Figure 1.** Map of the area covered during the acoustic survey in December 2012. Lines are the transects used during the trips, while bullets are the CTD stations.

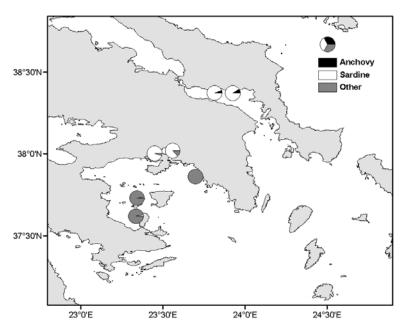


Figure 2. The experimental hauls during the survey in December 2012.

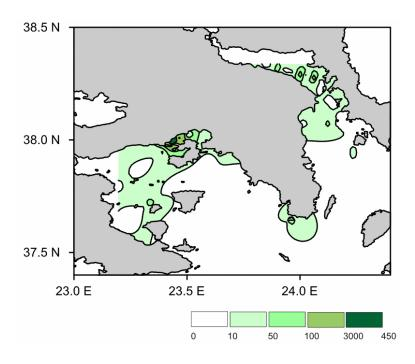


Figure 3. Anchovy distribution in the sampling area. (NASC)

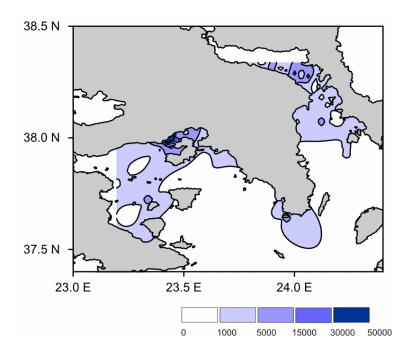


Figure 4. Sardine distribution in the sampling area. (NASC)

#### III G 2 DATA QUALITY: RESULTS AND DEVIATION FROM NP PROPOSAL

#### **MEDIAS**

Deviations in Data quality are related to the survey period; the survey took place in December instead of summer 2012, as originally planned, because of the delayed start of the programme.

#### III G 3 FOLLOW-UP OF REGIONAL AND INTERNATIONAL RECOMMENDATIONS

There were no relevant regional or international recommendations.

#### III G 4 ACTIONS TO AVOID SHORTFALLS

In order to avoid shortfalls, the project should start in the beginning of each year and should concern wider time periods, i.e., at least 2-3 years. The MS is trying hard to resolve the situation in this direction, as far as possible in the present conditions of economic crisis.

# IV MODULE OF THE EVALUATION OF THE ECONOMIC SITUATION OF THE AQUACULTURE AND PROCESSING INDUSTRY

#### IV A Collection of data concerning the aquaculture

IV A 1 ACHIEVEMENTS: RESULTS AND DEVIATION FROM NP PROPOSAL

No data collection was taken in 2012, due to late authorization of the budget in December 2012

IV A 2 DATA QUALITY: RESULTS AND DEVIATION FROM NP PROPOSAL

Not applicable

IV A 3 FOLLOW-UP OF REGIONAL AND INTERNATIONAL RECOMMENDATIONS

Not applicable

IV A 4 ACTIONS TO AVOID SHORTFALLS

Not applicable

#### IV B COLLECTION OF DATA CONCERNING THE PROCESSING INDUSTRY

The exploitation of fisheries products is an important part of our National economy and includes the activities of freezing, processing (filleting, salting, drying, smoking, marinating, cooking, canning) of fish, and the de-shelling of mussels. In Greece for the year 2011 152 active small to medium scale-sized enterprises (SMEs) were recorded (recording, December 2012). Herein, an assessment of economic (number of enterprises, activities, basic financial indices), social (socio-economic criteria), and financial status of this sector in our country for the fiscal year 2011 is attempted. By the term "basic financial indices" is meant: (1) value of total sales per processed products, (2) personnel costs, (3) energy related costs, (4) quantity and value of purchased processed raw material and other material necessary for the production, (5) production costs and value of the final product, (6) capital costs, (7) special costs, (8) capital value (total value of assets), (9) investments, and (10) debt. The socioeconomic criteria of the sector are attributed to: (1) total employment of human resources per sector, (2) number of enterprises, and (3) the problems of the enterprises. Furthermore, basic financial ratios of economic liquidity, productivity, structure and activity are estimated for the fiscal year 2011, with the purpose of estimating the basic financial indices of LTD or SA companies that are obliged to publicize their balance sheets and also have the largest sales of seafood products in the Greek and the International food market.

#### IV B 1 ACHIEVEMENTS: RESULTS AND DEVIATION FROM NP PROPOSAL

The research method for acquiring economic and social data for 2011 in the processed seafood sector, involved the edition and sending for completion of a properly structured questionnaire to the total of the SMEs of the sector, during the period September to December 2012. The results of the present research were gathered from processing and analyzing the data from 100 completed questionnaires (a total of 152 were sent out). The completed questionnaires produce a significantly high percentage

of sampling (>85%, based on purchases of raw materials) consequently the credibility of estimations, conclusions, and comparisons in time scales was ensured.

Furthermore, these data were cross-referenced to ensure their validity by visiting and interviewing 80 (out of 152) enterprises. Some basic points of the questionnaire such as the identity of the companies, their fundamental financial indices, and the impact on the socio-economic environment of the area were confirmed and completed with data from the following sources: (a) Prefectural Chambers of Commerce, Industry and Trade (e.g. brand name, location, VAT number, phone and fax numbers) (b) Prefectural Directorates of Fisheries and Veterinary Services, as well as the National Food Control Agency (EFET), and the Hellenic Ministry of Rural Development and Food (e.g. purchase of raw material, production per species, total sales in quantity and value, employment, functioning regulations) and (c) World Wide Web (e.g. location, phones, capacity, projected investments, sales, general economic data).

The methodology referring to the financial indices of the companies, (gross incomes, net profits, assets, and liabilities) and to the fundamental ratios (of liquidity, productivity, economic structure and activity) for year 2011, involved the elaborate analysis of the balance sheets of 52 SA and LTD companies (29 of the freezing and 23 of the processing sector). This number of companies provides a significantly high percentage of sampling (> 82%, based on purchases of raw material for the year 2011) guaranteeing credible estimations and conclusions for the sector of seafood processing. The above methodology, namely: (1) the completion of the questionnaire, (2) in situ visits and interviewing, (3) analysis of the balance sheets, as well as the results drown for the year 2011 after the data collection, resulted in no significant differences and deviations from the original plan of the NP proposal 2011-2013. Table IV.B.1. gives the details to the sample size as well as to the sampling strategy employed.

#### IV.B.2 DATA QUALITY: RESULTS AND DEVIATION FROM NP PROPOSAL

All requested indicators listed in Appendix XII of Commission Decision 2010/93/EC are collected in the Greek data collection program for the fish processing industry. For most variables the achieved sample rate and the response rate exceeded 90% (Table IV.B.2.).

As mentioned earlier in IV.B.1, the significant high percentage of received, fully completed questionnaires (100/152), the visits and interviews on-site (80/152) and the data received by National Authorities and Public Organizations, provided cross checked and credible information about Greek seafood processing companies.

More specifically, the data provided by Prefectural Directorates of Fisheries and Veterinary Services contained detailed information about annual raw material purchases; employment, and company's subsidies which overlapped the data gathered by the questionnaires and the onsite interviews. That proved extremely helpful considering the companies' reluctance on answering questions about their production costs and sales policies.

Moreover, onsite visits by experienced personnel confirmed information regarding energy costs by checking the existing heating and refrigeration equipment and comparing their certified average energy consumption to the received questionnaire data.

As for the companies' financial information, the data provided by the 52 SA and LTD companies (responsible for more than 82% of Greece's annual raw material

purchases), was crosschecked by their publicized annual balance sheets. The financial data of smaller companies was compared to the data provided by Prefectural Chambers of Commerce, Industry and Trade, the Prefectural Directorates of Fisheries and Veterinary Services and the Hellenic Ministry of Rural Development and Food.

#### IV.B.3 FOLLOW-UP OF REGIONAL AND INTERNATIONAL RECOMMENDATIONS

There are no relevant regional or international recommendations.

#### IV.B.4: ACTIONS TO AVOID SHORTFALLS

Although the research achieved a very high percentage of sampling from larger companies' data analysis (based on annual purchases of raw materials, over 85% from questionnaires and over 82% from publicized balance sheets analysis), it nevertheless proved the difficulty of acquiring adequate and reliable data input from small sized companies. Consequently and in order to achieve a maximized sampling, extra effort will be applied in collecting completed questionnaires from small fisheries processing companies along with onsite visiting and interviewing. Existed research data from similar small companies and information provided by Prefectural Directorates of Fisheries and Veterinary Services, will be used to verify the reliability of the new input data.

# V. MODULE OF EVALUATION OF THE EFFECTS OF THE FISHING SECTOR ON THE MARINE ECOSYSTEM

#### V. 1. ACHIEVEMENTS: RESULTS AND DEVIATION FROM NP PROPOSAL

Even though the MEDIAS survey was not complete, biological data was collected and could therefore contribute to the ecosystem indicators 1-3. However, the collected data are not representative of the area as only a small proportion of the area covered, therefore although are available, are not representative and compatible with previous ones and we do not suggest their use.

#### V. 2. ACTIONS TO AVOID SHORTFALLS

In order to avoid shortfalls, the project should start in the beginning of each year and should concern wider time periods, i.e., at least 2-3 years

#### VI. MODULE FOR MANAGEMENT AND USE OF THE DATA

#### VI. 1. ACHIEVEMENTS: RESULTS AND DEVIATION FROM NP PROPOSAL

The data are centralised in an integrated database and GIS Fisheries Information System called IMAS-Fish which supports the Data Collection program. IMAS-Fish was developed between 2003 and 2006. During the development of the IMAS-Fish databases, a particular attention was attached to design the system to fulfil the requirement of the Data Collection Regulation in force at that time. The system in place needs now to be updated to fit with the new DCF requirements. This includes the update of the database structure, the update/building of forms and the update of the query tool. In addition, supplementary tests will be done to ensure the system is working properly and is able to provide the expected results. The database contains more information than what is required for the DCF but the data extraction functions needs to be revised, possibly adapted to be able to extract easily certain information (like the JRC data call ) from the IMAS-Fish database. This specific extraction can

also probably be performed by writing specific sql queries directly in the oracle database.

#### VI. 2. ACTIONS TO AVOID SHORTFALLS

Not applicable

### VII FOLLOW-UP OF STECF RECOMMENDATIONS

Considering that DCF has not been applied in Greece since 2007 (with the exception of 2nd half of 2008) and therefore no AR were submitted by the country, there were no specific recommendations addressed to the country. Below the table with general comments of STECF is presented.

4.1. STECF EWG 11-19 on the DCF –Assessment of 2012 National Programme (NP) Amendments	
Recommendation	MS action
In order to facilitate enhancements in the NPs, STECF recommends that the Commission should:	
Include in the guidelines definitions of minor, major, or substantial changes (e.g. methodological issues, sampling design, changing in the surveys, derogations etc.) publish the list of all relevant recommendations from STECF, RCM, Liaison meetings in the data collection web site.	Not applicable to MS
request all MS to include a summary page giving a brief overview of the main revision made to the NP.	No revision was made to NP by the MS
STECF recommends that the Commission provide to the NP review group, the original text and the proposed NP revisions for ease of comparison. The final version of the approved NP is what should appear on the DCF website. This website is currently not up to date.	Not applicable to MS
4.2. STECF- EWG 11-20 on the Assessment of Mediterranean Stocks Part III	
Recommendation	MS action
Given that 95% of the demersal and small pelagic stocks in the Mediterranean assessed by STECF in 2011 (Reports of EWG 11-05, EWG 11-12 and EWG 11-20 meetings) were classified as being subject to overfishing, STECF recommends that, in order to avoid future losses in stock productivity and landings, fishing mortality should be reduced to reach the proposed FMSY reference points.	Not applicable to MS
4.3. STECF- EWG 12-01 on the Review of proposed DCF 2014-2020 part 1	
Recommendation	MS action
In relation to the revision of the new DCF, STECF would like to reiterates its previous recommendation from PLEN 11-01. "STECF recommends that overlap in the Control Regulation (CR) and the DCF should be avoided. Data collected under the CR should not be included in the DCF unless it is to be expected that the quality of the data collected under the CR does not fulfill the quality requirements of the DCF.	
STECF further recommends including in the new DCF commitments for Member States to set up at national or regional level, a system to encourage cooperation between control authorities and the National Programmes of the DCF. The cooperation system should address all issues of relevance for the collection and processing of data to be collected under the CR and the DCF.	
Before this is achieved, STECF concludes that scientific analysis in MS could be improved if MS scientists had access to online data from VMS and logbooks, as well as to data collected under the Control Regulation etc.	Not applicable to MS
The CR includes commitments for Member States to develop and implement sampling plans for vessels not subject to logbook requirements and landing declarations. STECF recommends that when Member States develop the sampling plans, due notice is taken to the data requirements under the DCF. This could be done by actively	

involving at national level, the DCF experts in the development of the sampling plans."	
STECF recommends that the roles of the institutions involved in the collection and analysis of transversal data should be discussed and clearly defined in a dialogue between all relevant parties, i.e. research institutes, control & enforcement agencies and fishing industry representatives. Furthermore, efforts should be made to ensure that the data needs of end-users are being considered in the new DCF.	
4.4. STECF-EWG 11-15 and EWG 12-02 on multi-annual Management plans	
Recommendation	MS action
STECF notes that the work carried out so far does not give a full range of risks and options and that currently only sparse data is available and models are limited.  Nevertheless, STECF recommends that the current single species FMSY values are sufficiently robust for use as F targets in a management plan for the main fisheries in the Baltic and that if managers wish to continue with exploitation at or below these	Not applicable to MS
values, this would be consistent with achieving high yield and low risk to stock productivity.	
If managers wish to understand the likely consequences of fishing at Fs higher than the single species FMSY values, there needs to be a dialogue involving managers, scientists and stakeholders to focus the work in the correct area. A sensitivity analysis is needed to understand the robustness of the higher Fs to the assumptions implied in the models. Furthermore, there are trade-offs between stock size, yield, and risks of stock decline to biological limit points among sprat, herring and cod stocks, which have only been examined superficially which could be explored further. In addition other approaches, for example incorporating biomass considerations into the HCR, could be explored.	Not applicable to MS
4.5. STECF- EWG 12-03 on the AER EU Fleet part 1	
Recommendation	MS action
The following recommendations are primarily directed to the EWG 12-05.	
In response to the request for guidance from the EWG 12-03, STECF recommends that the economic performance indicators are based on the macroeconomic approach at the society level, instead of having the current mixture of macro- and microeconomic indicators, which could potentially lead to confusion.	Not applicable to MS
Following this, STECF thus recommends that the indicators of Gross Value Added and economic profit are calculated without including the cost/income from TCF transfers, and that instead of including the Operating Cash Flow calculations, these should be substituted with an indicator for Gross Profit being calculated as:  Income from landings + other income - [crew costs + opportunity cost of unpaid labour + energy costs + repair costs + other variable costs + non variable costs]  STECF recommends that two cases are analysed based on different levels of the theoretical maximum number of days at sea in order to illustrate how this influence the results.  STECF recommends that the maximum number of days at sea is set as:  1) the vessel using most days 2) the average of the top 10% most active vessels	Not applicable to MS
For the selected fleets, STECF recommends that an explanation is given on whether any management limitations could potentially influence the maximum level. STECF recommends that any analysis of overcapacity includes a clear description of how the results should and should not be interpreted, also clearly stating the methodology with all the various caveats and limitations.	Not applicable to MS
STECF recommends that priority is given to completing the standard chapters	Not applicable to MS
5.6. Request for an STECF opinion on the implementation of Article 13.2 of the Re	
Recommendation	MS action
STECF recommends that DG Mare calls the 2011 data on aggregated (summed) national cod catch (landings and discards separately estimated in weight in units of tonnes, preferably also by age groups in numbers in units of thousands of individuals) and fishing effort (kW*days at sea) for	Not applicable to MS

• each of the effort regulated fisheries defined in Annex I of the Council Reg. • 1342/2008 and granted additional effort allowances (BT1, BT2, GN, GT, LL, TR1, TR2, TR3) in each of the cod plan areas 2a (Kattegat), 2b (Skagerrak, North Sea, Eastern Channel), 2c (Irish Sea), 2d (West of Scotland) specifically coded as o CPart13.2.a for highly selective gears used. o CPart13.2.b for cod-avoiding fishing trips. o CPart13.2.c for cod avoidance or discard reduction plan. CPart13.2.d for fishing activity to the west of the west of Scotland line. 5.8. Assessment of various requests submitted by Member States relating to current EU Technical Measures Regulations MS action Recommendation 1. Request from the Irish Authorities on the use of the entangling nets STECF recommend that if the derogation is authorized in order to prevent the expansion of the fishery it must be subject to the following restrictions: • the fishery is constrained to waters within 3 nautical miles of the coast; • the fishery is limited to vessels less than 10 m; • vessels are restricted to a maximum of 1000m of gillnet and with a maximum soak time of 24 hours; Not applicable to MS • the fishery is restricted to the months of June to September and for a maximum of 10 days per month; • and the target species, Scyliorhinus Canicula, is not sold for human consumption. Furthermore, due to the absence of analytical assessment for Scyliorhinus Canicula STECF recommend that the derogation should be reviewed periodically. In order to ensure such a review the Irish Authorities must ensure that monitoring is carried out using dedicated logbooks and that vessels are obliged to carry observers when requested. 5.8. Assessment of various requests submitted by Member States relating to current EU Technical Measures Regulations 4. Request from the Irish Authorities to fish with sorting grids STECF recommend permitting the use of the Swedish grid in the Nephrops trawl fishery in the Irish Sea Cod Recovery closed area. 6. Request from the Dutch Authorities on the use of the Pulse Trawl in ICES Area IVc STECF recommend that the control and enforcement issues are resolved before the proportion of the beam trawl fleet using pulse trawls is increased. Not applicable to MS STECF recommend that any extension of the fishing area should be considered only after an impact assessment on the effects of the pulse trawl on the ecosystem, in particular when species not subject to a prior impact study, such as Nephrops, could be encountered by the STECF recommend that any application of pulse technology in other gear types should be considered only after an impact assessment on the effects of the new pulse gear on the ecosystem, in particular when species not subject to a prior impact study. 5.11. Survival of discarded fish The following recommendations are based solely on the available evidence on survival rates of discarded fish in the present review. STECF recommends that total landing obligations should apply to teleost fish that are under TAC regulation as part of a full catch quota system. In contrast, the current scientific knowledge, which suggests the potential for high survival rates for certain species discarded, does not support total landing obligations for some stocks of crustaceans and elasmobranchs subject to catch limits, or for all endangered or protected species or for some non-TAC-Not applicable to MS regulated teleost species with high survival. STECF considers that a discard ban for crustaceans and elasmobranchs should not be introduced unless more reliable stock-specific estimates of survival rates are available. STECF notes that survival of teleost fish caught and discarded by some fishing methods can be high e.g. release of undersized sea bass from hook and line fisheries. STECF suggests that consideration be given to exempting certain fishing methods and species from any

STECF also considers that landing obligations for teleost fish should be an integral part of a

future general obligation to land TAC-regulated species.

catch quota management system (where TACs refer to the whole catches, and not only	to	
landings).	dad	
In the case of species that are not subject to TACs and which would normally be discar STECF advises that consequences of any landing	ueu,	
5.12. Overview of selectivity of gears used in EU fisheries		
STECF recommends that a more detailed analysis of discard data gathered under the Date of	ata	
Collection Framework should be undertaken to provide a quantitative rather than a		Not applicable to MS
qualitative assessment and this analysis be used to identify the level of discards for the		
aggregated fleets		
STECF report PLEN 12-02		
Recommendation	MS a	action
4.1. Role of STECF in the advisory process		
Conclusions or recommendations from EWG reports, ad hoc contracts or other	N	lot applicable to MS
documents are, therefore, not opinion of the STECF before review and adoption by		
the committee.		
7.1 CERCE ENIC 11.12 D. 1. 4.64 E. 4. 4. 1.4 E. 1.4		_
5.1. STECF-EWG-11-13: Development of the Ecosystem Approach to Fisheries		
Management (EAFM) in European seas Based on the Report of its EWG 11-13, the STECF recommends the following:		
1) Further consideration be given to how the exploratory data analysis conducted by		
the EWG 11-13 should inform the development for a management framework for		
an EAFM and the data and assessment requirements to support such a framework.		
2) A revised DCF should include a requirement to collect data to estimate the values		
of state and pressure indicators to contribute to the requirements of an EAFM and		
the MSFD.		
3)STECF reiterates its previous recommendation from PLEN 11-03, that a study be		
undertaken to focus on the disaggregation of economic data below the fleet level to		
subareas and/or métiers, which, for instance, is relevant in relation to future needs	N	lot applicable to MS
for impact assessments and evaluation of management plans, and also when		
addressing ecosystem based management.  4) An expert working group to further develop the present fleet-based methodological		
approach, specifically to incorporate a review and analyses of possible targets,		
should be established under the auspices of STECF. Such an expert group should		
concentrate on one or two well-studied and understood ecosystems. The feasibility		
and usefulness of using ecosystem and/or bio-economic models in an advice		
oriented EAFM perspective, in relation with the fleet-based approach mentioned		
above also needs to be addressed. Consideration needs to be given as to whether		
this could be undertaken by the proposed group or whether a separate meeting		
would be necessary.  5.2. STECF-EWG 12-04: International Dimension		
STECF recommends that FPAs be based on management plans, which should include		
management objectives, harvest control rules, TAC or effort allocation keys and		
should be supported by data collection programs, scientific advice and monitoring.	N	lot applicable to MS
For practical purposes STECF recommends that in the context of FPAs, the estimated		11
surplus should be used to allocate the EU fleet's share of a TAC or effort arising from		
a management plan.		
5.3. STECF-EWG-12-05: Economics – AER fleet part II		
In relation to the future production of the AER, STECF recommends the following:		
1) The preparation of the AER is undertaken by having two separate EWG meetings,		
one for data quality checks and the writing of national reports and a second for regional analysis and the chapters of special interest,		
2) The development and application of a data validation tool by JRC is undertaken in		
order to enable more initial data checks in order to verify the quality of the	N	lot applicable to MS
submitted data,		
3) The regional overview is enhanced with more qualitative cross country comparison		
of economic performance of fleets,		
4) The structure of the chapter on prices is revised in order to give a clear and concise		
overview of the price developments.		
5.4. STECF-EWG-12-06: Fishing effort – part 1	N	lot applicable to MS

7.9. Request for an STECF advice on tuna fisheries where sharks are associated	Not applicable to MS
6.2. Request for a STECF opinion on the Assessment of the statistical method used by NAFO to rectify the reported catch data and provide estimates of discards for 3M cod and Greenland halibut in SA2 and Division 3K-O  In order to expedite the work of the Scientific Council, STECF recommends that the Commission urges all Contracting Parties to NAFO to take measures to ensure that catches reported to NAFO are accurate.  STECF considers that in the interests of transparency and to provide the best scientific assessments and advice, it is appropriate that STACFIS continues to conduct a general review of catches and to document both the catches reported in Statlant 21 reports together with the STACFIS estimates that are used for the assessment. Furthermore, STECF considers that the methodology to compute best catch estimates is documented in future NAFO STACFIS assessment documents and that catch estimates, including discards, from national sampling programs are clearly documented in National Research Reports	Not applicable to MS
be done by different length classes.  3) p. 27, section 2.1.2 Application and interpretation, the second paragraph, first sentence should read:  Inactive vessels are an unused capacity and as such they reduce the overall capacity utilisation rate of the total fleet. Inactive vessels cannot be allocated to a segment however as segment allocation requires gear type and species landed. To include some assessment of inactive vessels, a table showing the number and proportion of inactive vessels in the total fleet should be provided. Vessels could be categorised by DCF segment length classes.	
<ol> <li>p. 26, section 2.1.1 Description and data sourcing, the fifth paragraph should read:         The achieved maximum number of days at sea within a fleet segment, observed or estimated for each reference year as described above, could in reality have been limited by effort restrictions. Furthermore, there could be economic (e.g., the fuel crisis), environmental (e.g., weather) and social (e.g., not fishing on weekends) reasons that affect the maximum observed number of days at sea per vessel for certain years, so that this number may not reflect the true technical capacity of the fleet. Therefore, MS should also calculate the ratio based on the theoretical maximum number of days at sea.     </li> <li>p. 27, section 2.1.1 Description and data sourcing, the last paragraph should read:         A table showing the proportion of inactive vessels of the total fleet should be provided with respect to number of vessels, GT and kW. This could, for example, by deferent length elegans.     </li> </ol>	Not applicable to MS
6.1. Request for a STECF opinion on the evaluation of the contributions submitted by Member States on the draft revised guidelines for an improved analysis of the balance between fishing capacity and fishing opportunities STECF recommends that the Commission disseminate the guidelines proposed by the WG taking into account the minor changes proposed below:	
STECF would like to reiterate its recommendation from STECF PLEN-11-03 that data collected under different EU programs and DCF have to be compatible if bioeconomic modeling should be further developed and improved. In particular, there is an urgent need to harmonize gear and area descriptors between economic and biological data calls, as well as to improve the consistency of transversal data such as effort and landings by fleet and métier across these data calls. At present, economic data are only available for aggregated groups of vessels assigned to a single majority activity (to preserve confidentiality) without detailed information on their actual fishing activities, while biological data are collected at the scale of fishing activities =(or métiers) without insights of how individuals select different combinations of activities, making the two data sets largely irreconcilable as they are currently requested under Data Calls. In practice, it might be possible to link the two through allocation to fleets and métiers of logbooks data crossed with fleet register. STECF emphasizes that the DCF needs to explicitly improve this link.	

SPECE observe that the Scientific Committee (SC) of IOTC has made several recommendations to the IOTC concerning shark conservation. The recommendations have centered on the need to improve the collection and reporting of data on shark catches in association with IOTC fisheries: in particular the need to improve that collection and reporting of data on shark catches in association with IOTC fisheries: in particular the need to improve data collection of message distributions of catches. STECF note that to facilitate the collection of more accurate species specific fishery data that can be used to develop assessments, the SC have advised that shark fins he matched to the carcass; that is, that sharks he landed with their fins attached naturally or using tamper-proof mechanisms. However, the STECF also noted that SC pointed out the difficulty of practical implementation and safety issues for some flects and, thus, SC recommended all CPCs to obtain and maintain the best possible data for IOTC fisheries impacting upon sharks, including improved species identification.  STECF recommends that the conclusion above relating to short-fin make shark in the Cape Verde FPA (and in FPA arcas in the ICCAT area more widely) should be reviewed together with casting results from FPA risk and subjects that this could be undertaken during the FWG 12-17 which is scheduled to meet from 8-12 October 2012.  Given (i) the absence of an assessment for short-fin make shark in the IOTC area, (ii) the high vulnerability to the longline fleet indicated by the PSA and (iii) evidence that short-fin make oshark should not increase above recent levels [2007-2010 average] in any FPA areas within the IOTC area and into reliables tock assessment results are available  STECF recommends that more comprehensive species-specific catch and biological data for sharks are needed to support it is that the annual catch of the short-fin make oshark should not increase above recent levels [2007-2010 average] in any FPA areas within the IOTC area and increas		
have centered on the need to improve the collection and reporting of data on shark catches in association with 10TG fisherics; in particular the need to improve data collection at the species level for stock assessment purposes, including species, sex ratios, numbers and size distributions of catches. STECP note that to facilitate the collection of more accurate species specific fishery data that can be used to develop assessments, the SC have advised that shark fins be matched to the carcass; that is, that sharks be landed with their fins attached naturally or using tamper-proof mechanisms. However, the STECP also noted that SC pointed out the difficulty of practical implementation and safety issues for some fleets and, thus, SC recommended all CPCs to obtain and maintain the best possible data for IOTC fisherics impacting upon sharks, including improved species identification.  STECF recommends that the conclusion above relating to short-fin mako shark in the Cape verde FPA (and in FPA areas in the ICCAT area more widely) should be revisited when the SCRS meeting on September 2012 review the results of the 2012 ICCAT short-fin mako sharks included from the SCRS meeting on September 2012 review the results of the 2012 ICCAT short-fin mako sharks may be a target species. STECF recommends that to doop to provide the high vulnerability to the longline fleet indicated by the PSA and (iii) evidence that short-fin mako shark may be a target species. STECF recommends that to adopt a precautionary approach a minimum requirement is that the annual catch of the short-fin mako shark should not increase above recent levels [2007-2010 average] in any PFA areas. Within the IOTC area until more reliable stock assessment results are available  STECF recommends that more comprehensive species-specific catch and biological data for sharks are needed to support the assessment of population status, to model the effects of fishing and to model the effects of reliable stock assessment results are available in the Madagascar PA area	STECF observe that the Scientific Committee (SC) of IOTC has made several	
catches in association with IOTC fisheries: in particular the need to improve data collection at the species level for stock assessment purposes, including species, sex ratios, numbers and size distributions of catches. STECF note that to facilitate the collection of more accurate species specific fishery data that can be used to develop assessments, the SC have advised that shark fins be matched to the carcass; that is, that sharks he landed with their fins attached naturally or using tamper-proof mechanisms. However, the STECF also noted that SC pointed out the difficulty of practical implementation and safety issues for some fleets and, thus, SC recommended all CPCs to obtain and maintain the best possible data for IOTC fisheries impacting upon sharks, including improved species identification.  STECF recommends that the conclusion above relating to short-fin make shark in the Cape Verde FPA (and in FPA areas in the ICCAT area more widely) should be revisited when the SCRS meeting on September 2012 review the results of the 2012 ICCAT short-fin make assessment. The resolts of the assessment should be reviewed together with existing results from PSA risk analysis, STECF suggests that this could be undertaken during the EWG 12-17 which is scheduled to meet from 8-12 October 2012.  Given (i) the absence of an assessment for short-fin make shark in the IOTC area, (ii) the high vulnerability to the longline flect indicated by the PSA and (iii) evidence that short-fin make obstark may be a target species, STECF recommends that to adopt a precautionary approach a minimum requirement is that the annual catch of the short-fin make obstark should not increase above recent levels [2007-2010 average] in any FPA areas within the IOTC area until more reliable stock assessment results are available.  STECF recommends that more comprehensive species-specific catch and biological data for sharks are needed to support the assessment of population status, to model the effects of fishing and to model the effects of alternate ma		
collection at the species level for stock assessment purposes, including species, sex ratios, numbers and size distributions of catches, STECP note that to facilitate the collection of more accurate species specific lishery data that can be used to develop assessments, the SC have advised that shark fins be matched to the carcass; that is, shark sharks be landed with their fins attached naturally or using tamper-proof mechanisms. However, the STECF also noted that SC pointed out the difficulty of practical implementation and safety issues for some fleets and, thus, SC recommended all CPCs to obtain and maintain the best possible data for IOTC fisheries impacting upon sharks, including improved species identification.  STECF recommends that the conclusion above relating to short-fin make shark in the Cape Verde FPA (and in FPA acras in the ICCAT area more widely) should be reviewed together with existing results from PSA risk analysis, STECF suggests that this could be undertaken during the EWG 12-17 which is scheduled to meet from 8-12 October 2012.  Given (i) the absence of an assessment for short-fin make shark in the IOTC area, (ii) the high vulnerability to the longline fleet indicated by the PSA and (iii) evidence that shortfin make shark may be a target species, STECF recommends that to adopt a precautionary approach a minimum requirement is that the annual catch of the shortfin make shark should not increase above recent levels [2007-2010 average] in any FPA areas within the IOTC area until more reliable stock assessment results are available  STECF recommends that more comprehensive species-specific catch and biological data for sharks are needed to support the assessment of population status, to model the effects of fishing and to model the effects of alternate management options, especially in the Madagascar FPA area. For the Madagascar area, STECF recommends that the combissacra area, STECF recommends that the set of the species composition of catches from pelagic fleets in the Baltic pelagic fisheri		
ratios, numbers and size distributions of catches. STECF note that to facilitate the collection of more accurate species specific fishery data that can be used to develop assessments, the SC have advised that shark fins be matched to the carcass; that is, that sharks be landed with their fins attached naturally or using tamper-proof mechanisms. However, the STECF also noted that SC pointed out the difficulty of practical implementation and safety issues for some flects and, thus, SC recommended all CPCs to obtain and maintain the best possible data for IOTC fisheries impacting upon sharks, including improved species identification.  STECF recommends that the conclusion above relating to short-fin mako shark in the Cape Verde FPA (and in FPA arcas in the ICCAT arca more widely) should be revisited when the SCRS meeting on September 2012 review the results of the 2012 ICCAT short-fin mako assessment. The results of the assessment should be reviewed together with existing results from PSA risk analysis. STECF suggests that this could be undertaken during the EWG 12-17 which is scheduled to meet from 8-12 October 2012.  Given (i) the absence of an assessment for short-fin mako shark in the IOTC area, (ii) the high vulnerability to the longline fleet indicated by the PSA and (iii) evidence that short-fin mako shark may be a target species. STECF recommends that to adopt a precautionary approach a minimum requirement is that the annual catch of the short-fin mako shark should not increase above recent levels [2007-2010 average] in any FPA areas within the IOTC area until more reliable stock assessment results are available  STECF recommends that more comprehensive species-specific catch and biological data for sharks are needed to support the assessment of population status, to model the effects of fishing and to model the effects of alternate management options, especially in the Madagascar FPA area. For the Madagascar area, STECF recommends that at the expectation of the STECF assessment of population status, to mo		
collection of more accurate species specific fishery data that can be used to develop assessments, the SC have advised that shark fins he matched to the carraes; that is, that sharks be landed with their fins attached naturally or using tamper-proof mechanisms. However, the STECF also noted that SC pointed out the difficulty of practical implementation and safety issues for some fleets and, thus, SC recommended all CPCs to obtain and maintain the best possible data for IOTC fisheries impacting upon sharks, including improved species identification.  STECF recommends that the conclusion above relating to short-fin make shark in the Cape Verde PA (and in PPA) areas in the ICCAT area more widely should be revisited when the SCRS meeting on September 2012 review the results of the 2012 ICCAT short-fin make assessment. The results of the assessment should be reviewed together with existing results from PSA risk analysis. STECF suggests that this could be undertaken during the EWG 12-17 which is scheduled to meet from 8-12 October 2012.  Given (i) the absence of an assessment for short-fin make shark in the IOTC area, (ii) the high  vulnerability to the longline fleet indicated by the PSA and (iii) evidence that short-fin make shark may be a target species, STECF recommends that to adopt a precautionary approach a minimum requirement is that the annual catch of the short-fin make shark should not increase above recent levels [2007-2010 average] in any FPA areas within the IOTC area until more reliable stock assessment results are available  STECF recommends that more comprehensive species-specific catch and biological data for sharks are needed to support the assessment of population status, to model the effects of fishing and to model the effects of alternate management options, especially in the Madagascar FPA area. For the Madagascar area, STECF recommends that the commission request ICES to publish the species of the support of the same state of the respective carcasss).  7.12. Request for an STECF assessment of		
that sharks be landed with their fins attached naturally or using tamper-proof mechanisms. However, the STECF also noted that SC pointed out the difficulty of practical implementation and safety issues for some fleets and, thus, SC recommended all CPCs to obtain and maintain the best possible data for IOTC fisheries impacting upon sharks, including improved species identification.  STECF recommends that the conclusion above relating to short-fin make shark in the Cape Verde FPA (and in FPA areas in the ICCAT area more widely) should be reviewed together with existing results from PSA risk analysis, STECF suggests that this could be undertaken during the EWG 12-17 which is scheduled to meet from 8-12 October 2012.  Given (i) the absence of an assessment for short-fin make shark in the IOTC area, (ii) the high vulnerability to the longline fleet indicated by the PSA and (iii) evidence that short-fin make shark may be a target species, STECF recommends that to adopt a precautionary approach a minimum requirement is that the annual catch of the short-fin make shark should not increase above recent levels [2007-2010 average] in any FPA areas within the IOTC area until more reliable stock assessment results are available.  STECF recommends that more comprehensive species-specific catch and biological data for sharks are needed to support the assessment of population status, to model the effects of sinking and to model the effects of alternate management options, especially in the Madagascar FPA area. For the Madagascar area, STECF recommends that the recommendations on data collection relating to sharks that are provided by the IOTC WPEB are followed.  To facilitate data collection and accurate documentation and reporting of catches, STECF recommends that they sharks caught in FPA fisheries should be retained and landed whole (with fins wholly or partly attached to their respective carcass).  **T.2. Request for an STECF assessment of bycatches in the industrial fishery in the Balitic Sea STECF recommends that the Com		
mechanisms. However, the STECF also noted that SC pointed out the difficulty of practical implementation and safety issues for some fleets and, thus, SC recommended all CPCs to obtain and maintain the best possible data for IOTC fisheries impacting upon sharks, including improved species identification.  STECF recommends that the conclusion above relating to short-fin make shark in the Cape Verde FPA (and in FPA areas in the ICCAT area more widely) should be revisited when the SCRS meeting on September 2012 review the results of the 2012 ICCAT short-fin make assessment. The results of the assessment should be reviewed together with existing results from PSA risk analysis, STECF suggests that this could be undertaken during the EWG 12-17 which is scheduled to meet from 8-12 October 2012.  Given (i) the absence of an assessment for short-fin make shark in the IOTC area, (ii) the high vulnerability to the longline fleet indicated by the PSA and (iii) evidence that short-fin make shark may be a target species, STECF recommends that the annual catch of the short-fin make shark should not increase above recent levels [2007-2010 average] in any FPA areas within the IOTC area until more reliable stock assessment results are available  STECF recommends that more comprehensive species-specific catch and biological data for sharks are needed to support the assessment of population status, to model the effects of fishing and to model the effects of alternate management options, especially in the Madagascar FPA area. For the Madagascar area, STECF recommends that the recommendations on data collection relating to sharks that are provided by the IOTC WPEB are followed.  7.12. Request for an STECF assessment of bycatches in the industrial fishery in the Baltic Sea  7.12. Request for an STECF assessment of bycatches in the industrial fishery in the Baltic Sea  7.12. Request for an STECF assessment of bycatches in the industrial fishery in the Baltic Sea  7.12. Request for an STECF assessment of the Report of the Report of the	assessments, the SC have advised that shark fins be matched to the carcass; that is,	
practical implementation and safety issues for some fleets and, thus, SC recommended all CPCs to obtain and maintain the best possible data for IOTC fisheries impacting upon sharks, including improved species identification.  STECF recommends that the conclusion above relating to short-fin mako shark in the Cape Verde FPA (and in FPA areas in the ICCAT area more widely) should be revisited when the SCRS meeting on September 2012 review the results of the 2012 ICCAT short-fin mako assessment. The results of the assessment should be reviewed together with existing results from PSA risk analysis. STECF suggests that this could be undertaken during the EWG 12-17 which is scheduled to meet from 8-12 October 2012.  Given (i) the absence of an assessment for short-fin mako shark in the IOTC area, (ii) the high vulnerability to the longline fleet indicated by the PSA and (iii) evidence that short-fin mako shark may be a target species, STECF recommends that to adopt a precautionary approach a minimum requirement is that the annual catch of the short-fin mako shark should not increase above recent levels [2007-2010 average] in any FPA areas within the IOTC area until more reliable stock assessment results are available  STECF recommends that more comprehensive species-specific catch and biological data for sharks are needed to support the assessment of population status, to model the effects of fishing and to model the effects of alternate management options, especially in the Madagascar FPA area. For the Madagascar area, STECF recommends that the recommendations on data collection and accurate documentation and reporting of catches, or a support of the strength of the stren		
incommended all CPCs to obtain and maintain the best possible data for IOTC fisheries impacting upon sharks, including improved species identification.  STECF recommends that the conclusion above relating to short-fin mako shark in the Cape Verde FPA (and in FPA areas in the ICCAT area more widely) should be revisited when the SCRS meeting on September 2012 review the results of the 2012 ICCAT short-fin mako assessment. The results of the assessment should be reviewed together with existing results from PSA risk analysis. STECF suggests that this could be undertaken during the EWG 12-17 which is scheduled to meet from 8-12 October 2012.  Given (i) the absence of an assessment for short-fin mako shark in the IOTC area, (ii) the high vulnerability to the longline fleet indicated by the PSA and (iii) evidence that short-fin mako shark should not increase above recent levels [2007-2010 average] in any FPA areas within the IOTC area until more reliable stock assessment results are available  STECF recommends that more comprehensive species-specific catch and biological data for sharks are needed to support the assessment of population status, to model the effects of fishing and to model the effects of alternate management options, especially in the Madagacar FPA area. For the Madagascar area, STECF recommends that the recommendations on data collection relating to sharks that are provided by the IOTC WPEB are followed.  To facilitate data collection and accurate documentation and reporting of catches, STECF recommends that any sharks caught in FPA fisheries should be retained and landed whole (with fins wholly or partly attached to their respective carcass).  7.12. Request for an STECF assessment of bycatches in the industrial fishery in the Baltic Sea STECF notes that monitoring of the bycatch from Baltic pelagic fisheries is currently undertaken by most EU Member States and that these data are reported to ICES. Hence STECF recommends that the Commission request ICES to publish the species composition of catches fr		
fisheries impacting upon sharks, including improved species identification.  STECF recommends that the conclusion above relating to short-fin make shark in the Cape Verde FPA (and in FPA areas in the ICCAT area more widely) should be revisited when the SCRS meeting on September 2012 review the results of the 2012 ICCAT short-fin make assessment. The results of the assessment should be revisited when the SCRS meeting on September 2012 review the results of the 2012 ICCAT short-fin make assessment. The results of the assessment should be reviewed together with existing results from PSA risk analysis. STECF suggests that this could be undertaken during the EWG 12-17 which is scheduled to meet from 8-12 October 2012.  Given (i) the absence of an assessment for short-fin make shark in the IOTC area, (ii) the high vulnerability to the longline fleet indicated by the PSA and (iii) evidence that short-fin make shark may be a target species, STECF recommends that to adopt a precautionary approach a minimum requirement is that the annual catch of the short-fin make shark should not increase above recent levels [2007-2010 average] in any FPA areas within the IOTC area until more reliable stock assessment results are available.  STECF recommends that more comprehensive species-specific catch and biological data for sharks are needed to support the assessment of population status, to model the effects of alternate management options, especially in the Madagascar FPA area. For the Madagascar area, STECF recommends that the recommendations on data collection relating to sharks that are provided by the IOTC WPEB are followed.  To facilitate data collection and accurate documentation and reporting of catches, STECF recommends that any sharks caught in FPA fisheries should be retained and landed whole (with fins wholly or partly attached to their respective carcass).  7.12. Request for an STECF assessment of bycatches in the industrial fishery in the Baltic Sea STECF notes that monitoring of the bycatch from Baltic pelagic fishe		
STECF recommends that the conclusion above relating to short-fin mako shark in the Cape Verde FPA (and in FPA areas in the ICCAT area more widely) should be revisited when the SCRS meeting on September 2012 review the results of the 2012 ICCAT short-fin mako assessment. The results of the assessment should be reviewed together with existing results from PSA risk analysis. STECF suggests that this could be undertaken during the EWG 12-17 which is scheduled to meet from 8-12 October 2012.  Given (i) the absence of an assessment for short-fin mako shark in the IOTC area, (ii) the high vulnerability to the longline fleet indicated by the PSA and (iii) evidence that short-fin mako shark may be a target species, STECF recommends that to adopt a precautionary approach a minimum requirement is that the annual catch of the short-fin mako shark may be a target species, STECF recommends that to adopt a precautionary approach a minimum requirement is that the annual catch of the short-fin mako shark should not increase above recent levels [2007-2010 average] in any FPA areas within the IOTC area until more reliable stock assessment results are available  STECF recommends that more comprehensive species-specific catch and biological data for sharks are needed to support the assessment of population status, to model the effects of fishing and to model the effects of alternate management options, especially in the Madagascar FPA area. For the Madagascar area, STECF recommends that the recommendations on data collection relating to sharks that are provided by the IOTC WPEB are followed.  To facilitate data collection and accurate documentation and reporting of catches, STECF recommends that the recommends that the recommends that the respective carcass).  7.12. Request for an STECF assessment of bycatches in the industrial fishery in the Ballic Sea STECF notes that monitoring of the bycatch from Baltic pelagic fisheries is currently undertaken by most EU Member States and that these data are reported to ICES. Hence STECF accom		
cape Verde FPA (and in FPA areas in the ICCAT area more widely) should be revisited when the SCRS meeting on September 2012 review the results of the 2012 ICCAT short-fin mako assessment. The results of the assessment should be reviewed together with existing results from PSA risk analysis. STECF suggests that this could be undertaken during the EWG 12-17 which is scheduled to meet from 8-12 October 2012.  Given (i) the absence of an assessment for short-fin mako shark in the IOTC area, (ii) the high vulnerability to the longline fleet indicated by the PSA and (iii) evidence that short-fin mako shark may be a target species, STECF recommends that to adopt a precautionary approach a minimum requirement is that the annual catch of the short-fin mako shark should not increase above recent levels [2007-2010 average] in any FPA areas within the IOTC area until more reliable stock assessment results are available STECF recommends that more comprehensive species-specific catch and biological data for sharks are needed to support the assessment of population status, to model the effects of fishing and to model the effects of alternate management options, especially in the Madagascar PPA area. For the Madagascar area, STECF recommends that the recommends that any sharks caught in FPA fisheries should be retained and landed whole (with fins wholly or partly attached to their respective carcass).  7.12. Request for an STECF assessment of bycatches in the industrial fishery in the Baltic Sea  STECF recommends that the Commission request ICES to publish the species composition of catches from pelagic fleets in the Baltic plagic fisheries is currently undertaken by most EU Member States and that these data are reported to ICES.  Hence STECF recommends that the Commission request ICES to publish the species composition of catches from pelagic fleets in the Baltic in the Reports of the WGFAS (as is for example done by the WGNSSK for the North Sea).  STECF report 12-03  Recommendation  5.1. STECF EWG 12-10: Assessment of Medite		
Incomplete the SCRS meeting on September 2012 review the results of the 2012 ICCAT short-fin mako assessment. The results of the assessment should be reviewed together with existing results from PSA risk analysis. STECF suggests that this could be undertaken during the EWG 12-17 which is scheduled to meet from 8-12 October 2012.  Given (i) the absence of an assessment for short-fin mako shark in the IOTC area, (ii) the high vulnerability to the longline fleet indicated by the PSA and (iii) evidence that short-fin mako shark may be a target species, STECF recommends that to adopt a precautionary approach a minimum requirement is that the annual catch of the short-fin mako shark should not increase above recent levels [2007-2010 average] in any FPA areas within the IOTC area until more reliable stock assessment results are available  STECF recommends that more comprehensive species-specific catch and biological data for sharks are needed to support the assessment of population status, to model the effects of fishing and to model the effects of alternate management options, especially in the Madagascar PPA area. For the Madagascar area, STECF recommends that the recommendations on data collection relating to sharks that are provided by the IOTC WPEB are followed.  To facilitate data collection and accurate documentation and reporting of catches, STECF recommends that any sharks caught in FPA fisheries should be retained and landed whole (with fins wholly or partly attached to their respective carcass).  7.12. Request for an STECF assessment of bycatches in the industrial fishery in the Baltic Sea  STECF recommends that the Commission request ICES to publish the species composition of catches from pelagic fleets in the Baltic in the Reports of the WGBFAS (as is for example done by the WGNSSK for the North Sea).  STECF report 12-03  Recommendation  5.1. STECF EWG 12-10: Assessment of Mediterranean Stocks Part I As a result of its review of the Report of the STECF-EWG 12-10 on assessment of Mediterranean stocks, the		
ICCAT short-fin mako assessment. The results of the assessment should be reviewed together with existing results from PSA risk analysis. STECF suggests that this could be undertaken during the EWG 12-17 which is scheduled to meet from 8-12 October 2012.  Given (i) the absence of an assessment for short-fin mako shark in the IOTC area, (ii) the high vulnerability to the longline fleet indicated by the PSA and (iii) evidence that short-fin mako shark may be a target species, STECF recommends that to adopt a precautionary approach a minimum requirement is that the annual catch of the short-fin mako shark should not increase above recent levels [2007-2010 average] in any FPA areas within the IOTC area until more reliable stock assessment results are available  STECF recommends that more comprehensive species-specific catch and biological data for sharks are needed to support the assessment of population status, to model the effects of fishing and to model the effects of alternate management options, especially in the Madagascar FPA area. For the Madagascar area, STECF recommends that the recommendations on data collection relating to sharks that are provided by the IOTC WPEB are followed.  To facilitate data collection and accurate documentation and reporting of catches, STECF recommends that any sharks caught in FPA fisheries should be retained and landed whole (with fins wholly or partly attached to their respective careass).  7.12. Request for an STECF assessment of bycatches in the industrial fishery in the Baltic Sea  STECF rotes that monitoring of the bycatch from Baltic pelagic fisheries is currently undertaken by most EU Member States and that these data are reported to ICES.  Hence STECF recommends that the Commission request ICES to publish the species composition of catches from pelagic fleets in the Baltic in the Reports of the WGBFAS (as is for example done by the WGNSSK for the North Sea).  STECF report 12-03  Recommendation  5.1. STECF EWG 12-10: Assessment of Mediterranean Stocks Part I As a result		
together with existing results from PSA risk analysis. STECF suggests that this could be undertaken during the EWG 12-17 which is scheduled to meet from 8-12 October 2012.  Given (i) the absence of an assessment for short-fin mako shark in the IOTC area, (ii) the high vulnerability to the longline fleet indicated by the PSA and (iii) evidence that short-fin mako shark may be a target species. STECF recommends that to adopt a precautionary approach a minimum requirement is that the annual catch of the short fin mako shark should not increase above recent levels [2007-2010 average] in any FPA areas within the IOTC area until more reliable stock assessment results are available  STECF recommends that more comprehensive species-specific catch and biological data for sharks are needed to support the assessment of population status, to model the effects of fishing and to model the effects of alternate management options, especially in the Madagascar FPA area. For the Madagascar area, STECF recommends that the recommendations on data collection relating to sharks that are provided by the IOTC WPEB are followed.  To facilitate data collection and accurate documentation and reporting of catches, STECF recommends that any sharks caught in FPA fisheries should be retained and landed whole (with fins wholly or partly attached to their respective carcass).  7.12. Request for an STECF assessment of bycatches in the industrial fishery in the Baltic Sea  STECF rotes that monitoring of the bycatch from Baltic pelagic fisheries is currently undertaken by most EU Member States and that these data are reported to ICES. Hence STECF recommends that the Commission request ICES to publish the species composition of catches from pelagic fleets in the Baltic in the Reports of the WGBFAS (as is for example done by the WGNSSK for the North Sea).  STECF report 12-03  Recommendation  5.1. STECF EWG 12-10: Assessment of Mediterranean Stocks, the STECF has drawn the following recommendations:  1)In an attempt to ensure future data quality and		
he undertaken during the EWG 12-17 which is scheduled to meet from 8-12 October 2012.  Given (i) the absence of an assessment for short-fin mako shark in the IOTC area, (ii) the high vulnerability to the longline fleet indicated by the PSA and (iii) evidence that short-fin mako shark may be a target species, STECF recommends that to adopt a precautionary approach a minimum requirement is that the annual catch of the short-fin mako shark should not increase above recent levels [2007-2010 average] in any FPA areas within the IOTC area until more reliable stock assessment results are available  STECF recommends that more comprehensive species-specific catch and biological data for sharks are needed to support the assessment of population status, to model the effects of fishing and to model the effects of alternate management options, especially in the Madagascar FPA area. For the Madagascar area, STECF recommends that the recommendations on data collection relating to sharks that are provided by the IOTC WPEB are followed.  To facilitate data collection and accurate documentation and reporting of catches, STECF recommends that any sharks caught in FPA fisheries should be retained and landed whole (with fins wholly or partly attached to their respective carcass).  7.12. Request for an STECF assessment of bycatches in the industrial fishery in the Baltic Sea STECF notes that monitoring of the bycatch from Baltic pelagic fisheries is currently undertaken by most EU Member States and that these data are reported to ICES.  Hence STECF recommends that the Commission request ICES to publish the species composition of catches from pelagic fleets in the Baltic in the Reports of the WGBFAS (as is for example done by the WGNSSK for the North Sea).  STECF report 12-03  Recommendation  5.1. STECF EWG 12-10: Assessment of Mediterranean Stocks Part I As a result of its review of the Report of the STECF-EWG 12-10 on assessment of Mediterranean stocks, the STECF has drawn the following recommendations:  1) In an attempt to ensure		
Given (i) the absence of an assessment for short-fin mako shark in the IOTC area, (ii) the high vulnerability to the longline fleet indicated by the PSA and (iii) evidence that short-fin mako shark may be a target species, STECF recommends that to adopt a precautionary approach a minimum requirement is that the annual catch of the short-fin mako shark should not increase above recent levels [2007-2010 average] in any FPA areas within the IOTC area until more reliable stock assessment results are available  STECF recommends that more comprehensive species-specific catch and biological data for sharks are needed to support the assessment of population status, to model the effects of fishing and to model the effects of alternate management options, especially in the Madagascar FPA area. For the Madagascar area, STECF recommends that the recommendations on data collection relating to sharks that are provided by the IOTC WPEB are followed.  To facilitate data collection and accurate documentation and reporting of catches, STECF recommends that any sharks caught in FPA fisheries should be retained and landed whole (with fins wholly or partly attached to their respective carcass).  7.12. Request for an STECF assessment of bycatches in the industrial fishery in the Baltic Sea  STECF notes that monitoring of the bycatch from Baltic pelagic fisheries is currently undertaken by most EU Member States and that these data are reported to ICES. Hence STECF recommends that the Commission request ICES to publish the species composition of catches from pelagic fleets in the Baltic in the Reports of the WGBFAS (as is for example done by the WGNSSK for the North Sea).  STECF report 12-03  Recommendation  5.1. STECF EWG 12-10: Assessment of Mediterranean Stocks Part I As a result of its review of the Report of the STECF-EWG 12-10 on assessment of Mediterranean stocks, the STECF has drawn the following recommendations:  1)In an attempt to ensure future data quality and completeness contained in section ** of the EWG 12-10 report to		
Given (i) the absence of an assessment for short-fin mako shark in the IOTC area, (ii) the high vulnerability to the longline fleet indicated by the PSA and (iii) evidence that short-fin mako shark may be a target species, STECF recommends that to adopt a precautionary approach a minimum requirement is that the annual catch of the short-fin mako shark should not increase above recent levels [2007-2010 average] in any FPA areas within the IOTC area until more reliable stock assessment results are available  STECF recommends that more comprehensive species-specific catch and biological data for sharks are needed to support the assessment of population status, to model the effects of fishing and to model the effects of alternate management options, especially in the Madagascar FPA area. For the Madagascar area, STECF recommends that the recommendations on data collection relating to sharks that are provided by the IOTC WPEB are followed.  To facilitate data collection and accurate documentation and reporting of catches, STECF recommends that any sharks caught in FPA fisheries should be retained and landed whole (with fins wholly or partly attached to their respective carcass).  7.12. Request for an STECF assessment of bycatches in the industrial fishery in the Baltic Sea  STECF notes that monitoring of the bycatch from Baltic pelagic fisheries is currently undertaken by most EU Member States and that these data are reported to ICES. Hence STECF recommends that the Commission request ICES to publish the species composition of catches from pelagic fleets in the Baltic in the Reports of the WGBFAS (as is for example done by the WGNSSK for the North Sea).  STECF report 12-03  Recommendation  5.1. STECF EWG 12-10: Assessment of Mediterranean Stocks Part I As a result of its review of the Report of the STECF-EWG 12-10 on assessment of Mediterranean stocks, the STECF has drawn the following recommendations:  1)In an attempt to ensure future data quality and completeness, STECF recommends that DG MARE communicate the deta		
the high vulnerability to the longline fleet indicated by the PSA and (iii) evidence that short- fin mako shark may be a target species, STECF recommends that to adopt a precautionary approach a minimum requirement is that the annual catch of the short- fin mako shark should not increase above recent levels [2007-2010 average] in any FPA areas within the IOTC area until more reliable stock assessment results are available  STECF recommends that more comprehensive species-specific catch and biological data for sharks are needed to support the assessment of population status, to model the effects of fishing and to model the effects of alternate management options, especially in the Madagascar FPA area. For the Madagascar area, STECF recommends that the recommendations on data collection relating to sharks that are provided by the IOTC WPEB are followed.  To facilitate data collection and accurate documentation and reporting of catches, STECF recommends that any sharks caught in FPA fisheries should be retained and landed whole (with fins wholly or partly attached to their respective carcass).  7.12. Request for an STECF assessment of bycatches in the industrial fishery in the Baltic Sea  STECF notes that monitoring of the bycatch from Baltic pelagic fisheries is currently undertaken by most EU Member States and that these data are reported to ICES.  Hence STECF recommends that the Commission request ICES to publish the species composition of catches from pelagic fleets in the Baltic in the Reports of the WGBFAS (as is for example done by the WGNSSK for the North Sea).  STECF report 12-03  Recommendation  5.1. STECF EWG 12-10: Assessment of Mediterranean Stocks Part I  As a result of its review of the Report of the STECF-EWG 12-10 on assessment of Mediterranean stocks, the STECF has drawn the following recommendations:  1) In an attempt to ensure future data quality and completeness, STECF recommends that DG MARE communicate the detailed comments on data quality and completeness contained in section ** of the EWG		
vulnerability to the longline fleet indicated by the PSA and (iii) evidence that short- fin mako shark may be a target species, STECF recommends that to adopt a precautionary approach a minimum requirement is that the annual catch of the short- fin mako shark should not increase above recent levels [2007-2010 average] in any FPA areas within the IOTC area until more reliable stock assessment results are available  STECF recommends that more comprehensive species-specific catch and biological data for sharks are needed to support the assessment of population status, to model the effects of fishing and to model the effects of alternate management options, especially in the Madagascar PA area. For the Madagascar area, STECF recommends that the recommendations on data collection relating to sharks that are provided by the IOTC WPEB are followed.  To facilitate data collection and accurate documentation and reporting of catches, STECF recommends that any sharks caught in FPA fisheries should be retained and landed whole (with fins wholly or partly attached to their respective carcass).  7.12. Request for an STECF assessment of bycatches in the industrial fishery in the Baltic Sea  STECF notes that monitoring of the bycatch from Baltic pelagic fisheries is currently undertaken by most EU Member States and that these data are reported to ICES. Hence STECF recommends that the Commission request ICES to publish the species composition of catches from pelagic fleets in the Baltic in the Reports of the WGBFAS (as is for example done by the WGNSSK for the North Sea).  STECF report 12-03  Recommendation  5.1.STECF EWG 12-10: Assessment of Mediterranean Stocks Part I  As a result of its review of the Report of the STECF-EWG 12-10 on assessment of Mediterranean stocks, the STECF has drawn the following recommendations:  1) In an attempt to ensure future data quality and completeness, STECF recommends that DG MARE communicate the detailed comments on data quality and completeness contained in section ** of the EWG 12-10 report		
fin mako shark may be a target species, STECF recommends that to adopt a precautionary approach a minimum requirement is that the annual catch of the short-fin mako shark should not increase above recent levels [2007-2010 average] in any FPA areas within the IOTC area until more reliable stock assessment results are available  STECF recommends that more comprehensive species-specific catch and biological data for sharks are needed to support the assessment of population status, to model the effects of fishing and to model the effects of alternate management options, especially in the Madagascar FPA area. For the Madagascar area, STECF recommends that the recommendations on data collection relating to sharks that are provided by the IOTC WPEB are followed.  To facilitate data collection and accurate documentation and reporting of catches, STECF recommends that any sharks caught in FPA fisheries should be retained and landed whole (with fins wholly or partly attached to their respective carcass).  7.12. Request for an STECF assessment of bycatches in the industrial fishery in the Baltic Sea  STECF notes that monitoring of the bycatch from Baltic pelagic fisheries is currently undertaken by most EU Member States and that these data are reported to ICES. Hence STECF recommends that the Commission request ICES to publish the species composition of catches from pelagic fleets in the Baltic in the Reports of the WGBFAS (as is for example done by the WGNSSK for the North Sea).  STECF report 12-03  Recommendation  5.1. STECF EWG 12-10: Assessment of Mediterranean Stocks Part I  As a result of its review of the Report of the STECF-EWG 12-10 on assessment of Mediterranean stocks, the STECF has drawn the following recommendations:  1) In an attempt to ensure future data quality and completeness, STECF recommendations are finite and that DG MARE communicate the detailed comments on data quality and completeness contained in section ** of the EWG 12-10 report to Member States' DCF program national correspondents.  Not applic		
precautionary approach a minimum requirement is that the annual catch of the short- fin make shark should not increase above recent levels [2007-2010 average] in any FPA areas within the IOTC area until more reliable stock assessment results are available  STECF recommends that more comprehensive species-specific catch and biological data for sharks are needed to support the assessment of population status, to model the effects of fishing and to model the effects of alternate management options, especially in the Madagascar FPA area. For the Madagascar area, STECF recommends that the recommendations on data collection relating to sharks that are provided by the IOTC WPEB are followed.  To facilitate data collection and accurate documentation and reporting of catches, STECF recommends that any sharks caught in FPA fisheries should be retained and landed whole (with fins wholly or partly attached to their respective carcass).  7.12. Request for an STECF assessment of bycatches in the industrial fishery in the Baltic Sea STECF notes that monitoring of the bycatch from Baltic pelagic fisheries is currently undertaken by most EU Member States and that these data are reported to ICES. Hence STECF recommends that the Commission request ICES to publish the species composition of catches from pelagic fleets in the Baltic in the Reports of the WGBFAS (as is for example done by the WGNSSK for the North Sea).  STECF report 12-03  Recommendation  5.1. STECF EWG 12-10: Assessment of Mediterranean Stocks Part I As a result of its review of the Report of the STECF-EWG 12-10 on assessment of Mediterranean stocks, the STECF has drawn the following recommendations:  1)In an attempt to ensure future data quality and completeness, STECF recommends that DG MARE communicate the detailed comments on data quality and completeness contained in section ** of the EWG 12-10 report to Member States' DCF program national correspondents.  Not applicable to MS  Not applicable to MS  Not applicable to MS  PoCF program national correspondents.		
fin mako shark should not increase above recent levels [2007-2010 average] in any FPA areas within the IOTC area until more reliable stock assessment results are available  STECF recommends that more comprehensive species-specific catch and biological data for sharks are needed to support the assessment of population status, to model the effects of fishing and to model the effects of alternate management options, especially in the Madagascar FPA area. For the Madagascar area, STECF recommends that the recommendations on data collection relating to sharks that are provided by the IOTC WPEB are followed.  To facilitate data collection and accurate documentation and reporting of catches, STECF recommends that any sharks caught in FPA fisheries should be retained and landed whole (with fins wholly or partly attached to their respective carcass).  7.12. Request for an STECF assessment of bycatches in the industrial fishery in the Baltic Sea STECF notes that monitoring of the bycatch from Baltic pelagic fisheries is currently undertaken by most EU Member States and that these data are reported to ICES. Hence STECF recommends that the Commission request ICES to publish the species composition of catches from pelagic fleets in the Baltic in the Reports of the WGBFAS (as is for example done by the WGNSSK for the North Sea).  STECF report 12-03  Recommendation  5.1. STECF EWG 12-10: Assessment of Mediterranean Stocks Part I As a result of its review of the Report of the STECF-EWG 12-10 on assessment of Mediterranean stocks, the STECF has drawn the following recommendations:  1)In an attempt to ensure future data quality and completeness, STECF recommends that DG MARE communicate the detailed comments on data quality and completeness contained in section ** of the EWG 12-10 report to Member States' DCF program national correspondents.  Not applicable to MS  Not applicable to MS  Not applicable to MS  Not applicable to MS		
FPA areas within the IOTC area until more reliable stock assessment results are available  STECF recommends that more comprehensive species-specific catch and biological data for sharks are needed to support the assessment of population status, to model the effects of fishing and to model the effects of alternate management options, especially in the Madagascar FPA area. For the Madagascar area, STECF recommends that the recommendations on data collection relating to sharks that are provided by the IOTC WPEB are followed.  To facilitate data collection and accurate documentation and reporting of catches, STECF recommends that any sharks caught in FPA fisheries should be retained and landed whole (with fins wholly or partly attached to their respective carcass).  7.12. Request for an STECF assessment of bycatches in the industrial fishery in the Baltic Sea  STECF notes that monitoring of the bycatch from Baltic pelagic fisheries is currently undertaken by most EU Member States and that these data are reported to ICES, Hence STECF recommends that the Commission request ICES to publish the species composition of catches from pelagic fleets in the Baltic in the Reports of the WGBFAS (as is for example done by the WGNSSK for the North Sea).  STECF report 12-03  Recommendation  5.1. STECF EWG 12-10: Assessment of Mediterranean Stocks Part I  As a result of its review of the Report of the STECF-EWG 12-10 on assessment of Mediterranean stocks, the STECF has drawn the following recommendations:  1) In an attempt to ensure future data quality and completeness, STECF recommends that DG MARE communicate the detailed comments on data quality and completeness contained in section ** of the EWG 12-10 report to Member States' DCF program national correspondents.  Noting that the time and resources required to undertake stock assessments of resources in the Mediterranean are finite and that there is little point in undertaking		Not applicable to MS
STECF recommends that more comprehensive species-specific catch and biological data for sharks are needed to support the assessment of population status, to model the effects of fishing and to model the effects of alternate management options, especially in the Madagascar FPA area. For the Madagascar area, STECF recommends that the recommendations on data collection relating to sharks that are provided by the IOTC WPEB are followed.  To facilitate data collection and accurate documentation and reporting of catches, STECF recommends that any sharks caught in FPA fisheries should be retained and landed whole (with fins wholly or partly attached to their respective carcass).  7.12. Request for an STECF assessment of bycatches in the industrial fishery in the Baltic Sea STECF notes that monitoring of the bycatch from Baltic pelagic fisheries is currently undertaken by most EU Member States and that these data are reported to ICES.  Hence STECF recommends that the Commission request ICES to publish the species composition of catches from pelagic fleets in the Baltic in the Reports of the WGBFAS (as is for example done by the WGNSSK for the North Sea).  STECF report 12-03  Recommendation  S.1. STECF EWG 12-10: Assessment of Mediterranean Stocks Part I As a result of its review of the Report of the STECF-EWG 12-10 on assessment of Mediterranean stocks, the STECF has drawn the following recommendations:  1) In an attempt to ensure future data quality and completeness, STECF recommends that DG MARE communicate the detailed comments on data quality and completeness contained in section ** of the EWG 12-10 report to Member States' DCF program national correspondents.  Not applicable to MS  Not applicable to MS  Not applicable to MS		
data for sharks are needed to support the assessment of population status, to model the effects of fishing and to model the effects of alternate management options, especially in the Madagascar FPA area. For the Madagascar area, STECF recommends that the recommendations on data collection relating to sharks that are provided by the IOTC WPEB are followed.  To facilitate data collection and accurate documentation and reporting of catches, STECF recommends that any sharks caught in FPA fisheries should be retained and landed whole (with fins wholly or partly attached to their respective carcass).  7.12. Request for an STECF assessment of bycatches in the industrial fishery in the Baltic Sea  STECF notes that monitoring of the bycatch from Baltic pelagic fisheries is currently undertaken by most EU Member States and that these data are reported to ICES. Hence STECF recommends that the Commission request ICES to publish the species composition of catches from pelagic fleets in the Baltic in the Reports of the WGBFAS (as is for example done by the WGNSSK for the North Sea).  STECF report 12-03  Recommendation  5.1. STECF EWG 12-10: Assessment of Mediterranean Stocks Part I As a result of its review of the Report of the STECF-EWG 12-10 on assessment of Mediterranean stocks, the STECF has drawn the following recommendations:  1) In an attempt to ensure future data quality and completeness, STECF recommends that DG MARE communicate the detailed comments on data quality and completeness contained in section ** of the EWG 12-10 report to Member States' DCF program national correspondents.  Not applicable to MS  Not applicable to MS  Not applicable to MS	available	
data for sharks are needed to support the assessment of population status, to model the effects of fishing and to model the effects of alternate management options, especially in the Madagascar FPA area. For the Madagascar area, STECF recommends that the recommendations on data collection relating to sharks that are provided by the IOTC WPEB are followed.  To facilitate data collection and accurate documentation and reporting of catches, STECF recommends that any sharks caught in FPA fisheries should be retained and landed whole (with fins wholly or partly attached to their respective carcass).  7.12. Request for an STECF assessment of bycatches in the industrial fishery in the Baltic Sea  STECF notes that monitoring of the bycatch from Baltic pelagic fisheries is currently undertaken by most EU Member States and that these data are reported to ICES. Hence STECF recommends that the Commission request ICES to publish the species composition of catches from pelagic fleets in the Baltic in the Reports of the WGBFAS (as is for example done by the WGNSSK for the North Sea).  STECF report 12-03  Recommendation  5.1. STECF EWG 12-10: Assessment of Mediterranean Stocks Part I As a result of its review of the Report of the STECF-EWG 12-10 on assessment of Mediterranean stocks, the STECF has drawn the following recommendations:  1) In an attempt to ensure future data quality and completeness, STECF recommends that DG MARE communicate the detailed comments on data quality and completeness contained in section ** of the EWG 12-10 report to Member States' DCF program national correspondents.  Not applicable to MS  Not applicable to MS  Not applicable to MS	STECF recommends that more comprehensive species-specific catch and biological	
in the Madagascar FPA area. For the Madagascar area, STECF recommends that the recommendations on data collection relating to sharks that are provided by the IOTC WPEB are followed.  To facilitate data collection and accurate documentation and reporting of catches, STECF recommends that any sharks caught in FPA fisheries should be retained and landed whole (with fins wholly or partly attached to their respective carcass).  7.12. Request for an STECF assessment of bycatches in the industrial fishery in the Baltic Sea STECF notes that monitoring of the bycatch from Baltic pelagic fisheries is currently undertaken by most EU Member States and that these data are reported to ICES. Hence STECF recommends that the Commission request ICES to publish the species composition of catches from pelagic fleets in the Baltic in the Reports of the WGBFAS (as is for example done by the WGNSSK for the North Sea).  STECF report 12-03  Recommendation  5.1. STECF EWG 12-10: Assessment of Mediterranean Stocks Part I As a result of its review of the Report of the STECF-EWG 12-10 on assessment of Mediterranean stocks, the STECF has drawn the following recommendations:  1)In an attempt to ensure future data quality and completeness, STECF recommends that DG MARE communicate the detailed comments on data quality and completeness contained in section ** of the EWG 12-10 report to Member States' DCF program national correspondents.  Not applicable to MS  Not applicable to MS  Not applicable to MS  Not applicable to MS		
recommendations on data collection relating to sharks that are provided by the IOTC WPEB are followed.  To facilitate data collection and accurate documentation and reporting of catches, STECF recommends that any sharks caught in FPA fisheries should be retained and landed whole (with fins wholly or partly attached to their respective carcass).  7.12. Request for an STECF assessment of bycatches in the industrial fishery in the Baltic Sea  STECF notes that monitoring of the bycatch from Baltic pelagic fisheries is currently undertaken by most EU Member States and that these data are reported to ICES. Hence STECF recommends that the Commission request ICES to publish the species composition of catches from pelagic fleets in the Baltic in the Reports of the WGBFAS (as is for example done by the WGNSSK for the North Sea).  STECF report 12-03  Recommendation  5.1. STECF EWG 12-10: Assessment of Mediterranean Stocks Part I As a result of its review of the Report of the STECF-EWG 12-10 on assessment of Mediterranean stocks, the STECF has drawn the following recommendations:  1)In an attempt to ensure future data quality and completeness, STECF recommends that DG MARE communicate the detailed comments on data quality and completeness contained in section ** of the EWG 12-10 report to Member States' DCF program national correspondents.  Noting that the time and resources required to undertake stock assessments of resources in the Mediterranean are finite and that there is little point in undertaking	effects of fishing and to model the effects of alternate management options, especially	
WPEB are followed.  To facilitate data collection and accurate documentation and reporting of catches, STECF recommends that any sharks caught in FPA fisheries should be retained and landed whole (with fins wholly or partly attached to their respective carcass).  7.12. Request for an STECF assessment of bycatches in the industrial fishery in the Baltic Sea  STECF notes that monitoring of the bycatch from Baltic pelagic fisheries is currently undertaken by most EU Member States and that these data are reported to ICES. Hence STECF recommends that the Commission request ICES to publish the species composition of catches from pelagic fleets in the Baltic in the Reports of the WGBFAS (as is for example done by the WGNSSK for the North Sea).  STECF report 12-03  Recommendation  5.1. STECF EWG 12-10: Assessment of Mediterranean Stocks Part I As a result of its review of the Report of the STECF-EWG 12-10 on assessment of Mediterranean stocks, the STECF has drawn the following recommendations:  1) In an attempt to ensure future data quality and completeness, STECF recommends that DG MARE communicate the detailed comments on data quality and completeness contained in section *** of the EWG 12-10 report to Member States' DCF program national correspondents.  Not applicable to MS  Not applicable to MS  Not applicable to MS		
To facilitate data collection and accurate documentation and reporting of catches, STECF recommends that any sharks caught in FPA fisheries should be retained and landed whole (with fins wholly or partly attached to their respective carcass).  7.12. Request for an STECF assessment of bycatches in the industrial fishery in the Baltic Sea  STECF notes that monitoring of the bycatch from Baltic pelagic fisheries is currently undertaken by most EU Member States and that these data are reported to ICES.  Hence STECF recommends that the Commission request ICES to publish the species composition of catches from pelagic fleets in the Baltic in the Reports of the WGBFAS (as is for example done by the WGNSSK for the North Sea).  STECF report 12-03  Recommendation  5.1. STECF EWG 12-10: Assessment of Mediterranean Stocks Part I  As a result of its review of the Report of the STECF-EWG 12-10 on assessment of Mediterranean stocks, the STECF has drawn the following recommendations:  1)In an attempt to ensure future data quality and completeness, STECF recommends that DG MARE communicate the detailed comments on data quality and completeness contained in section ** of the EWG 12-10 report to Member States' DCF program national correspondents.  Not applicable to MS  Not applicable to MS  Not applicable to MS		
STECF recommends that any sharks caught in FPA fisheries should be retained and landed whole (with fins wholly or partly attached to their respective carcass).  7.12. Request for an STECF assessment of bycatches in the industrial fishery in the Baltic Sea  STECF notes that monitoring of the bycatch from Baltic pelagic fisheries is currently undertaken by most EU Member States and that these data are reported to ICES.  Hence STECF recommends that the Commission request ICES to publish the species composition of catches from pelagic fleets in the Baltic in the Reports of the WGBFAS (as is for example done by the WGNSSK for the North Sea).  STECF report 12-03  Recommendation  5.1. STECF EWG 12-10: Assessment of Mediterranean Stocks Part I  As a result of its review of the Report of the STECF-EWG 12-10 on assessment of Mediterranean stocks, the STECF has drawn the following recommendations:  1)In an attempt to ensure future data quality and completeness, STECF recommends that DG MARE communicate the detailed comments on data quality and completeness contained in section ** of the EWG 12-10 report to Member States' DCF program national correspondents.  Noting that the time and resources required to undertake stock assessments of resources in the Mediterranean are finite and that there is little point in undertaking		
In an attempt to ensure future data quality and completeness contained in section ** of the EWG 12-10 report to Member States'  DCF program national correspondents.  Not applicable to MS		
7.12. Request for an STECF assessment of bycatches in the industrial fishery in the Baltic Sea  STECF notes that monitoring of the bycatch from Baltic pelagic fisheries is currently undertaken by most EU Member States and that these data are reported to ICES. Hence STECF recommends that the Commission request ICES to publish the species composition of catches from pelagic fleets in the Baltic in the Reports of the WGBFAS (as is for example done by the WGNSSK for the North Sea).  STECF report 12-03  Recommendation  5.1. STECF EWG 12-10: Assessment of Mediterranean Stocks Part I As a result of its review of the Report of the STECF-EWG 12-10 on assessment of Mediterranean stocks, the STECF has drawn the following recommendations:  1) In an attempt to ensure future data quality and completeness, STECF recommends that DG MARE communicate the detailed comments on data quality and completeness contained in section ** of the EWG 12-10 report to Member States' DCF program national correspondents.  Noting that the time and resources required to undertake stock assessments of resources in the Mediterranean are finite and that there is little point in undertaking	STECF recommends that any sharks caught in FPA fisheries should be retained and	
the Baltic Sea  STECF notes that monitoring of the bycatch from Baltic pelagic fisheries is currently undertaken by most EU Member States and that these data are reported to ICES. Hence STECF recommends that the Commission request ICES to publish the species composition of catches from pelagic fleets in the Baltic in the Reports of the WGBFAS (as is for example done by the WGNSSK for the North Sea).  STECF report 12-03  Recommendation  5.1. STECF EWG 12-10: Assessment of Mediterranean Stocks Part I As a result of its review of the Report of the STECF-EWG 12-10 on assessment of Mediterranean stocks, the STECF has drawn the following recommendations:  1)In an attempt to ensure future data quality and completeness, STECF recommends that DG MARE communicate the detailed comments on data quality and completeness contained in section ** of the EWG 12-10 report to Member States' DCF program national correspondents.  Noting that the time and resources required to undertake stock assessments of resources in the Mediterranean are finite and that there is little point in undertaking		
STECF notes that monitoring of the bycatch from Baltic pelagic fisheries is currently undertaken by most EU Member States and that these data are reported to ICES.  Hence STECF recommends that the Commission request ICES to publish the species composition of catches from pelagic fleets in the Baltic in the Reports of the WGBFAS (as is for example done by the WGNSSK for the North Sea).  STECF report 12-03  Recommendation  5.1. STECF EWG 12-10: Assessment of Mediterranean Stocks Part I As a result of its review of the Report of the STECF-EWG 12-10 on assessment of Mediterranean stocks, the STECF has drawn the following recommendations:  1) In an attempt to ensure future data quality and completeness, STECF recommends that DG MARE communicate the detailed comments on data quality and completeness contained in section ** of the EWG 12-10 report to Member States' DCF program national correspondents.  Noting that the time and resources required to undertake stock assessments of resources in the Mediterranean are finite and that there is little point in undertaking	landed whole (with fins wholly or partly attached to their respective carcass).	
undertaken by most EU Member States and that these data are reported to ICES. Hence STECF recommends that the Commission request ICES to publish the species composition of catches from pelagic fleets in the Baltic in the Reports of the WGBFAS (as is for example done by the WGNSSK for the North Sea).  STECF report 12-03  Recommendation  5.1. STECF EWG 12-10: Assessment of Mediterranean Stocks Part I As a result of its review of the Report of the STECF-EWG 12-10 on assessment of Mediterranean stocks, the STECF has drawn the following recommendations:  1) In an attempt to ensure future data quality and completeness, STECF recommends that DG MARE communicate the detailed comments on data quality and completeness contained in section ** of the EWG 12-10 report to Member States' DCF program national correspondents.  Noting that the time and resources required to undertake stock assessments of resources in the Mediterranean are finite and that there is little point in undertaking	landed whole (with fins wholly or partly attached to their respective carcass).  7.12. Request for an STECF assessment of bycatches in the industrial fishery in	
Hence STECF recommends that the Commission request ICES to publish the species composition of catches from pelagic fleets in the Baltic in the Reports of the WGBFAS (as is for example done by the WGNSSK for the North Sea).  STECF report 12-03  Recommendation  5.1. STECF EWG 12-10: Assessment of Mediterranean Stocks Part I As a result of its review of the Report of the STECF-EWG 12-10 on assessment of Mediterranean stocks, the STECF has drawn the following recommendations:  1) In an attempt to ensure future data quality and completeness, STECF recommends that DG MARE communicate the detailed comments on data quality and completeness contained in section ** of the EWG 12-10 report to Member States' DCF program national correspondents.  Noting that the time and resources required to undertake stock assessments of resources in the Mediterranean are finite and that there is little point in undertaking	landed whole (with fins wholly or partly attached to their respective carcass).  7.12. Request for an STECF assessment of bycatches in the industrial fishery in the Baltic Sea	
composition of catches from pelagic fleets in the Baltic in the Reports of the WGBFAS (as is for example done by the WGNSSK for the North Sea).  STECF report 12-03  Recommendation  5.1. STECF EWG 12-10: Assessment of Mediterranean Stocks Part I As a result of its review of the Report of the STECF-EWG 12-10 on assessment of Mediterranean stocks, the STECF has drawn the following recommendations:  1) In an attempt to ensure future data quality and completeness, STECF recommends that DG MARE communicate the detailed comments on data quality and completeness contained in section ** of the EWG 12-10 report to Member States' DCF program national correspondents.  Noting that the time and resources required to undertake stock assessments of resources in the Mediterranean are finite and that there is little point in undertaking	landed whole (with fins wholly or partly attached to their respective carcass).  7.12. Request for an STECF assessment of bycatches in the industrial fishery in the Baltic Sea  STECF notes that monitoring of the bycatch from Baltic pelagic fisheries is currently	N. J. H. MG
WGBFAS (as is for example done by the WGNSSK for the North Sea).  STECF report 12-03  Recommendation  5.1. STECF EWG 12-10: Assessment of Mediterranean Stocks Part I As a result of its review of the Report of the STECF-EWG 12-10 on assessment of Mediterranean stocks, the STECF has drawn the following recommendations:  1) In an attempt to ensure future data quality and completeness, STECF recommends that DG MARE communicate the detailed comments on data quality and completeness contained in section ** of the EWG 12-10 report to Member States' DCF program national correspondents.  Noting that the time and resources required to undertake stock assessments of resources in the Mediterranean are finite and that there is little point in undertaking	landed whole (with fins wholly or partly attached to their respective carcass).  7.12. Request for an STECF assessment of bycatches in the industrial fishery in the Baltic Sea  STECF notes that monitoring of the bycatch from Baltic pelagic fisheries is currently undertaken by most EU Member States and that these data are reported to ICES.	Not applicable to MS
Recommendation  5.1. STECF EWG 12-10: Assessment of Mediterranean Stocks Part I As a result of its review of the Report of the STECF-EWG 12-10 on assessment of Mediterranean stocks, the STECF has drawn the following recommendations:  1) In an attempt to ensure future data quality and completeness, STECF recommends that DG MARE communicate the detailed comments on data quality and completeness contained in section ** of the EWG 12-10 report to Member States' DCF program national correspondents.  Noting that the time and resources required to undertake stock assessments of resources in the Mediterranean are finite and that there is little point in undertaking	landed whole (with fins wholly or partly attached to their respective carcass).  7.12. Request for an STECF assessment of bycatches in the industrial fishery in the Baltic Sea  STECF notes that monitoring of the bycatch from Baltic pelagic fisheries is currently undertaken by most EU Member States and that these data are reported to ICES.  Hence STECF recommends that the Commission request ICES to publish the species	Not applicable to MS
Recommendation  5.1. STECF EWG 12-10: Assessment of Mediterranean Stocks Part I As a result of its review of the Report of the STECF-EWG 12-10 on assessment of Mediterranean stocks, the STECF has drawn the following recommendations:  1) In an attempt to ensure future data quality and completeness, STECF recommends that DG MARE communicate the detailed comments on data quality and completeness contained in section ** of the EWG 12-10 report to Member States' DCF program national correspondents.  Noting that the time and resources required to undertake stock assessments of resources in the Mediterranean are finite and that there is little point in undertaking	landed whole (with fins wholly or partly attached to their respective carcass).  7.12. Request for an STECF assessment of bycatches in the industrial fishery in the Baltic Sea  STECF notes that monitoring of the bycatch from Baltic pelagic fisheries is currently undertaken by most EU Member States and that these data are reported to ICES.  Hence STECF recommends that the Commission request ICES to publish the species composition of catches from pelagic fleets in the Baltic in the Reports of the	Not applicable to MS
5.1. STECF EWG 12-10: Assessment of Mediterranean Stocks Part I  As a result of its review of the Report of the STECF-EWG 12-10 on assessment of Mediterranean stocks, the STECF has drawn the following recommendations:  1) In an attempt to ensure future data quality and completeness, STECF recommends that DG MARE communicate the detailed comments on data quality and completeness contained in section ** of the EWG 12-10 report to Member States' DCF program national correspondents.  Noting that the time and resources required to undertake stock assessments of resources in the Mediterranean are finite and that there is little point in undertaking	landed whole (with fins wholly or partly attached to their respective carcass).  7.12. Request for an STECF assessment of bycatches in the industrial fishery in the Baltic Sea  STECF notes that monitoring of the bycatch from Baltic pelagic fisheries is currently undertaken by most EU Member States and that these data are reported to ICES. Hence STECF recommends that the Commission request ICES to publish the species composition of catches from pelagic fleets in the Baltic in the Reports of the WGBFAS (as is for example done by the WGNSSK for the North Sea).	Not applicable to MS
As a result of its review of the Report of the STECF-EWG 12-10 on assessment of Mediterranean stocks, the STECF has drawn the following recommendations:  1) In an attempt to ensure future data quality and completeness, STECF recommends that DG MARE communicate the detailed comments on data quality and completeness contained in section ** of the EWG 12-10 report to Member States' DCF program national correspondents.  Noting that the time and resources required to undertake stock assessments of resources in the Mediterranean are finite and that there is little point in undertaking	landed whole (with fins wholly or partly attached to their respective carcass).  7.12. Request for an STECF assessment of bycatches in the industrial fishery in the Baltic Sea  STECF notes that monitoring of the bycatch from Baltic pelagic fisheries is currently undertaken by most EU Member States and that these data are reported to ICES.  Hence STECF recommends that the Commission request ICES to publish the species composition of catches from pelagic fleets in the Baltic in the Reports of the WGBFAS (as is for example done by the WGNSSK for the North Sea).  STECF report 12-03	
Mediterranean stocks, the STECF has drawn the following recommendations:  1) In an attempt to ensure future data quality and completeness, STECF recommends that DG MARE communicate the detailed comments on data quality and completeness contained in section ** of the EWG 12-10 report to Member States' DCF program national correspondents.  Noting that the time and resources required to undertake stock assessments of resources in the Mediterranean are finite and that there is little point in undertaking	landed whole (with fins wholly or partly attached to their respective carcass).  7.12. Request for an STECF assessment of bycatches in the industrial fishery in the Baltic Sea  STECF notes that monitoring of the bycatch from Baltic pelagic fisheries is currently undertaken by most EU Member States and that these data are reported to ICES. Hence STECF recommends that the Commission request ICES to publish the species composition of catches from pelagic fleets in the Baltic in the Reports of the WGBFAS (as is for example done by the WGNSSK for the North Sea).  STECF report 12-03  Recommendation	
1)In an attempt to ensure future data quality and completeness, STECF recommends that DG MARE communicate the detailed comments on data quality and completeness contained in section ** of the EWG 12-10 report to Member States' DCF program national correspondents.  Noting that the time and resources required to undertake stock assessments of resources in the Mediterranean are finite and that there is little point in undertaking	landed whole (with fins wholly or partly attached to their respective carcass).  7.12. Request for an STECF assessment of bycatches in the industrial fishery in the Baltic Sea  STECF notes that monitoring of the bycatch from Baltic pelagic fisheries is currently undertaken by most EU Member States and that these data are reported to ICES. Hence STECF recommends that the Commission request ICES to publish the species composition of catches from pelagic fleets in the Baltic in the Reports of the WGBFAS (as is for example done by the WGNSSK for the North Sea).  STECF report 12-03  Recommendation  5.1. STECF EWG 12-10: Assessment of Mediterranean Stocks Part I	
that DG MARE communicate the detailed comments on data quality and completeness contained in section ** of the EWG 12-10 report to Member States' DCF program national correspondents.  Noting that the time and resources required to undertake stock assessments of resources in the Mediterranean are finite and that there is little point in undertaking	landed whole (with fins wholly or partly attached to their respective carcass).  7.12. Request for an STECF assessment of bycatches in the industrial fishery in the Baltic Sea  STECF notes that monitoring of the bycatch from Baltic pelagic fisheries is currently undertaken by most EU Member States and that these data are reported to ICES. Hence STECF recommends that the Commission request ICES to publish the species composition of catches from pelagic fleets in the Baltic in the Reports of the WGBFAS (as is for example done by the WGNSSK for the North Sea).  STECF report 12-03  Recommendation  5.1. STECF EWG 12-10: Assessment of Mediterranean Stocks Part I As a result of its review of the Report of the STECF-EWG 12-10 on assessment of	
completeness contained in section ** of the EWG 12-10 report to Member States' DCF program national correspondents.  Noting that the time and resources required to undertake stock assessments of resources in the Mediterranean are finite and that there is little point in undertaking	landed whole (with fins wholly or partly attached to their respective carcass).  7.12. Request for an STECF assessment of bycatches in the industrial fishery in the Baltic Sea  STECF notes that monitoring of the bycatch from Baltic pelagic fisheries is currently undertaken by most EU Member States and that these data are reported to ICES. Hence STECF recommends that the Commission request ICES to publish the species composition of catches from pelagic fleets in the Baltic in the Reports of the WGBFAS (as is for example done by the WGNSSK for the North Sea).  STECF report 12-03  Recommendation  5.1. STECF EWG 12-10: Assessment of Mediterranean Stocks Part I  As a result of its review of the Report of the STECF-EWG 12-10 on assessment of Mediterranean stocks, the STECF has drawn the following recommendations:	
DCF program national correspondents.  Noting that the time and resources required to undertake stock assessments of resources in the Mediterranean are finite and that there is little point in undertaking	landed whole (with fins wholly or partly attached to their respective carcass).  7.12. Request for an STECF assessment of bycatches in the industrial fishery in the Baltic Sea  STECF notes that monitoring of the bycatch from Baltic pelagic fisheries is currently undertaken by most EU Member States and that these data are reported to ICES. Hence STECF recommends that the Commission request ICES to publish the species composition of catches from pelagic fleets in the Baltic in the Reports of the WGBFAS (as is for example done by the WGNSSK for the North Sea).  STECF report 12-03  Recommendation  5.1. STECF EWG 12-10: Assessment of Mediterranean Stocks Part I As a result of its review of the Report of the STECF-EWG 12-10 on assessment of Mediterranean stocks, the STECF has drawn the following recommendations:  1) In an attempt to ensure future data quality and completeness, STECF recommends	MS action
Noting that the time and resources required to undertake stock assessments of resources in the Mediterranean are finite and that there is little point in undertaking	landed whole (with fins wholly or partly attached to their respective carcass).  7.12. Request for an STECF assessment of bycatches in the industrial fishery in the Baltic Sea  STECF notes that monitoring of the bycatch from Baltic pelagic fisheries is currently undertaken by most EU Member States and that these data are reported to ICES. Hence STECF recommends that the Commission request ICES to publish the species composition of catches from pelagic fleets in the Baltic in the Reports of the WGBFAS (as is for example done by the WGNSSK for the North Sea).  STECF report 12-03  Recommendation  5.1. STECF EWG 12-10: Assessment of Mediterranean Stocks Part I As a result of its review of the Report of the STECF-EWG 12-10 on assessment of Mediterranean stocks, the STECF has drawn the following recommendations:  1) In an attempt to ensure future data quality and completeness, STECF recommends that DG MARE communicate the detailed comments on data quality and	MS action
resources in the Mediterranean are finite and that there is little point in undertaking	landed whole (with fins wholly or partly attached to their respective carcass).  7.12. Request for an STECF assessment of bycatches in the industrial fishery in the Baltic Sea  STECF notes that monitoring of the bycatch from Baltic pelagic fisheries is currently undertaken by most EU Member States and that these data are reported to ICES. Hence STECF recommends that the Commission request ICES to publish the species composition of catches from pelagic fleets in the Baltic in the Reports of the WGBFAS (as is for example done by the WGNSSK for the North Sea).  STECF report 12-03  Recommendation  5.1. STECF EWG 12-10: Assessment of Mediterranean Stocks Part I As a result of its review of the Report of the STECF-EWG 12-10 on assessment of Mediterranean stocks, the STECF has drawn the following recommendations:  1) In an attempt to ensure future data quality and completeness, STECF recommends that DG MARE communicate the detailed comments on data quality and completeness contained in section ** of the EWG 12-10 report to Member States'	MS action
	landed whole (with fins wholly or partly attached to their respective carcass).  7.12. Request for an STECF assessment of bycatches in the industrial fishery in the Baltic Sea  STECF notes that monitoring of the bycatch from Baltic pelagic fisheries is currently undertaken by most EU Member States and that these data are reported to ICES. Hence STECF recommends that the Commission request ICES to publish the species composition of catches from pelagic fleets in the Baltic in the Reports of the WGBFAS (as is for example done by the WGNSSK for the North Sea).  STECF report 12-03  Recommendation  5.1. STECF EWG 12-10: Assessment of Mediterranean Stocks Part I As a result of its review of the Report of the STECF-EWG 12-10 on assessment of Mediterranean stocks, the STECF has drawn the following recommendations:  1) In an attempt to ensure future data quality and completeness, STECF recommends that DG MARE communicate the detailed comments on data quality and completeness contained in section ** of the EWG 12-10 report to Member States' DCF program national correspondents.	MS action
	landed whole (with fins wholly or partly attached to their respective carcass).  7.12. Request for an STECF assessment of bycatches in the industrial fishery in the Baltic Sea  STECF notes that monitoring of the bycatch from Baltic pelagic fisheries is currently undertaken by most EU Member States and that these data are reported to ICES.  Hence STECF recommends that the Commission request ICES to publish the species composition of catches from pelagic fleets in the Baltic in the Reports of the WGBFAS (as is for example done by the WGNSSK for the North Sea).  STECF report 12-03  Recommendation  5.1. STECF EWG 12-10: Assessment of Mediterranean Stocks Part I As a result of its review of the Report of the STECF-EWG 12-10 on assessment of Mediterranean stocks, the STECF has drawn the following recommendations:  1) In an attempt to ensure future data quality and completeness, STECF recommends that DG MARE communicate the detailed comments on data quality and completeness contained in section ** of the EWG 12-10 report to Member States' DCF program national correspondents.  Noting that the time and resources required to undertake stock assessments of	MS action

requests for stock assessments and advice be focused on a smaller number of stocks. STECF considers that as a rule of thumb, the Committee is unable to adequately deal with more than about 30 assessments per year and proposes that this could be achieved if revised assessments were undertaken biennially. Adopting such an approach would enable better coordination and planning including the appointment of stock co-ordinators and securing availability of appropriate expertise. STECF recommends that DG MARE devise a prioritized biennial schedule for assessments and discuss how such a programme can be incorporated into the annual STECF work programme at the forthcoming STECF Bureau meetings	
5.2. STECF EWG 12-11 and EWG 12-21: Review of national reports on balance	
between fishing capacities and fishing opportunities  STECF recommends to the Commission that further work is carried out by an EWG to evaluate, explore and understand the sustainable harvest indicator and its implications for issues of overcapacity so that more useful expert comments can be made based on the value of the indicator.	
STECF recommends that in order to facilitate the calculation of the balance indicators, the Commission should ensure that the data required in the DC-map includes the maximum observed number of days at sea per vessel per fleet segment. This would enable the technical indicator to be calculated based on DC-Map data. STECF reiterates its recommendation from STECF PLEN 2012-02 that the	Not applicable to MS
Commission adopts the updated "Guidelines for an improved analysis of the balance between fishing capacity and fishing opportunities" and distribute them to MS.	
5.3. STECF EWG 12-12: Evaluation of fishing effort management in EU waters	
<ul> <li>-part2</li> <li>In addition to all of the foregoing evaluation work, STECF has the generic task of reviewing the DCF data call in 2012 to support fishing effort regime evaluations.</li> <li>STECF has two technical recommendations to DG MARE regarding the forthcoming DCF data call 2013 to support fishing effort regime evaluations as compared to the one issued in 2012.</li> </ul>	
First recommendation STECF notes that the DCF data call in 2012 to support fishing effort regime evaluations is not fully consistent with the ToR. Thus, the EWG could not fully address the tasks for the Baltic regime, i.e. to assess the fishing activity measured in days absent from port (according to definitions adopted in R(EC) No 1098/2007). STECF recommends that in the Effort Data Call for 2013, the Table D should include an additional fishing effort parameter called "fishing activity" in units of days. The additional parameter shall be specific by country, year, vessel-length, area (A or B) and gear (regulated=REGGEAR or un-regulated=NONGEAR).	Not applicable to MS
Second recommendation STECF EWG 12-12 notes that FDF has been implemented for sole in the Western Channel in 2012 (Council Reg N 43/2012, EU TAC and Quota regulation for 2012). STECF EWG 12-12 recommends to DG MARE that, if catches and effort under FDF in the Western Channel are to be analysed in 2013, the respective DCF fishing effort data call shall consider an additional specific code in Appendix 6 called "FDFIIC".	
5.5. STECF EWG 12-14: Technical Measures and Selectivity  The discussion held at EWG 12-14 is an important first step in understanding the current deficiencies in technical measures and how to address these deficiencies in developing a new approach to technical measures based on a results based approach with appropriate impact metrics (impact referring to, e.g., F on fished stocks and damage to other ecosystem elements such as seafloor, seabirds). To assist the Commission further it is recommend that the EWG reconvene in quarter 1, 2013 with the following terms of reference:	Not applicable to MS
<ul> <li>a) Identify tactical objectives that potentially could be achieved using technical measures in the context of results-based management.</li> </ul>	
b) Identify appropriate metrics to quantify the progress towards the tactical objectives identified in a).	

- c) Discuss and identify how impact metrics can be monitored and controlled and how the effectiveness of an impact based approach can be evaluated. This should consider required levels of compliance and difficulties associated in achieving these levels.
- d) Explore the need for minimum standards (baseline regulations), focusing on specifications of technical measures, considering there will be a requirement for a transitional phase from the current input based approach towards a full impact based system as well policy objectives not suited to a strict output based approach e.g. MFSD, NATURA 2000.

#### 5.8. STECF EWG 12-16: Assessments of Black Sea stocks

STECF notes the recommendations of the EWG 12-16 with regard to future work and urges the Commission to take then into account in future planning and act accordingly.

Not applicable to MS

# 7.11. Update of STECF advice from July 2012 on tuna fisheries where sharks are associated species

For north Atlantic short-fin make the most recent assessments suggest B>BMSY but they are still regarded as highly uncertain by the ICCAT stock assessment group. Given that the susceptibility analyses (PSA) indicate that north Atlantic short-fin make can be easily overexploited given its life history and low productivity STECF recommends the adoption of a precautionary approach and that the annual catch of the short-fin make shark should not be increased above recent levels (2007- 2010 average) in the Cape Verde FPA area and in the ICCAT region more widely we have higher confidence in the assessment results.

Given (i) the absence of an assessment for short-fin make shark in the IOTC area, (ii) the high vulnerability to the longline fleet indicated by the PSA and (iii) evidence that short-fin make shark may be a target species, STECF recommends the adoption of a precautionary approach, so the annual catch of the short-fin make shark should not increase above recent levels (2007-2010 average) in any FPA areas within the IOTC area until more reliable stock assessment results are available.

Not applicable to MS

STECF recommends that more comprehensive species-specific catch and biological data for sharks are needed to support the assessment of population status, to model the effects of fishing and to model the effects of alternate management options, especially in the Madagascar FPA area. For the Madagascar FPA area, STECF recommends that the recommendations on data collection relating to sharks provided by the IOTC WPEB are followed.

To facilitate data collection and accurate documentation and reporting of catches, STECF recommends that any sharks caught in FPA fisheries should be retained and landed whole (with fins wholly or partly attached to their respective carcass)

#### VIII LIST OF ACRONYMS AND ABBREVIATIONS

AR	Annual Report
EC	European Community
EU	European Union
DCF	Data Collection Framework
GFCM	General Fishery Commission for the Mediterranean
GSA	Geographical Sub Areas
ICCAT	International Commission for the Conservation of Atlantic Tunas
MEDIAS	Pan-Mediterranean pelagic survey
MEDITS	Mediterranean International Trawl Survey
MS	Member State
NP	National Programme
PGMED	Mediterranean Planning Group for Methodological Development
RCM MED&BS	Regional Coordination Meeting for the Mediterranean and Black Sea
RDB	Regional data Base
SGRN SUB	Group on Research Needs
STECF	Scientific, Technical and Economic Committee for Fisheries

#### IX. COMMENTS, SUGGESTIONS AND REFLECTIONS

None

#### X. REFERENCES

- Draper N.R. and H. Smith, 1966. Applied regression analysis. Ed. John Wiley and Sons, N.Y., 407 p.
- Hunter J.R., 1985. Preservation of Northern Anchovy in Formaldehyde Solution. In: Lasker R. (Ed.). An Egg Production Method for Estimating Spawning Biomass of Pelagic Fish: Application to the Northern Anchovy, *Engraulis mordax*. NOAA Technical Rep. NMFS 36: 63-65.
- Hunter J.R. and B. Macewitz, 1985. Measurement of spawning frequency in multiple spawning fishes. In: Lasker R. (Ed.). An Egg Production Method for Estimating Spawning Biomass of Pelagic Fish: Application to the Northern Anchovy, *Engraulis mordax*. NOAA Technical Rep. NMFS 36: 79-93.
- MacLennan D. and E.J. Simmonds, 1992. Fisheries acoustics. Chapman & Hall, London, 325p.
- Somarakis S, Koutsikopoulos C, Machias A, N. Tsimenides, 2002. Applying the Daily Egg Production Method to small stocks in highly heterogeneous seas. Fisheries Research 55: 193-204.

## XI. ANNEXES

ANNEX I: PILOT STUDY FOR THE EEL 2012

# National Program for the collection of fishing data "Pilot study for the Eel 2012"

## **Editors**

1. Dr. Manos Koutrakis (Project coordinator)

Hellenic Agricultural Organization "DEMETER"- Fisheries Research Institute Department of Inland Waters and Lagoons, NeaPeramos, Kavala, GR-64007, Email: manosk@inale.gr

2. Prof. Konstantinos Koutsikopoulos

Department of Biology, University of Patra, Patra.

Email: ckoutsi@upatras.gr

3. Prof. Ioannis Leonardos

Department of Biological Applications and Technologies, University of Ioannina, Ioanina.

Email: ileonard@uoi.gr

**Reporting Period.** The present technical report was completed in February of 2013 and includes data that were gathered during the year of 2012.

**Structure of report.** For the structure of the present report, the proposed structure from the Working Group on Eels, ICES which was also used from all the European countries for the submission of the yearly reports, was used.

### **WORKING GROUPS**

- 1) Institute of Fisheries Research Greek Agricultural Organization «DEMETER»
  - Koutrakis Manos
  - Sapounidis Argirios
  - Arapoglou Fotis
  - Lachouvaris Dimitris
  - Panora Dimitra
- 2) Department of Biology, University of Patra
  - Koutsikopoulos Konstantinos
  - Tzanatos E.
  - Dimitriou N.
  - Iliopoulou N.
  - PapantoniouG.
  - Tsitsikalo A.
  - PetropoulouCh.
  - Spala K.
  - Dimitriou E.
  - Parpoura A.
- 3) Department of Biological Applications and Technologies, University of Ioannina
  - Leonardos Ioannis
  - Oikonomou Anthi
  - Anastasiadou Chryssoula

## **Contents**

1. Today Appellan	20
1. Introduction	36
1.1 General information for Greece.	36
1.2 Organization of the Eel Management Units	37
1.3 Description of the Eel Management Units	37
1.4 Fishing activity	39
1.5 Life cycle of the species <i>A. anguilla</i>	40
2. Time-series data	42
2.1 Landings	42
<ul><li>2.1.1 Glass Eel landings</li><li>2.1.2 Yellow eel landings</li></ul>	42 42
2.1.2.1 Commercial fisheries	42
2.1.2.2 Recreational fisheries	42
2.2 Silver eel landings	42
2.2.1 Commercial fisheries 2.2.1.1 Region of East Macedonia and Thrace	42 43
2.2.1.2 Western Greece	50
2.2.2 Recreational fisheries	55
2.3 Aquaculture units' eel production	55
2.3.1 Supply of glass eels	55
2.3.2 Production 2.4 Stocking	55 56
<u> </u>	
<ul><li>2.4.1 Quantities of glass eels used in stockings</li><li>2.4.2 Catch of eel &lt;12 cm and proportion retained for restocking</li></ul>	56 ng 57
2.5 Processing	57
3. Fishing Effort	58
3.1 Glass eels	58
3.2 Yellow eels	58
3.3 Silver eels	58
4. Catches and landings for year 2012	59
4.1 Glass eels	59
4.2 Yellow eels	59
4.3 Silver eels	59
4.3.1 Prefecture of Eastern Macedonia & Thrace	59
4.3.2 Western Greece	60
4.3.2.1 Messolonghi - Aitoliko Lagoons	60
4.3.2.2 Lagoons of Amvrakikos, Preveza and Lefkada 4.4 Marine fisheries	61 61
	62
5. Catch composition by age and length for 2012	
5.1 Length-frequency distribution	62

5.1.1 Eastern Macedonia and Thrace	62
5.1.2 Western Greece	63
5.1.2.1 Messolonghi - Aitoliko Lagoons	63
5.1.2.2 Lagoons of Amvrakikos, Preveza and Lefkada	64
5.2 Age-frequency distribution	64
5.2.1 Eastern Macedonia and Thrace	64
5.2.2 Western Greece	64
5.2.2.1 Messolonghi - Aitoliko Lagoons	64
5.2.2.2 Lagoons of Amvrakikos, Preveza and Lefkada	65
6. Other biological samplings	66
6.1 Lengths, weights and Growth	66
6.1.1 Eastern Macedonia and Thrace	66
6.1.2 Western Greece	66
6.1.2.1 Messolonghi - Aitoliko Lagoons	66
6.1.2.2 Lagoons of Preveza and Lefkada	67
6.2 Parasites and other diseases	67
6.2.1 Eastern Macedonia and Thrace	67
6.3 Contaminants	68
6.4 Predators	68
7. Standardization and harmonization of methodology	69
8. Other anthropogenic impacts	72
8.1 Dams	72
9. Scientific studies for the restoration of the fish stock	73
10. Overview, conclusions and recommendations	73
11. References	76

#### 1 Introduction

#### **1.1** GENERAL INFORMATION FOR GREECE.

The population of European eel (*Anguilla anguilla* (L.)) has been reduced and the current fishery is considered to be outside the limits of sustainability. Factors contributing to the decline include the fishing activity, and also other anthropogenic interferences (habitat loss, migration barriers, pollution) and physical factors (e.g. cormorants). Further assessment of the eel's biological status requires additional and continuous data (Dekker, 2005).

For this purpose, the eel was included in the regulations for the data collection of the E.U. (Council Regulation 1543/2000 and Commission Regulations 1639/2001, 1581/2004). According to the new EU Regulation 199/08 (Article 3) the monitoring of the commercial and recreational fishery of the eel in inland waters must be included in the national program of each Member State. The estimates must refer to the total production, effort and biological efforts of the landings.

The fishery for European eel in Greece is limited to the capture of adults during their migration to the Atlantic for reproduction. In Western Greece there is limited fishery of yellow eels, as part of the local tradition (influences from Italy) of consuming younger eels, a practice that is not found elsewhere in Greece.

Fishery of glass eels is not performed despite efforts that were made in the past with the purpose to use them in aquaculture units. It has to be mentioned that the fishery of glass eels is prohibited, and requires special permission from the regional authorities. Also there are no scientific data for eel recreational fishing until now.

The majority of eels are caught in the lagoons. Most of the lagoons are found in North Greece (estuarine systems of Evros, Nestos and Lake Vistonis) and in Western Greece (Messolonghi and Amvrakikos lagoons). The regional authorities are responsible for the management of the lagoons, while some belong to the Ministries of Development and Economics and some belong to local municipalities. In any case, the economic exploitation of the lagoons is performed for a certain period of time by fishing cooperatives, which lease the lagoons (in most cases for 10 years). The local fishing cooperatives have the exclusive right to exploit the fishes of the lagoons (Koutrakis *et al.*, 2007).

Eel fishing is usually performed with traditional traps designed to catch the eels alive during their migration period to the sea for reproduction which takes place from September to January every year. Fyke nets are also used in certain lagoons where no permanent traps are installed, or during the rest of the year, outside the period of migration. The fishing cooperatives usually have adequate infrastructures to store the eels alive up to their sale (most of the eels are exported to other European countries, such as Italy and Germany). The total landings of eels must be reported to the local authorities every month, along with the fish catches of the other species that are caught.

Some of the catches are made in the lakes and in river estuaries but there is no eel fishing in the rivers. In the lakes, fishermen use special traps for eels (fyke nets). However, due to the fact that catches have declined significantly during the last decades, this fishing method is nowadays nearly abandoned. Eel fishing in estuaries is practiced mainly by professional fishermen who also use fyke nets. These catches are

usually reported as marine landings, although the fishing is practiced in transitional waters.

The total eel landings in Greece are decreasing continuously, starting from the early 1980's (Zompola *et al.*, 2001). According to data of the Hellenic Statistical Authority, eel landings for the period 2002-2006, mainly originated from aquaculture units (500 t / year) and secondly from fishery, both marine and freshwater (21-24 t / year). However, fish catches from lagoons and estuaries are usually reported as coming from "aquaculture" because these areas are characterized as "areas of extensive or semi-intensive aquaculture" (even though there is no form of interference in the life cycle of the fishes). These catches are estimated to be about 52-85 t for the period 2003-2004. Therefore the total catch for all the areas for the period 2002-2006 ranged from 75 to 110 t / year.

#### 1.2 ORGANIZATION OF THE EEL MANAGEMENT UNITS

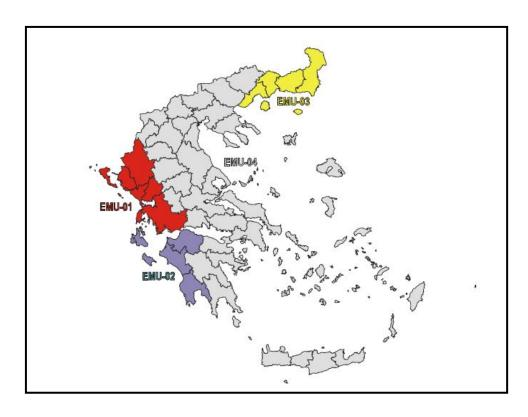
The Hellenic Eel Management Plan defines four Eel Management Units (EMU). Their definition is based on the main climatic characteristics, on the spatial distribution of lagoons, lakes and rivers, on the existing Water Districts (Directive 2000/60/EC), on the distribution of the eel fisheries and on the location of the main authorities involved in water and eel management.

The management measures concerning fishing restrictions and environmental aspects are applied to all EMUs. The nature and scale of the proposed specific actions, like stocking or pilot studies, respect the relative importance of the EMUs.

#### 1.3 DESCRIPTION OF THE EEL MANAGEMENT UNITS

Greece is located close to the easternmost limit of the eel distribution and the country presents an extreme Mediterranean Hydrologic profile very different from the majority of the European countries. The total annual precipitation (about 700 mm) increases from southeast to northwest. 91 rivers have been recorded representing 4268 km, with deltas covering approximately 72,300 ha. The main characteristic of Greek rivers is their torrential flow that is caused by the uneven seasonal rainfall distribution, the mountainous terrain with large slopes, and the erosion of the ground. The total surface of Hellenic lakes is about 85,000 ha (30% are artificial). The total surface of the Hellenic lagoons is estimated to about 35,000 ha. The majority (75%) is located along the western coast.

EMU-01 (7 Prefectures, 3 Regions) is located on the North Western Greece. It comprises 70% of the total Hellenic lagoons surface and 45% of the lakes surface. Despite the considerable decrease of the EMU-01 landings (180 t in mid 1980's, 50 t the recent years), the unit remains the most important eel producer. EMU-02 (5 Prefectures, 2 Regions) is located on the Western Peloponnesus. It comprises 5% of the total Hellenic lagoons surface and 3% of the lakes. The eel landings of this EMU increased since the mid-1980's, contrary to the general pattern and now represents about 40% of the Hellenic lagoon landings (about 40 t). EMU-03 (4 Prefectures, 1 Region) is located on the North Eastern part of the country. It comprises 24% of the total Hellenic lagoons surface and 9% of the lakes surface. The landings dropped from 70 t in early 1980's to less than 10 t. EMU-04 covers the rest of the country, mainly central eastern continental Greece and the islands of the Aegean Sea (35 Prefectures and 8 Regions). The landings of the EMU-04 are almost zero.



**Figure 1.3.1.**Geographical distribution of the Hellenic Eel Management Units (HEMU).

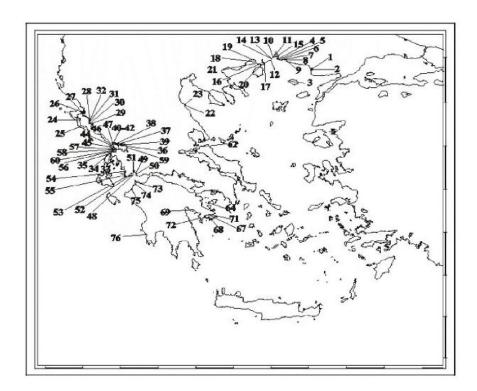


Figure 1.3.2. Geographical distribution of the Greek lagoons.

### **1.4** FISHING ACTIVITY

Fishing in the lagoons is based on the use of fixed barrier traps, which catch fishes during their seasonal or ontogenic offshore migration. Barrier traps (V-shape traps) are passive, fixed gears and are part of the fence installed at the interface between the lagoon and the sea (for more details see Ardizzone *et al.*, 1988). The traps are covered by a nylon or PVC net (mesh size 14 mm). The traditional barrier fish traps used to be wooden installations, consisting of wooden sticks hammered into the lakebed sustaining a net of reeds. Most of these installations were replaced after 1980 with cement installations (modern barrier fish trap) copied from the Italian "vallicultura" capture systems (Figure 1.4.1). The last two years an effort to increase the selectivity of the traps was made in the Mesolonghi-Aitoliko Lagoons (EMU-1, 40% of total surface of the Hellenic lagoons).



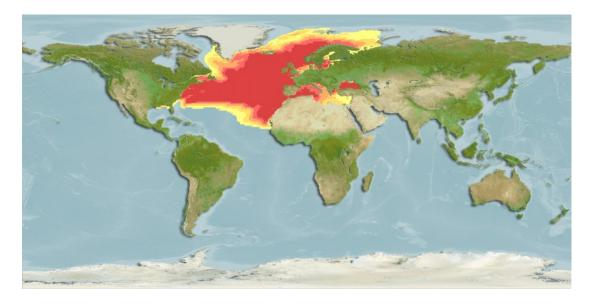
**Figure 1.4.1.**Modern barrier fish traps in the lagoon of Eratino (a) and in the Vassova Lagoon (b).

The exploitation of eel concerns only individuals larger than 30 cm. The law (RD/142/1971) states clearly that fishing and commercialization of eels less than 30 cm is totally prohibited. The bulk of eel landings are provided by the lagoon fisheries. The analysis of the monthly landings of the Messolonghi-Aitoliko lagoons (EMU-01) showed that 92% of the total annual eel catches were recorded between November and January (Katselis *et al.*, 2003).

As the number of barrier traps is constant we can consider that the fishing effort remains stable. The reported catches dropped from 250 t in mid 1980's to 50-70 t in the recent years. Individually operating fishermen around the lagoons and in lakes also catch eels (about 70 t in mid-1980's). Some catches are also reported from coastal areas mainly from static gears used in small scale fisheries (15 t). No official elements on recreational fisheries exist but their production was estimated about 15 t in mid 1980's. Only 20% of the surface of the freshwater ecosystems in which the presence of eel is reported is exploited.

### 1.5 LIFE CYCLE OF THE SPECIES A. ANGUILLA

The European eel (*Anguilla anguilla* L., 1758) is a highly migratory amphihaline species. The geographic distribution (Figure 1.5.1) of *A. anguilla* comprises most of Europe, ranging from Northern Scandinavia to Northern Africa, and from the Eastern Mediterranean region to the Azores Islands.



**Figure 1.5.1.** Map indicating the geographical distribution of the species *Anguilla anguilla* (www.Fishbase.org).

Its life cycle was elucidated in the 1920's by Schmidt. Spawning takes place in the Sargasso Sea, in the Atlantic Ocean. After hatching, leptocephali (small larvae) are probably driven eastwards by the Gulf Stream. The duration of this migration may range from a few months (Lecomte-Finiger, 1994) to a few years (Schmidt, 1925; Kettle and Haines, 2006). On the continental shelf, leptocephali metamorphose into glass eels (small unpigmented eels), which colonize coastal and inland waters of the Atlantic and Mediterranean coasts. Once the glass eels have entered this new environment, they undergo a series of physiological and behavioral changes, develop

pigmentation, and become able to swim actively, thus entering the "elver" stage (small yellow eel). Yellow eels grow and feed in continental waters in this pre-reproductive stage for a variable number of years, ranging from about 3 to 8 years for males and from about 5 to 20 years for females, until they reach maturation size (around 400 mm for males and 600 mm for females). Eels eventually undergo metamorphosis to the silver stage, begin sexual maturation and migrate back to the spawning areas where they complete their maturation processes (van Ginneken et al. 2007), spawn and die. While eels are commonly believed to colonize inland waters, recent analysis shows that a fraction of eels might develop their full life cycle in coastal waters (Tsukamoto, 1998; Daverat et al.; 2006).

#### 2 Time-series data

#### 2.1 LANDINGS

#### 2.1.1 Glass Eel landings

The RD/142/1971 states clearly that fishing and commercialization of eels less than 30 cm is totally prohibited. Thus there is no fishing of glass eels and young yellow eels in Greece so it is not necessary to ensure price control, as required by Article 7(5) of the Regulation No. 1100/2007. Fishing activities targeting individuals less than 30 cm is allowed with a specific authorization only for restocking purposes (RD/142 art. 1/1971).

### 2.1.2 Yellow eel landings

## 2.1.2.1 Commercial fisheries

There are no commercial fisheries for larger 'yellow' eel recruits, and therefore no time series data.

### 2.1.2.2 Recreational fisheries

There are no recreational fisheries for larger 'yellow' eel recruits, and therefore no time series data.

#### 2.2 SILVER EEL LANDINGS

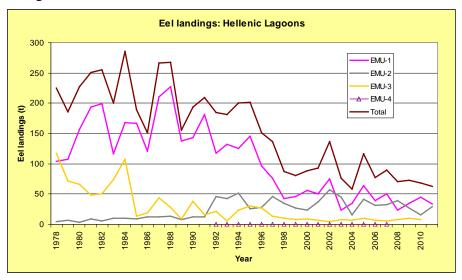
### 2.2.1 Commercial fisheries

More than 80% of the landings are provided by lagoon fisheries. Figure 2.2.1.1 indicates the lagoon landings from the late 1970's. Few data are available before this period but those are limited to specific zones and their quality is doubtful. The figure shows a clear decreasing trend since late 1980's. The EMU-1 (Western Greece) provided the majority of the landings until mid 1990's. The decreasing trends are obvious on the annual lagoon landings of the EMU-01 and EMU-03 after 1990, while the annual lagoon eel landings of the EMU-02 showed a noticeable increase. The mean eel annual production of lagoons of the EMU-01 and EMU-03 decreased from 10 kg/ha during the period before 1980 to 2.4 kg/ha in recent years. On the other hand, the eel annual production of lagoons of the EMU-02 increased from 10 kg/ha during the period before 1985 to 20-25kg/ha during the period after 1990. The origin of this inverse pattern of the EMU-2 is not identified. In any case the total landings decreased considerably despite the fact that the fishing effort was maintained stable at least since the installation of "modern fishing traps" in the 1980's.

In several areas of the EMU-01, individually operating fishermen who do not belong to a particular fishing cooperative, (often from the coast) target eels with catches varying from 200 kg to 1000 kg per period (Koutsikopoulos *et al.*, 2001). The number of those fishermen remains unknown along with their spatial distribution and their

gears. Individually operating fishermen also appear in lagoons, lakes and deltas of EMU-02 but no elements exist on their activity. The same information exists for EMU-03 and finally the few elements for EMU-04 suggest that the intense eel fishing activities in some rivers stopped at the late 1970's as a result of the severe degradation of the corresponding ecosystems.

The so-called independent fishermen that fish inside the Greek lagoons are allowed only in 8.3% of them, using nets and longlines, irrespective of the species caught. The lagoons with legal independent fishing activity are all recorded in EMU-01, representing 50% of the total surface of the Greek lagoons and belong mainly to the most important deltas of Acheloos and Arachthos systems (Figure 1.3.2). The independent eel fishery is carried out using eel traps, fyke nets, lights, spears, longlines and other localized traditional fishing gears. The HEMP proposed the prohibition of fyke net fishing in the lagoons and also spatial and temporal closures for eel fishing in rivers and lakes.



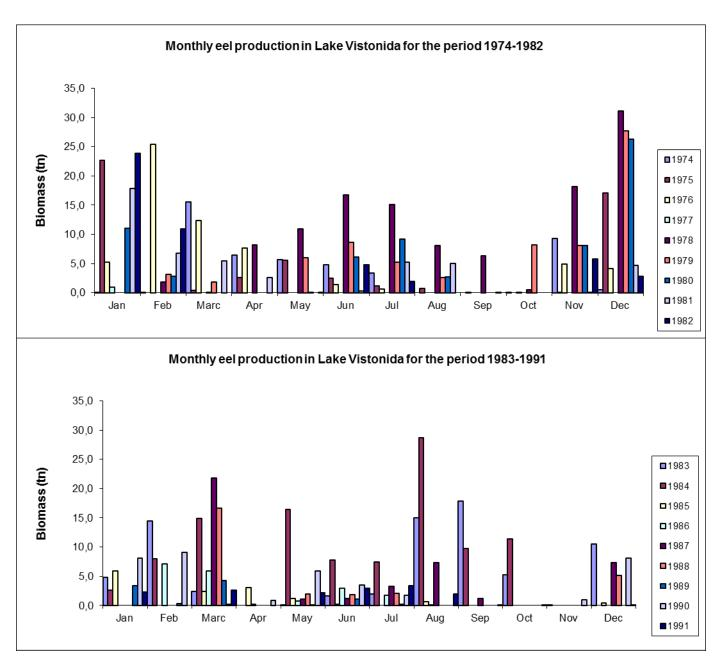
**Figure 2.2.1.1.** Eel landings in the Greek lagoons since the late 1970's until today in total and per Management Unit.

### 2.2.1.1 Region of East Macedonia and Thrace

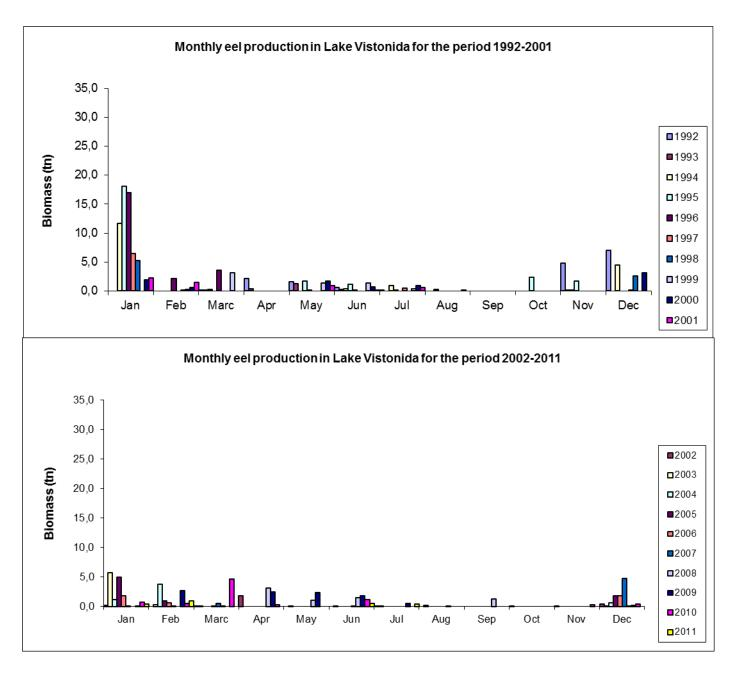
As mentioned earlier, the fishing cooperatives that manage the lagoons in Eastern Macedonia and Thrace are required to submit their monthly productions to the Fisheries Department of the Regional Authority of East Macedonia and Thrace. When gathering data from previous years, the monthly productions from 1974 - 2011 for Lake Vistonida (Figure 2.2.1.1.1 - 2.2.1.1.3) were found, while for other cooperatives, such as those found in Nestos Delta, Komotini and Evros the total annual eel production (Figure 2.2.1.1.4 and 2.2.1.1.5 for Nestos, 2.2.1.1.6 to 2.2.1.1.7 for Komotini and Evros) were gathered.

 Table 2.2.1.1.1. Pivot Table of annual eel production in the Region of East Macedonia and Thrace.

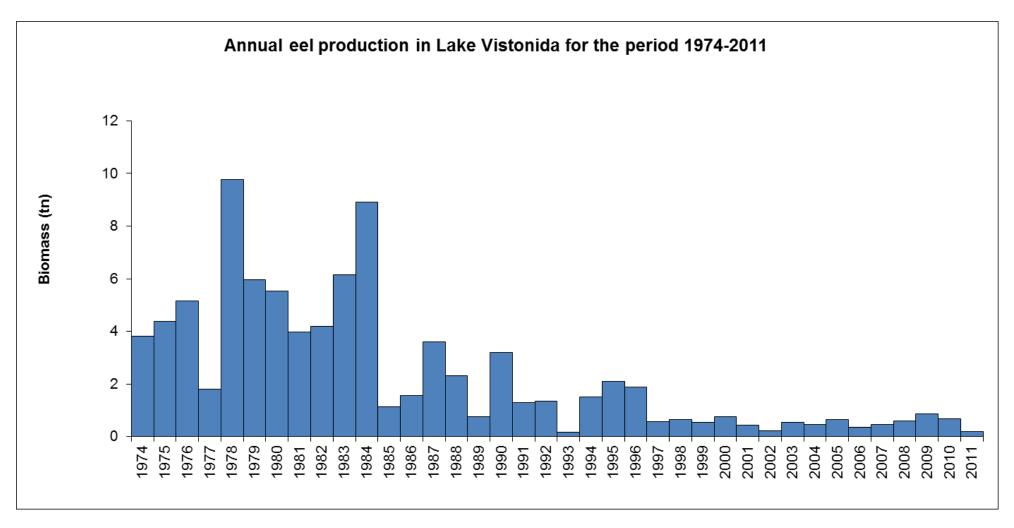
	Fishing							
	cooperative of							
	Vistonida	Lafri-Lafrouda	Erasmio	Nestos	Fanari	Mesi	Maronia	Evros Delta
Year	Production (tn)							
1974	45,52							
1975	52,58							
1976	61,77							
1977	21,59							
1978	117,11							
1979	71,50							
1980	66,28							
1981	47,91							
1982	50,26	0,06			0,21	595,00	9,82	
1983	73,95	0,05			1,10	1098,20	5,98	
1984	107,04				0,08	86,00	7,72	
1985	13,76		0,82		0,44	510,00	5,44	
1986	18,79	0,24	0,94		0,90	972,00	6,90	
1987	43,18	0,01			0,29	290,00	1,81	
1988	27,79				0,53	650,50	8,24	
1989	9,30		0,04		0,34	369,50	3,91	
1990	38,55	0,02	0,03		0,39	511,00	5,21	
1991	15,76	0,01				8,00	2,43	
1992	16,28		0,03		0,29	350,00	3,26	
1993	2,09				0,26	305,00	0,48	
1994	18,07						2,12	
1995	25,27			4,37			3,82	
1996	22,80		0,25	1,65		3,00	3,46	
1997	7,02			2,34			2,17	
1998	7,77		0,05	2,04			1,84	3,64
1999	6,47			1,40				2,89
2000	9,22		0,01	0,03			0,18	
2001	5,20			0,61			0,04	1,59
2002	2,55						0,01	3,62
2003	6,73	0,002					0,20	2,38
2004	5,62			0,23			0,54	1,11
2005	7,90			0,55			0,62	2,41
2006	4,37			0,11	0,02	17,00	0,43	1,48
2007	5,60			0,07	0,02	20,00		2,99
2008	7,25			0,09	•	•	0,32	1,90
2009	10,32	0,003		0,13			0,07	1,60
2010	8,16			-				0,22
2011	2,40							0,12



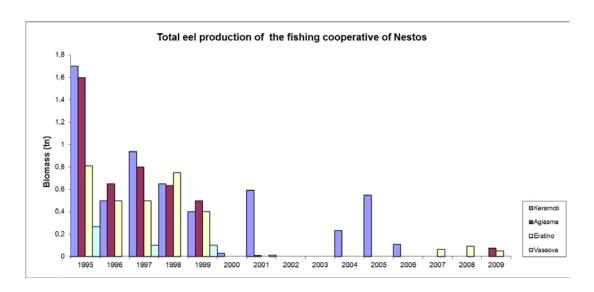
**Figure 2.2.1.1.1.** Monthly production of eels in Lake Vistonida for the years 1974-1991.



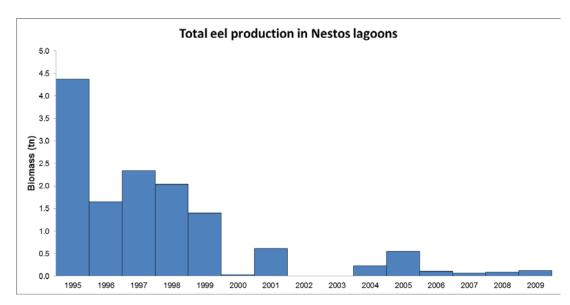
**Figure 2.2.1.1.2.** Monthly production of eels in Lake Vistonida for the years 1992-2011.



**Figure 2.2.1.1.3.** Annual production for the same period as reported by the fishing cooperative of Lake Vistonida.



**Figure 2.2.1.1.4.** Annual production of eels per lagoon (Keramoti, Agiasma, Erateino and Vassova) for the years 1995-2009 as declared by the fishing cooperative.



**Figure 2.2.1.1.5.**Annual production of eels per lagoon (Keramoti, Agiasma, Erateino and Vassova) for the years 1995-2009 as declared by the fishing cooperative.

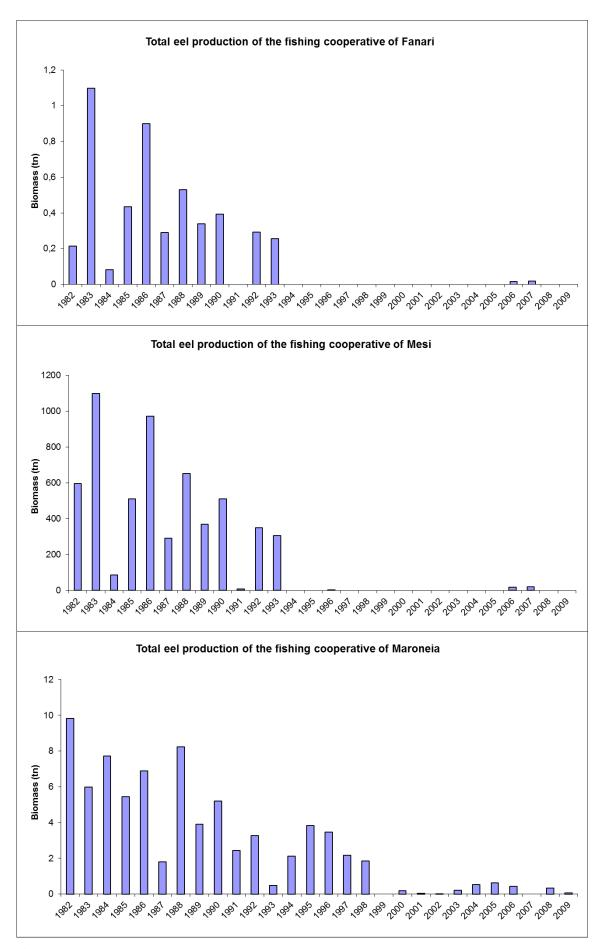


Figure 2.2.1.1.6. Annual eel production of Rhodopi's fishing cooperatives.

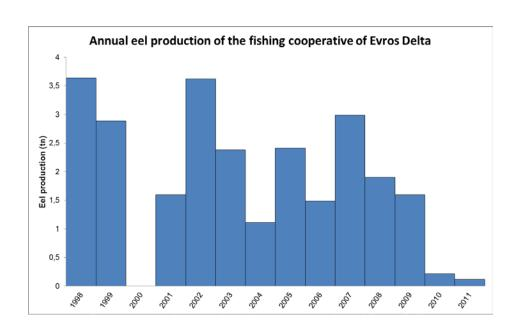
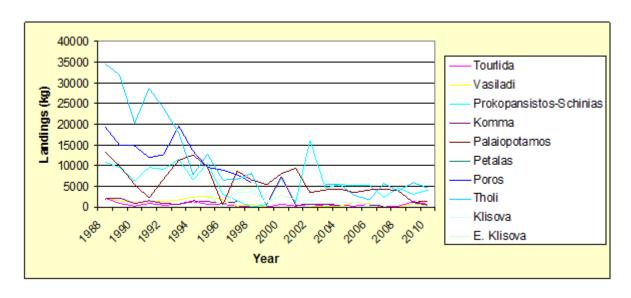


Figure 2.2.1.1.7. Annual eel production of Evros Delta fishing cooperatives.

## 2.2.1.2 Western Greece

### 2.2.1.2.1 Messolonghi - Aitoliko Lagoons



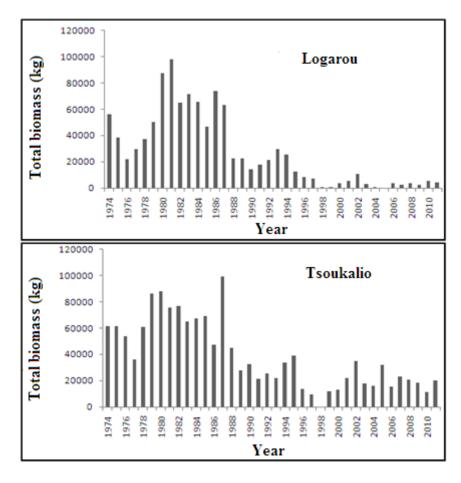
**Figure 2.2.1.2.1.1.** Annual eel production of Messolonghi - Aitoliko Lagoons. From the above diagram it is obvious a simultaneous decline of eel production in the most productive lagoons (Figure 2.2.1.2.1.1).

# 2.2.1.2.2 Lagoons of Amvrakikos, Preveza and Lefkada

Table 2.2.1.2.2.1 and Figure 2.2.1.2.2.1 show the annual eel production (in Kg) of Logarou and Tsoukalio lagoons for the time period from 1974 to 2001.

**Figure 2.2.1.2.2.1.** Annual eel production of Logarou and Tsoukalio lagoons from 1974 to 2001.

▼7	1974 to 2001.	
Year	Total Biomass (kg)	
	Logarou	Tsoukalio
1974	56.023	61.313
1975	38.547	61.730
1976	21.997	53.533
1977	29.405	36.080
1978	37.400	60.851
1979	49.869	86.222
1980	87.412	87.991
1981	98.296	75.973
1982	65.218	76.591
1983	71.368	65.317
1984	65.829	67.123
1985	46.850	69.011
1986	73.749	47.415
1987	63.211	99.351
1988	22.270	45.021
1989	22.286	28.101
1990	14.158	32.742
1991	17.500	21.302
1992	21.198	25.326
1993	29.717	22.014
1994	25.337	33.943
1995	12.110	39.248
1996	8.251	13.856
1997	6.708	9.369
1998	449	55
1999	619	11.872
2000	3.300	13.120
2001	5.300	21.800

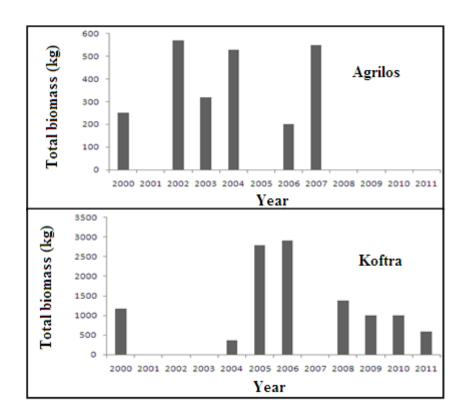


**Figure 2.2.1.2.2.1.** Annual eel production of Logarou and Tsoukalio lagoons from 1974 to 2001.

For the two smaller lagoons Agrilos and Koftra, the total annual biomass is showed in Table 2.2.1.2.2.2 and Figure 2.2.1.2.2.2.

**Table 2.2.1.2.2.** Annual eel production in Agrilos and Koftra lagoons from 2000 to 2011.

<b>Total Biomass</b>	(Kg)	
Agrilos	Koftra	
250	1.180	
570		
320		
530	370	
	2.800	
200	2.920	
550		
	1.375	
	1.000	
	1.000	
	580	
	Agrilos 250 570 320 530 200	250 1.180  570 320 530 370 2.800 2.920 550  1.375 1.000 1.000



**Figure 2.2.1.2.2.** Annual eel production in Agrilos and Koftra lagoons from 2000 to 2011.

Table 2.2.1.2.2.3 and Figure 2.2.1.2.2.3 show the annual eel captures in Kg in Lefkada Island from 1997 to 2011.

Table 2.2.1.2.2.3. Annual eel captures in Kg in Lefkada Island from 1997 to 2011.

Year	Total Biomass (Kg)
1997	7.380
1998	2.150
1999	3.675
2000	3.720
2001	2.269
2002	2.464
2003	2.560
2004	1.340
2005	1.930
2006	941
2007	2.101
2008	2.930
2009	2.020
2010	1.368
2011	1.380

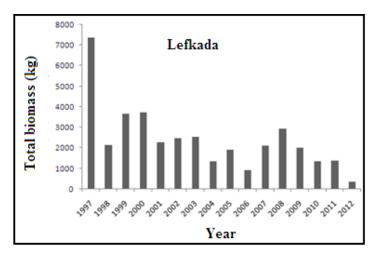
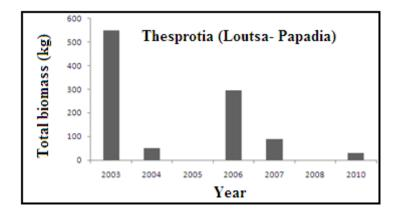


Figure 2.2.1.2.2.3. Annual eel captures in Kg in Lefkada Island from 1997 to 2012.

The information attained from the Thesprotia region concerns the mature individuals from Loutsa-Papadia lagoon and are given in Table 2.2.1.2.2.4 and Figure 2.2.1.2.2.4. After personal communication, for the time period from 1980 to1986 the fish stocks of *A. anguilla* for the regions of Richos, Vatatsa and Kalaga have shown a declining trend.

**Table 2.2.1.2.2.4.** Annual eel captures in Kg from Thesprotia region (Loutsa-Papadia) from 2003 to 2011.

Year	Total Biomass (Kg)
2003	550
2004	50
2005	0
2006	296
2007	90
2008	0
2010	30
2011	1.380



**Figure 2.2.1.2.2.4.** Annual eel captures in Kg from Thesprotia region (Loutsa-Papadia) from 2003 to 2011.

#### 2.2.2 Recreational fisheries

There are no quantitative data available for recreational fishing for eel in Greece. Some scarce, disperse and rather qualitative information on this activity exists. Recreational eel fishing occurs on a local basis and is seasonal. It is more frequent in lakes and coastal lagoons, but no information on the level of catches exist. Expert estimates presented in the Hellenic Eel Management Plan (HEMP) suggest that recreational fishing varied between 3% and 5% of the total catches over the period 1980-2010. Moreover, the HEMP suggested the prohibition of recreational eel fishing. Due to administrative reasons the enforcement of this measure was delayed, but in the Mesolonghi-Aitoliko lagoons (representing 40% of total Hellenic lagoons surface) and in the river deltas and lakes, recreational eel fishing was prohibited in 2012 by decision of the Regional Council of the Western Greece Region, while there is consideration on continuing the ban from 2013 onwards.

### 2.3 AQUACULTURE UNITS' EEL PRODUCTION

### 2.3.1 Supply of glass eels

There are very few eel aquaculture units in Greece, as eel consumption is very limited. The majority of the production is exported to other European countries or is used for enrichments. The glass eels used by the farms are mostly imported from the United Kingdom.

#### 2.3.2 Production

Eel aquaculture in Greece has been developed from the late 1980's (Fig. 2.3.2.1.). Aquaculture production data, which are provided by the Ministry of Rural Development and Food, have shown that until 1997 the mean production reached 166 tons (123.9 SD), whereas afterwards there was a three-fold increase (mean production 538 tons, 109.6 SD). The market size is larger than 130 g (up to 220 g) however it is variable, in accordance with market demands. Hellenic farmers are supplied glass eels or elvers mainly from the Great Britain and/or France. During the period from 2002 to 2007 an approximate number of  $17x10^6$  elver individuals has been imported to the Greek eel farming (source: MRDF).

In the context of the EMP, the supply of farms with elvers fished in specific ecosystems of the country can be examined. The main idea is to collect elvers in high natural mortality ecosystems and rear them. A part of the produced eels in a healthy condition will be used to enhance specific ecosystems (linked to the sea).

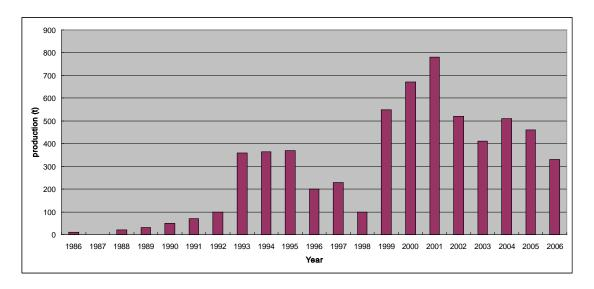


Figure 2.3.2.1. Production of eels in aquaculture units in Greece

#### 2.4 STOCKING

### 2.4.1 Quantities of glass eels used in stockings

In the past some scarce, empirical and small scale attempts were undertaken with the aim of improving local fisheries. Glass eel stocking was used in the lake Pamvotida and the Kalama's delta and young reared eels were introduced in the lake Pamvotida and at the area of the estuary of W. Greece rivers (Economidis, 1991 and Economidis et al., 2000). There is no information concerning the number of eels or their characteristics, and no data exists about the results of these experiments. Only one, indirect, reference on eel-restocking was found (Ragias, 1997) suggesting that the introduction of the non-indigenous parasite of the eel swim bladder Anguillicolacrassus in the area of Xanthi (Thrace, EMU3) was probably caused by a release of reared juvenile eels.

The two known stocking actions following the protocols suggested by the HEMP are:

- About 40000 individuals of 100g mean weight provided by a local farm were released in the Mesolonghi-Aitoliko lagoons (EMU 1) in December 2010.
- One stocking action was carried out in 2012 (30th of October) in the Acheron river (EMU -1). It concerned about 40000 individuals having 0.5g mean weight provided by a local eel farm.

Table 2.4.1.1 and Figure 2.4.1.1 show the annual releases of eels in Lake Pamvotis. After Fisheries Directory recordings it is estimated that the annual fishing of eel ranges from 5 to 10 tons with a mean of 7 tons.

**Table 2.4.1.1.** Eel releases in lake Pamvotis per year.

Year	Number of individuals	Origin
2005	60.000	Helpa, Psathotopi, Arta
2006	20.000	Helpa, Psathotopi, Arta
2007	18.640	Preveza
2008	11.000	Preveza
2009	18.320	Preveza
2010	113.500	Mornos, Preveza

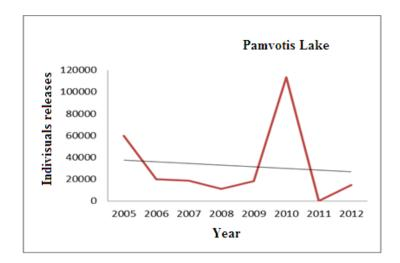


Figure 2.4.1.1. Eel releases in Lake Pamvotis per year.

### 2.4.2 Catch of eel <12 cm and proportion retained for restocking

RD/142/1971clearly mentions that both fishing and the commercial exploitation of eels smaller than 30 cm, is entirely prohibited. Therefore there is no glass eel and young yellow eel fishing in Greece and it is not necessary to ensure price control, as provided by Article 7 (5) of Regulation No 1100/2007. Fishing activities targeting individuals smaller than 30 cm are allowed by special authorization only for restocking purposes (RD/142, Article 1/1971).

#### 2.5 PROCESSING

In Greece, there are six companies in total which are involved in processing eel catches. Two of these companies import eels from abroad, while the rest either have their own eel breeding infrastructures, or they are supplied by aquaculture units and lagoons. The total value of the catches processed by these companies in 2011 amounts to 944,392 €which corresponds to 132,623 kg of eels.

Eels imported from countries within the European Union in 2011 had a total weight of 40,465 kg and a value of 266,556 € The 6 companies produced in total 86,483 kg of smoked products, with a total value of 1,169,031 €

### **3** Fishing Effort

#### 3.1 GLASS EELS

As already mentioned, glass eel fishing is prohibited according to RD/142/1971.

### 3.2 YELLOW EELS

RD/142/1971 clearly mentions that both fishing and the commercial exploitation of eels smaller than 30 cm, is entirely prohibited. Therefore there is no glass eel and young yellow eel fishing in Greece.

### 3.3 SILVER EELS

Most of the eels are caught in the lagoons using fixed barrier fish traps. The lagoons are leased and operated by co-operatives of fishermen. Individual fishermen operating around the lagoons and in lakes also catch eels (fishing in rivers and river Deltas is prohibited). Small catches have also been recorded in coastal areas, mainly through the use of static fishing equipment used in coastal fisheries, but some quantities are also fished by trawls and purse seines. Specialists estimate that 70% of the eel catches come from fishing in the lagoons.

The number of the fishing traps in the lagoons remained unchanged in the last 2-3 decades. Therefore the main fishing dynamics and effort can be considered stable.

It is characteristic that fishing dynamics and effort in the Messolonghi-Aitoliko lagoons during 2012 remained stable despite an increase of the mesh size in fishing traps. This took place in an attempt to decrease the discards of this type of fishing. Smaller eels are expected to escape these traps, but there are no quantitative data available.

### 4 Catches and landings for year 2012

#### **4.1** GLASS EELS

As already mentioned there is no glass eel fishing in Greece.

### 4.2 YELLOW EELS

RD/142/1971clearly mentions that both fishing and the commercial exploitation of eels smaller than 30 cm, is entirely prohibited. Therefore there is no glass eel and young yellow eel fishing in Greece.

#### 4.3 SILVER EELS

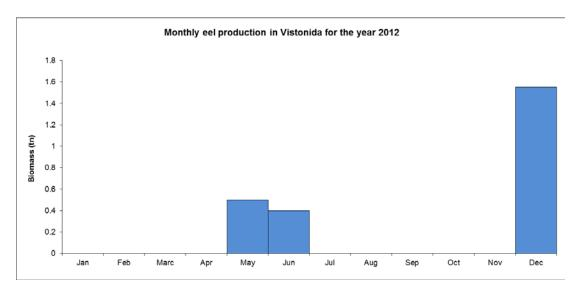
As presented in the paragraph regarding the fishing effort, the vast majority of the catches come from the lagoons with the use of fixed barrier fish traps. It is important to point out the way in which eels are fished and marketed. Eels are fished continuously during their main migration period (November – January) in small daily quantities, and in large quantities when certain meteorological conditions (storms, heavy rain) occur. The eels are kept alive in special cages until sufficient quantities are gathered, and then are sold and usually exported alive to countries in Western Europe. Thus there are no available data of the daily landings, since the landings are recorded every 10 to 20 days.

#### 4.3.1 Prefecture of Eastern Macedonia & Thrace

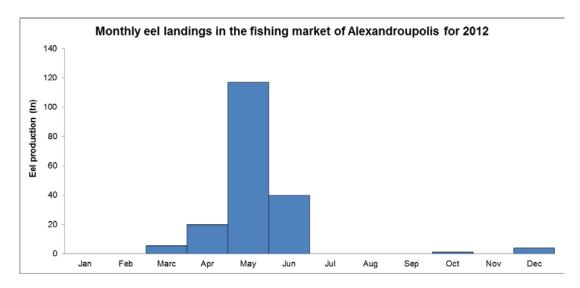
For the year 2012, the quantities of eels declared to the fisheries offices of the regional administration were almost zero, with the exception of the production of Lake Vistonida and Evros Delta. Total eel production in the prefecture of Eastern Macedonia and Thrace was 2.65t. The cooperative of Lake Vistonida declared 2,45t of eels in 2012, a quantity similar to the one declared in 2011 (Figure 4.3.1.1), which amounts to 1.2% of the total production of the cooperative, while the cooperative of Evros for 2012 declared 0.19t (Figure 4.3.1.2). Also in the cooperatives of Lafri – Lafrouda and Mesi, the production was almost zero. In the lagoons of Lafri and Lafrouda, only 3 specimens were caught weighting a total of 2.1kg (Lafrouda lagoon), while in Mesi 12 specimens were caught, weighting a total of 8.1kg (Arogi lagoon).

As regards to the other cooperatives, the cooperatives of the prefecture of Rhodopi (namely that of Fanari and that of Maroneia) declared zero productivity. It has to be noted though, that the cooperative of Maroneia encountered a problem with the facilities, resulting in the loss of the whole production of the year.

Also the eel production of the cooperative of River Nestos Delta for the year 2012 according to the data declared, was zero.



**Figure 4.3.1.1.**Monthly eel production in Lake Vistonida for 2012.




**Figure 4.3.1.2.**Monthly eel landings in the fishing market of Alexandroupolis for 2012.

### 4.3.2 Western Greece

## 4.3.2.1 Messolonghi - Aitoliko Lagoons

The recorded 2012 eel catches in the Mesolonghi-Aitoliko lagoons represent 16,678 kg. The period during which the catches were made is from mid-November to late December (in some cases the first days of January). Both the timing and the quantities of the catches are site-specific.

Figure 4.3.2.1.1 presents the spatiotemporal pattern of the catches.



**Figure 4.3.2.1.1.**Eel catches by Lagoon and date (PT:Petalas, KM: Komma-Schinias, PK: Prokopanistos, PL: Paleopotamos, TH: Tholi, TL: Tourlida, VL: Vasiladi).

The late December and early January catches were released to the open sea (3143 kg, 19% of the total catches of the area) as the HEMP requires. This quantity is lower than the 30% suggested by the HEMP but this is due to the fact that this is the first time the process was carried out, and specific technical and administrative aspects had to be adjusted.

### 4.3.2.2 <u>Lagoons of Amvrakikos, Preveza and Lefkada</u>

The production which has been recorded by the Fishing Cooperative in Lefkada Island for 2012 was 375 kg. For the same year, in the Preveza region lagoons (Mazoma and Tsopeli) the total reached 2.070 tons of eels (Mazoma: 1125 kg and Tsopeli: 945 kg, respectively).

#### **4.4** Marine fisheries

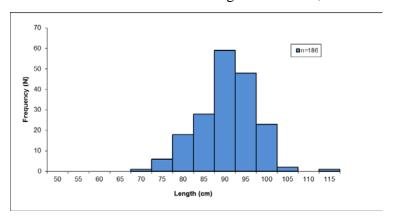
There are no data for marine eel fisheries.

## 5.1 LENGTH-FREQUENCY DISTRIBUTION

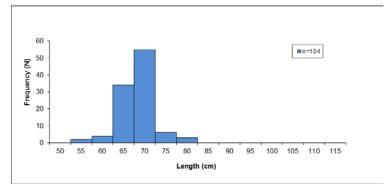
Eels caught in Northern Greece have higher average length than eels caught in other parts of Greece. Moreover, eels caught in Lake Vistonida are longer than those of all the other areas (Figure 7.1.1.1). The mean length was 88.2 cm, with specimens up to 111.0 cm, and the size classes of 90-100cm dominated the length-frequency distribution. In the Nestos Delta lagoons, length classes of 65-75 cm dominate, with a highest length of 76.1 cm, and a mean length of 65.5 cm.

#### 5.1.1 Eastern Macedonia and Thrace

As was mentioned earlier, eels that are caught are kept alive in special cages until sufficient quantities are gathered and sold, so the landings are recorded every 10 to 20 days. Thus, only total biomass of the catches is recorded, while the biometric characteristics of the fishes are not recorded. Therefore very scarce data regarding the morphometric characteristics of the fish catches are available. The length-frequency distribution from the catches originating from Lake Vistonida in December 2012 are presented in Figure 7.1.1.1 while in Figure 7.1.1.2 the length-frequency distribution of specimens collected from the Nestos Delta lagoons in 2008, are shown.



**Figure 7.1.1.1.**Length-frequency distribution of eels from the area of Lake Vistonida for the year 2012.



**Figure 7.1.1.2.**Length-frequency distribution of eels from the area of the Nestos Delta lagoons for the year 2008.

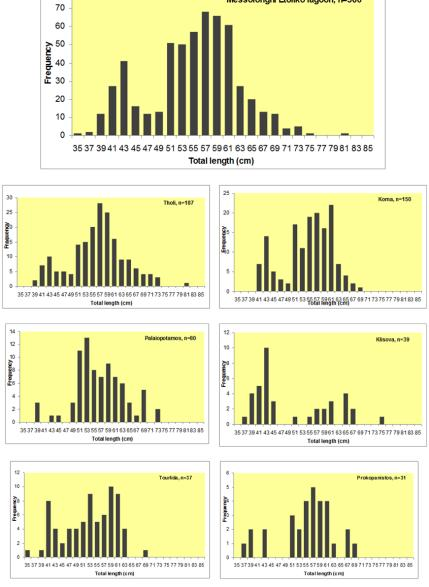
#### 5.1.2 Western Greece

### 5.1.2.1 Messolonghi - Aitoliko Lagoons

It is important to point out that very limited past data on the biometric characteristics of the catches exist. The length-frequency distribution of the total catches from the entire area of the Mesolonghi-Aitoliko lagoons is presented in the following figure (Figure 7.1.2.1.1). The composition of the catches by lagoon is also presented in order to detect possible inter-lagoon differences.

Messolonghi Etoliko lagoon, n=560

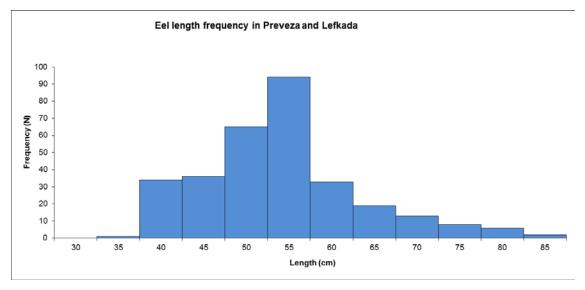
The age classes dominating in the sample were those of 51-62 cm.



**Figure 7.1.2.1.1.**Length composition of eels from the whole area of the Messolonghi-Aitoliko lagoons and length composition of the eels per lagoon for the year 2012.

### 5.1.2.2 <u>Lagoons of Amvrakikos</u>, Preveza and Lefkada

Preveza and Lefkada catchments are characterized by individuals with total body length ranging between 50-60 cm (maximum length 84 cm and mean length 52 cm).



**Figure 7.1.2.2.1.** Body Size frequency of eels in Preveza and Lefkada lagoons for 2012.

### 5.2 AGE-FREQUENCY DISTRIBUTION

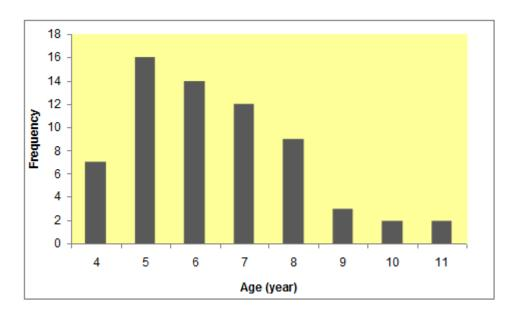
#### 5.2.1 Eastern Macedonia and Thrace

The process of reading the otoliths and determining the age of the eels had not been completed at the time of the preparation of the technical report.

#### 5.2.2 Western Greece

### 5.2.2.1 Messolonghi - Aitoliko Lagoons

The age composition of the same area is presented in Figure 7.2.2.1.1. The majority of the individuals are silver eels. A limited number did not have typical 'silver' characteristics (color, lateral line). The mean age of the catches is estimated at 6.51 years with an important SD= 1.83 which is due to both age reading uncertainties and to the environmental heterogeneity since the environmental features of the different lagoons are site-specific (including the fresh water ecosystems linked to them). The mean age of the silver eel catches is in the range suggested by the HEMP (5 to 10 years) based on geographic and environmental considerations.



**Figure 7.2.2.1.1.**Age composition of the eel samples in the area of Messolonghi and Aitoliko Lagoons for the year 2012.

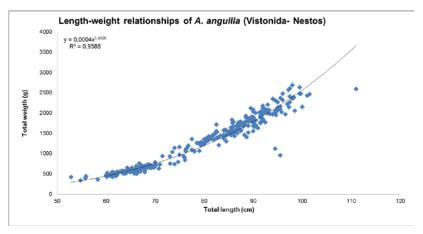
# 5.2.2.2 <u>Lagoons of Amvrakikos, Preveza and Lefkada</u>

The process of reading the otoliths and determining the age of the eels had not been completed at the time of the preparation of the technical report.

### 6.1 LENGTHS, WEIGHTS AND GROWTH

### 6.1.1 Eastern Macedonia and Thrace

The length-weight relationships for the total samples of the lagoons of the Prefecture of Eastern Macedonia and Thrace are presented in the following graph (Figure 8.1.1.1).

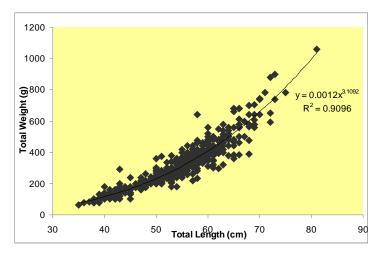


**Figure 8.1.1.1.**Length-weight relationships for the total samples of the lagoons of the Prefecture of Eastern Macedonia and Thrace.

#### 6.1.2 Western Greece

### 6.1.2.1 Messolonghi - Aitoliko Lagoons

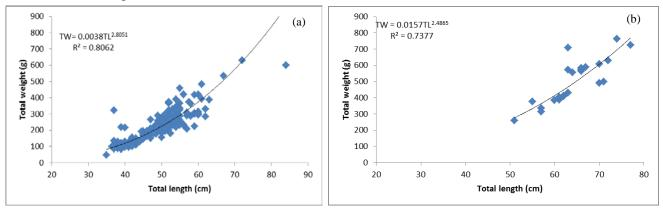
The length-weight relationship for the total sample of the Mesolonghi - Aitoliko samples is presented in the following figure (Figure 8.1.2.1.1).



**Figure 8.1.2.1.1.**Length – Weight relationship of the total sample from the Mesolonghi - Aitoliko lagoons.

### 6.1.2.2 Lagoons of Preveza and Lefkada

Length-weight relationship for eel individuals for Preveza and Lefkada regions are shown in Figure 8.1.2.2.1.



**Figure 8.1.2.2.1.** Length-weight relationships for eel individuals for Preveza (a) and Lefkada (b) regions.

### 6.2 PARASITES AND OTHER DISEASES

#### 6.2.1 Eastern Macedonia and Thrace

During the examination of the samples of eels collected from Lake Vistovida, a large number of parasites was found on 3 eels in a total of 186 samples. These parasites were identified as the parasite *Anguillicoloides crassus*, which mainly affects the swim bladder of the eels (Figure 8.2.1).



**Figure 8.2.1.** Parasite found in the abdomen of an eel. The parasite is visible in the bottom right of the photo, while the main part of the photo shows a cyst, probably created due to the presence of the parasite.

#### 6.3 CONTAMINANTS

No analysis for contaminants was undertaken, and therefore there are no data available for the presence of contaminants affecting eel populations in Greece.

#### 6.4 PREDATORS

There is insufficient information about the presence of predators or about the impacts that their presence could induce to the populations of eels. The only large predator is the Great Cormorant (*Phalacrocorax carbo*), a fish eating bird that consumes about 400-500 g of fish per day.

In Greece the Great Cormorant breeds in at least 4 different regions (Axios and Evros Deltas, in Lake Kerkini and in Lake Prespa), and its population amounts to approximately 4,300 pairs. Their population increases during the winter period (ranging from 12,000 to 22,000 individuals) due to individuals traveling to Greece for wintering from Northern countries. The majority of the travelling birds are distributed in major wetlands (Evros, Porto Lagos, Amvrakikos, Messolonghi).

The great increase of cormorant population caused the concern of many professional and amateur fishermen throughout Europe, who believe that the decrease in populations of certain fish species, especially in fresh waters, is partly caused by cormorant predation. Many European countries researched this issue, and verified that cormorant populations indeed have a negative impact on fish production, especially in lakes and rivers where fishing is practiced intensively. According to studies in Scotland, it is regarded that eel predation by cormorants can amount to 10t per year.

### 7 Standardization and harmonization of methodology

Biological and commercial samplings were conducted during the course of the program.

In particular, as regards the biological sampling, samples of eels were collected and transferred to the labs for further processing. The number of samples taken per region was determined by the directives of SGRN (STECF). The SGRN (STECF) accepted in 2007 the recommendation of Dekker (2005) for eel biological samplings, who in a thorough analysis suggests the collection of 15 samples for every development stage per Management Unit. Thus SGRN (STECF) suggests the collection of 200 specimens per 20t of production. This number corresponds to the minimum number of specimens required for the examination of the external morphometric characteristics. For internal organs (gonads, liver, digestive system, otoliths) and for small productions a sample of 30 specimens is the minimum required. For the measurement of external characteristics, an ichthyometer specially designed for measuring eels (Fig. 9.1) and accuracy of 1 mm, was used. For the measurement of the body weight, a digital precision scale ( $\pm$  0.1 gr) (Fig. 9.2) was used. Also, a precision digital caliper was used ( $\pm$  0.01 mm) was used to measure the eye of the fish (Fig. 9.3). This in an important biometric measurement usually associated with other biological and ecological parameters of the species.



**Figure 9.1.** The ichthyometer used for the measurement of the total length of the eels.



Figure 9.2. Measurement of the Total body weight of an eel, in digital precision scales



Figure 9.3. Measurement of the diameter of the eye of an eel.

Finally, the method of age determination was by otolith reading. The otoliths were removed from each individual through an incision made in the midline of the palate, and after the cerebellum of the fish is uncovered (Figures 9.4, 9.5 and 9.6).

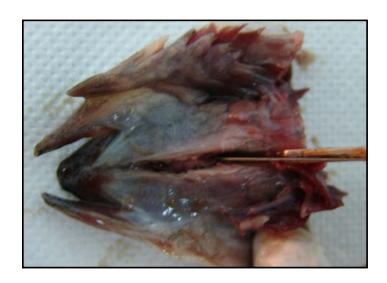


Figure 9.4. Incision in the midline of the palate of an eel



Figure 9.5. Disclosure of brain tissue and otolith position.



Figure 9.6. Otolith removal from each side of the brain, using forceps.

# 8.1 DAMS

The movement of several fish species living in the Nestos river ecosystem including eels is limited by the presence of many barriers. One example is the irrigation dam of Toxotes, about 17 km from the river estuary, and also the 2 hydroelectric plants of the Public Electricity Company.

The irrigation dam of Toxotes was constructed during the period 1960-1966. It is a spillway dam made of concrete with a total length of 280 m, and spillway length of about 240 m. Its height is 4.0 m which allows overflooding of  $Q = 3000 \text{ m}^3 / \text{s}$ , with an overflooding height of H = 2.95 m (data from Paraskevopoulos & Georgiadis, 2001).

The hydroelectric dam of Platanovrisi came into operation in1999. It is located at an altitude of 230.5 m above sea level, while the height difference created by the dam is 95 m (dam height). The artificial lake created covers a total area of 3.25 km<sup>2</sup>. Energy productivity of the units can reach about 248 GWh.

The hydroelectric dam of Thisavros came into operation in1997. It is located at an altitude of 390 m above sea level, while the height difference created by the dam is 175 m (dam height). The artificial lake created covers a total area of 18 km<sup>2</sup>. Energy productivity of the units can reach about 426 GWh.

Based on the above, the probability of a fish overcoming the obstacles during the downstream migration is determined by its ability to overcome, bypass or cross an obstacle as well as from the impacts that this would have to its physiology (health) and its survival. The probability of successful surpassing is therefore the product of the two probabilities (probability of overcoming the obstacle x probability of survival). For downstream migration, a crucial factor is the mortality of the fish caused by their passage through obstacles (Lelievre & Steinbach, 2008). Unfortunately in Greece there are no data or studies on the subject of the mortality (natural or anthropogenic) of eels.

There are also no data or studies regarding the abundance evaluation of the species on specific ecosystems. The GMPE realizes this absence, and thus bases the whole quantification approach on indices deriving from fishing production. The only available reports are reports of presence-absence and their validity (especially for absence) is limited. Consequently the assessment of the barriers will inevitably be based on the physical and technical characteristics in relation to the ecology of the species.

According to Larinier *et al.* (2006) successful escapement rates of eels display heterogeneity depending on the barriers, as not every eel can pass through the turbines of a dam. Also the rate of escapement depends on the presence of facilitation equipment, and on the hydrological conditions prevailing at the time of the migration.

So according to international experience, accessibility through a barrier, and also its impact to eel population depends on:

• The height of the barrier (higher barriers decrease the possibility of successful upstream or downstream migration, and/or increase mortality during transit.

- The distance from the sea (eel abundance decreases further from the coastal zone).
- Altitude (we have higher abundances in lowland areas with an altitude lower than 200 m since there we have lower flows, wider riverbeds, higher temperatures and milder flow fluctuations)
- Last but not least, a crucial factor for the evaluation of barriers is their relative position. The probability of successful surpassing of a series of consecutive barriers is the product of the successful surpassing of each one of them. Both in downstream and upstream migration, the last and the first barriers (towards the sea) are the most important, at least with regards to taking measures for the improvement of fish accessibility through barriers.

The criteria for barrier assessment and evaluation should follow the main objective of the regulation 1100/2007. The regulation aims to increase the numbers of genetically mature eels (silver eels) that migrate to the sea to reproduce and complete their life cycle. The successful downstream migration is therefore a priority. Since the 1970's, many acts in Europe and America have intended to enhance eel populations in inland waters through technical interventions and enrichments. Their main aim was the enrichment of local stock to support fisheries, while their successful migration to the sea during adulthood only concerned researchers to a lesser extent. But nowadays, given the alarming state of eel stocks, migration for reproduction is the main objective. Thus, any evaluation of barriers and ecosystems must be done under this consideration.

The peculiarities of Greek ecosystems lead to the construction of projects "insurmountable" for eels, and renders technical approaches for improving the accessibility through barriers difficult, highly expensive, and of doubtful results. Interventions in lowland ecosystems near the estuaries will be significantly more effective, as suggested in the Greek Management Plan for the Eel.

#### 9 Scientific studies for the restoration of the fish stock.

It is important to point out that there are very scarce data regarding the population dynamics of eel in Greece.

The results of this pilot study and mainly the length-frequency distributions and the age structure of the catches are the first and very important elements that will gradually allow the use of the models that the ICES working groups and also the regulation 1100/2007 suggest for the assessment of fish stocks during the implementation of the management plan.

# 10 Overview, conclusions and recommendations

Under the National program for the fisheries data collection, a pilot study for eels was conducted in 2012. For the purpose of this study, eel populations were monitored in the lagoons of Northern Greece (River Nestos'Delta and Lake Vistonida's lagoons) and in Western Greece (Messolonghi-Aitoliko lagoons, Amvrakikos, Preveza and Lefkada lagoons).

During the monitoring and data collection regarding fisheries and fish stock evaluation, two main categories of actions took place: 1) recording of landings and 2) the collection of biological material and data, which will contribute to the further understanding of the eel stock status in Greece.

Furthermore, historical data on eel fisheries in Greece were collected, the fishing effort was evaluated and other factors and predators were studied.

From the data collected from the three eel Management Units (EMU 1, EMU 2 and EMU 3), a long and steady decline of the fish stock is shown, as is evident from the eel catches declared by the fishing cooperatives that operate in the lagoons. Furthermore, in the area EMU 2, where recreational eel fishing had been observed in the past, now no longer takes place.

At the time of the preparation of the present technical report, the analysis of all the biological data and mainly the determination of the age of the samples had not been completed. The process of preparing and "reading" the otoliths is a fairly difficult process that requires careful handling because of the friability of the otoliths.

The pilot program contributed to the standardization and harmonization of the methodology between the elaborating groups according to the international literature and the standards set by the European Working Group for Eels (WGEEL).

For future monitoring of eel stocks in Greece under the National fisheries data collection program, it is proposed:

# 1. Recording of landings

- 1.1 Recording of landing in each lagoon, as mentioned previously. The aim is to record total fishing production which will be expressed in kilograms per hectare of the lagoon (kg/ha).
- 1.2 Furthermore in regular intervals (e.g. 15 days), in situ recording of total length (TL) and total weight ( $W_{total}$ ) for a sample of 50-100 eels will be conducted. The aim is by the end of the year to gather data on the temporal distribution of lengths in eel catches per area for a total sample of 400 individuals.
- 1.3 Data on the productions of eel aquaculture units for each area.

# 2. Biological sampling

For the purposes of the biological sampling, eels from each cooperative will be collected (about 100 eels per system). The samples will be taken to the lab were measurements of the following will be kept.

- 2.1 total length,
- 2.2 total weight,
- 2.3 sex (when possible),
- 2.4 eye diameter,
- 2.5 parasite recording and identification and
- 2.6 lastly the otoliths will be kept in order to determine the age of the samples.

In order to complete the above actions of monitoring and recording the eel populations, the same organizations that participated in the implementation of the pilot program in 2012 will participate. In particular:

- 1. the Hellenic Agricultural Organization "Demeter" Fisheries Research Institute, in the area of Northern Greece (Scientific responsible. Dr Manos Koutrakis),
- 2. the Department of Biology of the University of Patra, in the area of Messolonghi and Aitoliko (Scientific responsible. Prof. Konstantinos Koutsikopoulos),
- 3. the Department of Biological Applications and Technologies of the University of Ioannina, in the area of the Amvrakikos gulf (Scientific responsible Prof. Ioannis Leonardos)

# 11 References

Ardizzone G.D., Cataudella S., & Rossi R., 1988. Management of coastal lagoon fisheries and aquaculture in Italy.FAO Fish. Tech. Pap. 293.

Bonhommeau S., Chassot E. &Rivot E., 2008. Fluctuations in European eel (*Anguilla anguilla*) recruitment resulting from environmental changes in the Sargasso Sea. *Fisheries Oceanography*, 17 (1). 33-44

Castonguay M., Hodson P. V., Moriarty C., Drinkwater K. F., Jessop B. M. 1994. Is there a role of ocean environment in American and European eel decline? *Fisheries Oceanography*, 3.197-203.

Daverat F., Limburg K. E., Thibault I., Shiao J. C., Dodson J. J., Caron F. O., Tzeng W. N., Iizuka, Y., Wickstrom H., 2006. Phenotypic plasticity of habitat use by three temperate eel species, *Anguilla anguilla*, *A. japonica* and *A.rostrata*. *Marine Ecology-Progress Series*, 308.231-241.

Dekker W. (ed.) 2005. Report of the Workshop on National Data Collection for the European Eel, SångaSäby (Stockholm, Sweden), 6 – 8 September 2005, 283 pp.

Désaunay Y., Guerault D. 1997. Seasonal and long-term changes in biometrics of eel larvae. a possible relationship between recruitment variation and North Atlantic systems productivity. J. Fish Biol. 51.317-339.

Economidis, P.S., 1991. Checklist of freshwater fishes of Greece.Recent status of threats and protection. Greek Society for the Protection of Nature, Athens, 1-47.

Economidis, P.S., Dimitriou, E., Pagoni, R., Michaloudi, E. &Natsis, L., 2000. Introduced and translocated fish species in the inland waters of Greece. *Fisheries Management and Ecology*, 7.239-250.

ICES 2007.Reports of the ICES/EIFAC Working Group on Eels. ICES C.M

Katselis G., Koutsikopoulos C., Dimitriou E. &Rogdakis Y., 2003. Spatial patterns and temporal trends in the fishery landings of the Messolonghi-Aitoliko lagoon system (western Greek coast). Scientia Marina, 67(4). 501-511.

Kettle A.J. and Haines K. 2006. How does the European eel (*Anguilla anguilla*) retain its population structure during its larval migration across the North Atlantic Ocean? Canadian Journal of Fisheries and Aquatic Sciences. 63. 90-106.

Koutsikopoulos C., Cladas Y., Zompola S., Passas N., Tzanatos E., Vavoulis D., Spinos E., Ramfos A., Georgiadis M. 2001. A database and a recording system for the eel exploitation in Greece.Ministry of Agriculture, O.P. Pesca – measure 12, 75pp. (in Greek).

Koutsikopoulos C., Y. Cladas, G.Katselis, S.Zompola, E. Dimitriou, D.Mitropoulos&A.Chatzispyrou. 2009. Hellenic Eel Management Plan. General Directorate of Fisheries of the Ministry of Rural Development and Food (MRDF, Des.No. 147800), 55pp.

Koutrakis E.T., A. Conides, A.C. Parpoura, E.H. van Ham, G. Katselis and C. Koutsikopoulos, 2007.Lagoon Fisheries' Resources in Hellas. Chapter 6, pp. 223-234. In. Papaconstantinou C., Zenetos A., Vassilopoulou V. & G. Tserpes (eds), State of Hellenic Fisheries. Hellenic Centre for Marine Research, Athens, Greece.

Larinier, M., Courret, D. and Gomes, P. 2006. Guide Technique pour la Conception des Passes « Naturelles » [Technical Guide to the Concept on Nature-LikeFishways]. Rapport GHAAPPERA.06.05-V1, 5.

Lelievre, M. & Steinbach, P. 2008. Etat migratoire de la Sioule. Expertise détaillée de l'axe Sioule et de l'impact des ouvrages sur la circulation des poissons migrateurs. Janvier 2008.

Lecomte-Finiger R.1994. The early life of the European eel.Nature, 370. 424

Paraskevopoulos & Georgiadis, 2001. Pilot study of Nestos as special modified water body. Public Electricity Company, October 2001.

Schmidt J. 1912. Danish researches in the Atlantic and Mediterranean on the life-history of the freshwater-eel (Anguilla vulgaris, Furt.). With notes on other species.Internat. Revue Hydrobiology and Hydrography 5.317-342

Schmidt J. 1925. The breeding places of the eel. Smithsonian Institute Annual Report 1924.279-316.

Tremblay, V., Cossette, C., Dutil, J.-D., Verreault G., and Dumont P. 2011. Assessment of upstream and downstream passability for eel at dams. Can. Tech. Rep. Fish. Aquat. Sci. 2912: pp. x + 73.

Tsukamoto K., Nakai I., Tesch W. V. 1998. Do all freshwater eels migrate? Nature 396 (6712).635-636.

van Ginneken V., Dufour S., Sbaihi M., Balm P., Noorlander K., de Bakker M., Doornbos J., Palstra A., Antonissen E.; Mayer I., van den Thillart G. 2007. Does a 5500-km swim trial stimulate early sexual maturation in the European eel (*Anguilla anguilla* L.)? Comparative Biochemistry and Physiology a-Molecular & Integrative Physiology 147 (4).1095-1103.

Volponi S. 1997. Cormorants wintering in the Po Delta: estimated and possible impact on aquaculture production. Suppl. Ric. Biol.323-332.

Zompola, S., Cladas, Y., Vavoulis, D., Kentrou, A., Pagoni, S., Koutsikopoulos, C., 2001. European eel (*Anguilla anguilla* L.) fisheries production in Greece. Proceedings of the 10th Hellenic Congress of Ichthyologists, 237-240 (in Greek with abstract in English).

# Table II.B.1 - International co-ordination

NP years 2011-2013

AR year 2012

							-	
MS	Expert group	RFMO	Year	Number of stock co-ordinator provided by MS	Years for which a chairperson is provided by MS	MS Participation	Eligible under DCF	Attendance
	1/National co-ordination							
GRE	National co-ordination		2012			X	Yes	No
GRE	National Correspondents Meeting 2012-01		2012			X	Yes	No
	National Correspondents Meeting 2012-02		2012	:		X	Yes	No
	National Correspondents Meeting 2012-03		2012			X	Yes	No
	Planning Group for Economists [PGECON]		2012			X	Yes	No
GRE	Economists workshop - 1 (details TBD after STECF-EWG11-18		2012	:		X	Yes	No
GRE	Economists workshop - 1 (details TBD after STECF-EWG11-18 Economists workshop - 2 (details TBD after STECF-EWG11-18		2012			Χ	Yes	No
	2/ Regional Co-ordination							
GRE	Baltic		2012				Yes	No
GRE	North sea		2012				Yes	No
GRE	North Atlantic		2012				Yes	No
GRE	Mediterranean waters and Black Sea	GFCM	2012			X	Yes	Yes
GRE	Other regions where fisheries are operated by EU vessels		2012				Yes	No
	Regional database steering group meeting - Mediterranean		2012			Χ	Yes	No
GRE	3/ Planning Groups on data collection							
GRE	Planning Group on Commercial Catches, Discards and Biological Sampling [PGCCDBS] Plenary meeting & Planning Group for the Mediterranean [PGMED] Plenary meeting)		2042			X	Vaa	Vaa
GRE	Workshop on Age Reading of horse mackerel, Mediterranean horse		2012			*	Yes	Yes
GRE	mackerel and blue jack mackerel [WKARHOM]		2012			X	Yes	No
	Workshop for maturity staging chairs [WKMATCH]		2012			X	Yes	No
OILL	Workshop on practical implementation of statistical sound catch		2012			^	163	140
GRE	sampling programmes [WKPICS 2]		2012			X	Yes	No
GRE	Workshop on sexual maturity staging of cod, whiting, haddock, saithe and hake [WKMSGAD])		2012			X	Yes	No
	Workshop on sexual maturity staging on elasmobranches [WKMSEL-		; ;					
GRE	2]		2012			X	Yes	No
	Workshop on transverlsal data collection (i.e. common understanding							
	and statistical methodologies to estimate/re-evaluate them, with a							
GRE	special focus on the small-scale fisheries		2012			X	Yes	No
	Workshop on age reading for red mullet (Mullus barbatus) and						.,	
GRE	striped red mullet (Mullus surmuletus) [WKACM2]  Workshop to develop guidelines to convert DCF biological, economic		2012			Χ	Yes	No
GRE	and transversal data to GFCM Task 1		2012			X	Yes	No
OIVL	GFCM		2012			^	1 53	140
	GFCM Meeting of SAC Subcommittee on Economic and Social		<u> </u>			<u> </u>		
GRE	Sciences (SCESS)	GFCM	2012			X	Yes	No
O'\L	GFCM Meeting of SAC Subcommittee on Statistics	O1 01VI	2012			^	1 00	140
GRE	and Information (SCSI)	GFCM	2012			X	Yes	No
GRE	GFCM Meeting of SAC Subcommittee on Stock Assessment (SCSA)	GFCM	2012			X	Yes	No

	GFCM Meeting of SAC Subcommittee on Marine Environment					
GRE	and Ecosystems	GFCM	2012	X	Yes	No
	ICCAT					
	Species Group Meeting	ICCAT	2012	X	Yes	Yes
GRE	2012 Bluefin tuna Eastern Atlantic and Mediterranean	ICCAT	2012	X	Yes	No
	2012 Meeting of the Standing Committee on Research and				•	
GRE	statistics	ICCAT	2012	X	Yes	Yes
	4/ Planning Croups on our row at any /to be completed by				<u> </u>	
	4/ Planning Groups on surveys at sea (to be completed by Commission					
	The Working Group on Integrating Surveys for the Ecosystem	<u> </u>				
	Approach (WGISUR),		2012	X	Yes	No
GKL	Working Group on Fisheries Acoustics, Science and Technology	:	2012	 ^	162	INO
CDE	(WGFAST)		2012	X	Yes	No
GKL	Study Group on Standards in Ichthyoplankton Surveys (SGSIPS)		2012	 ^	162	INO
GRE	Study Group on Standards in ichthyopiankton Surveys (3631F3)		2012	X	Yes	No
	Working Group on Improving use of Survey Data for Assessment		2012	 ^	162	INU
	and Advice (WGISDAA).	į	2012	X	Yes	No
GKE	Coordination meeting for MEDITS (Mediterranean Demersal		2012	 ^	162	INO
CDE	Trawl Surveys) Working Group		2012	X	Yes	Yes
GKE	Coordination meeting for MEDIAS (Pan Mediterranean Survey		2012	 ^	162	162
GRE	for Small Pelagics)		2012	X	Yes	Yes
OILL	ioi dinairi ciagics)		2012		103	103
	5/ Stock Assessment Working Groups			 		
	Working Group on Southern Horse Mackerel, Anchovy and Sardine	······································				
GRE	[WGHANSA]	ICES	2012	X	Yes	No
	Working Group on the Biology and Assessment of Deep-Sea					
	Fisheries Resources [WGDEEP]	ICES	2012	X	Yes	No
	Joint EIFAC/ICES Working Group on Eels [WGEEL]	ICES	2012	X	Yes	Yes
	Working Group on Elasmobranch Fishes [WGEF]	ICES	2012	X	Yes	No
	Working Group on Recreational Fisheries Surveys [WGRFS]	ICES	2012	X	Yes	No
	Working Group on the Ecosystem Effects of Fishing Activities				:	
	[WGECO]	ICES	2012	X	Yes	No
	Study Group on Practical Implementation of Discard Sampling Plans	i			:	
	[SGPIDS]	ICES	2012	X	Yes	No
	Benchmark Workshop on Flatfish Species [WKFLAT]	ICES	2012	X	Yes	No
	Working group on stock assessment of small pelagics in the	· · · · · · · · · · · · · · · · · · ·			÷	
GRE	Mediterranean	ICES	2012	X	Yes	No
	Working group on stock assessment of demersal species in the				*	
GRE	Mediterranean	ICES	2012	X	Yes	No
					:	

Table III	A.1 Ë General description of the fis	hing sector					NP years	2011-2013
							TR year	2012
				Targ	et assemblages	or species asser	mblages	
MS	Region	Sub-area	Demersal (a)	Pelagic (a)	Industrial (b)	Deep-water (a)	Tuna and tuna-like	Other highly migratory
	Baltic Sea	ICES areas III b-d					$\times$	$\bigvee$
	North Sea and Eastern Arctic	ICES Sub-areas I, II, IIIa, IV and VIId						
	North Atlantic	ICES Sub-areas V, XIV (excl. VIId), and NAFO area						
GRE	Mediterranean Sea and Black Sea	All geographical sub-areas	Yes	Yes	No	No	Yes	No
		Central East Atlantic						
		Antarctic						
	Other regions where fisheries are operated by EU vessels and managed by RFMOs	Central West Atlantic						
	g,	Indian Ocean						
		Pacific Ocean						

(a) Including fish, crustaceans and molluscs

(b) Fisheries targeting species for the production of fish meal, fish oil, etc.

Table III.B.1 - Population segments for collection of economic data

NP years 2011- 2013

											AR Year	2012	
MS	Supra region	Fleet segment ( a)	Length class	Reference year	Target population no. (b)  N	Frame population no.  F	Planned sample no. (b)		Type of data collection scheme (c)	Achieved Sample no.	Achieved Sample rate	Achieved Sample no. / Planned sampled no.	National name of the survey (d)
GRE	Mediterranean Sea and Black Sea	Active gears - Demersal trawlers	12-< 18 m	2011	8	8	5	63	В	0			
GRE	Mediterranean Sea and Black Sea	Active gears - Demersal trawlers	18-< 24 m	2011	136	136	45	33	В	0			
GRE	Mediterranean Sea and Black Sea	Active gears - Demersal trawlers	24-< 40 m	2011	186	186	60	32	В	0			
GRE	Mediterranean Sea and Black Sea	Active gears - Purse seiners	6-< 12 m	2011	8	8	5	63	В	0			
GRE	Mediterranean Sea and Black Sea	Active gears - Purse seiners	12-< 18 m	2011	132	132	46	35	В	0			
GRE	Mediterranean Sea and Black Sea	Active gears - Purse seiners	18-< 24 m	2011	135	135	44	33	В	0			
GRE	Mediterranean Sea and Black Sea	Active gears - Purse seiners	24-< 40 m	2011	21	21	11	52	В	0			
GRE	Mediterranean Sea and Black Sea	Passive gears: Vessel using passive gears (hooks, pots/traps, fixed netters)	0-< 6 m	2011	6666	6666	500	8	В	0			
GRE	Mediterranean Sea and Black Sea	Passive gears: Vessel using passive gears (hooks, pots/traps, fixed netters)	6-< 12 m	2011	9518	9518	503	5	В	0			
GRE	Mediterranean Sea and Black Sea	Passive gears: Vessel using passive gears (hooks, pots/traps, fixed netters)	12-< 18 m	2011	359	359	120	33	В	0			
GRE	Mediterranean Sea and Black Sea	Passive gears: Vessel using passive gears (hooks, pots/traps, fixed netters)	18-< 24 m	2011	14	14	8	57	В	0			
GRE	Mediterranean Sea and Black Sea	Vessel using other active gears: Shore seines	0-< 6 m	2011	4	4	3	75	В	0			
GRE	Mediterranean Sea and Black Sea	Vessel using other active gears: Shore seines	6-< 12 m	2011	309	309	95	31	В	0			
GRE	Mediterranean Sea and Black Sea	Vessel using other active gears: Shore seines	12-< 18 m	2011	49	49	25	51	В	0			
GRE	Mediterranean Sea and Black Sea	Vessel using other active gears: Shore seines	18-< 24 m	2011	0	0	0						

<sup>(</sup>a) put an asterisk in the case the segment has been clustered with other segment(s)

<sup>(</sup>b) planned sample can be modified based on updated information on the total population (fleet register)

<sup>(</sup>c) A - Census; B - Probability Sample Survey; C - Non-Probability Sample Survey

<sup>(</sup>d) name of the survey as reported in the NP if applicable. Not mandatory

Table	III.B.2 - Economic Clustering of fleet segme	ents					NP years	
							AR Year	
MS	Supra region	Reference year	Name of the clustered fleet segments	Total number of vessels in the cluster from the most recent information	Total number of vessels in the cluster by the 1 <sup>st</sup> of January of the sampling year	Fleet segments which have been clustered	Number of vessels in the segment from the most recent information	Number of vessels in the segment by the 1 st of January of the sampling year
					- 1 -			
			lot af	11.00	hie			
			4 - 4	MICA	Nin			
			14 20	Miles			ļ	
			10f al				1 1 1	
		•				}	; }	
						ļ	<del> </del>	
						ļ	-	
							}	
				}		<u> </u>	<u> </u>	<del></del>
}						i !	j !	{
	·		<u></u>		<u> </u>	;	; ,	
							; }	
					\	i	<u> </u>	<u> </u>
	!			٠		;	`L	<u>ئ</u> ــــــــــــــــــــــــــــــــــــ

Table III.B.3 - Economic Data collection strategy

Fleet segmen	.   =				2011-2013
				AR Year	2012
classes (b)		Achieved sample rate	Response rate	CV	Other variability indicators (
·	В	0%			
	В	0%			
	В	0%			
	В	0%			
	В	0%			
	В	0%			
	В	0%			
	В	0%			
	В	0%			
	В	0%			
	В	0%			
	В	0%			
	В	0%			
	В	0%			
	В	0%			
	В	0%			
	В	0%			
	A	0%			
	A	0%			
	A	0%			
	Δ				
	Δ				
	R				
	B				
	B				
	B				
	8				+
		076			1
					+
		E   E   E   E   E   E   E   E   E   E	B 0% B 0% A 0% A 0%	B 0 0% 0% 0% 0% 0% 0% 0% 0% 0% 0% 0% 0% 0	B 0% B 0% A 0% A 0% A 0% A 0% A 0% A 0% B 0%

(a) capital value (apart from the value of quota and other fishing rights), capital costs and transversal variables should not be reported in this table. Transversal variables have to be reported only in table III.F.1.

(b) MS should specify the segments for which a specific sampling strategy has been used. CV, achieved sample rate and response rate have to be reported for each segment and each variable (c) A - Census; B - Probability Sample Survey; C - Non-Probability Sample Survey; C only reported for each segment and each variable (d) only in case of Non Probability Sampling, measures of variability other than CV could be provided and explained in the text

Table III.	C.1 - List of ide	ntified metiers											NP years	2011-2013
													AR Year	2012
MS	Reference years	Region	Fishing ground	Gear LVL4	Target Assemblage LVL5	Metier LVL6	Effort Days	Total Landings (tonnes)	Total Value (euros)	Selected Effort	Selected Landings	Selected Value	Selected Other (1)	Selected Discards
GRE	2008	Mediterranean Sea and Black sea	GSA 22	PS	Small pelagic fish	PS_SPF_>=14_0_0	38980	44980141	99488575	N	Y	Y	N	N
GRE	2008	Mediterranean Sea and Black sea	GSA 22	OTB	Demersal fish	OTB_DEF_>=40_0_0	50571	21734357	101344426	N	Y	Y	N	N
GRE	2008 2008	Mediterranean Sea and Black sea Mediterranean Sea and Black sea	GSA 22 GSA 22	GNS	Demersal fish	GNS_DEF_>=16_0_0	301246	7219763	38314577 129135667	Y	Y	Y	N N	N N
GRE	2008	Mediterranean Sea and Black sea Mediterranean Sea and Black sea	GSA 22 GSA 22	LLS	Demersal fish Demersal fish	GTR_DEF_>=16_0_0 LLS DEF 0 0 0	1010851 290583	28862984 7235075	67515837	Y	Y	Y	N N	N N
GRE	2008	Mediterranean Sea and Black sea	GSA 22	FPO	Demersal fish	FPO DEF 0 0 0	64318	1830896	10290481	-		-	IN .	14
GRE	2008	Mediterranean Sea and Black sea	GSA 22	SB	Demersal fish	SB SV DEF 0 0 0	24799	3036452	12474793	N	N	N	N	N
GRE	2008	Mediterranean Sea and Black sea	GSA 22	LHP	Finfish	LHP_LHM_FIF_0_0_0	1207	188837	445124	N	N	N	N	N
GRE	2008	Mediterranean Sea and Black sea	GSA 22	LTL	Large pelagic fish	LTL_LPF_0_0_0	44217	809086	4493889	N	N	N	N	N
GRE	2008	Mediterranean Sea and Black sea	GSA 20	GNS	Demersal fish	GNS_DEF_>=16_0_0	183834	4998584	40907120	Y	Y	Y	N	N
GRE	2008	Mediterranean Sea and Black sea	GSA 20	PS	Small pelagic fish	PS_SPF_>=14_0_0	5197	5556209	7660918	N	Y	N	N	N
GRE	2008	Mediterranean Sea and Black sea	GSA 20	GTR	Demersal fish	GTR_DEF_>=16_0_0	408828	11096244	82179377	Y	Y	Y	N	N
GRE	2008	Mediterranean Sea and Black sea	GSA 20	LLS	Demersal fish	LLS_DEF_0_0_0	91684	2254472	25900593	Υ	Y	Υ	N	N
GRE	2008	Mediterranean Sea and Black sea	GSA 20	OTB	Demersal fish	OTB_DEF_>=40_0_0	6753	1763159	19659079	N	Y	Y	N	N
GRE	2008	Mediterranean Sea and Black sea	GSA 20	SB	Demersal fish	SB_SV_DEF_0_0_0	12730	1456047	5346809	N	Y	N	N	N
GRE	2008	Mediterranean Sea and Black sea	GSA 20	LHP	Finfish	LHP_LHM_FIF_0_0_0	8483	805449	1585981	N	N	N	N	N
GRE	2008	Mediterranean Sea and Black sea	GSA 20	LTL	Large pelagic fish	LTL_LPF_0_0_0	5661	124049	1165308	N	N	N	N	N
GRE	2008	Mediterranean Sea and Black sea	GSA 20	FPO	Demersal fish	FPO_DEF_0_0_0	5961	35951	449225	N	N	N	N	N
GRE	2008	Mediterranean Sea and Black sea	GSA 23	GTR	Demersal fish	GTR_DEF_>=16_0_0	44373	1103390	10026248	Y	Y	Y	N	N
GRE	2008	Mediterranean Sea and Black sea	GSA 23	OTB	Demersal fish	OTB_DEF_>=40_0_0	1272	554781	3055697	N	Y	Y	N	N
GRE	2008	Mediterranean Sea and Black sea	GSA 23	PS	Small pelagic fish	PS_SPF_>=14_0_0	1055	580698	2278953	N	Y	N	N	N
GRE	2008	Mediterranean Sea and Black sea	GSA 23	LLS	Demersal fish	LLS_DEF_0_0_0	14588	367052	4725224	Y	Y	Y	N	N
GRE	2008	Mediterranean Sea and Black sea	GSA 23	GNS	Demersal fish	GNS_DEF_>=16_0_0	10513	287088	2475574	Y	Y	Y	N	N
GRE	2008	Mediterranean Sea and Black sea	GSA 23	BS	Demersal fish	SB_SV_DEF_0_0_0	264	35837	158107	N	N	N	N	N
GRE	2008	Mediterranean Sea and Black sea	GSA 23	LHP	Finfish	LHP_LHM_FIF_0_0_0	239	20592	137376	N	N	N	N	N
GRE	2008	Mediterranean Sea and Black sea	All GSAs	LLD	Large pelagic fish	LLD_LPF_0_0_0 (SWO)	10063	2568037	37703083	N	Y	Y	N	N
1	1													

(1) selected for merging with another metier (should have an entry in III\_C\_2) or for other reasons such as targeting sensitive species (should have an entry in III\_C\_3)
Melies not selected for sampling (through ranking, merges, discards or other reasons) should be shaded in grey

able III.C.	2 - Merging	and disagg	regation of	metiers (re-arrangem	ent)			NP years	
MS	Region	Fishing ground	Sampling year	Metiers picked up by ranking system (Table III_C_1 column G)	Is metier merged with other metiers for sampling purposes?	Metiers that will be merged for sampling purposes (Table III_C_1 column G)	Metiers that will be further disaggregated	Name of metier to sample (Table III_C_3 column H)	Agreement at Regional level
							1 1 4		
						applic	SAIR		
							:Ania		
					NO				

Table III.C.3 - Expected sampled trips by metier

																			AR Year	2012
MS	MS participating in sampling	Sampling Year	Region		RFMO	Fishing ground	Gear LVL4	Target Assemblage LVL5	Metier LVL6	Sampling frame codes	Sampling strategy	Sampling scheme	Average total no. of trips in the reference years	Total No. of trips during the Sampling year	Expected no. trips to be sampled at sea by MS	Expected no. trips sampled or shore by MS		Achieved number of trips	Achieved no. trips at sea	Achieved no. trips landings on shore
GRE	GRE	2012	Mediterranean Sea and Black Sea	GFCM		GSA 20	GNS	Demersal fish	GNS_DEF_>=16_0_0	L1	Concurrent-at-market	2	183834	0		96	96	0		
GRE	GRE	2012	Mediterranean Sea and Black Sea	GFCM		GSA 20	PS	Small pelagic fish	PS_SPF_>=14_0_0	L2	Concurrent-at-market	2	5197	0		80	80	0		
GRE	GRE		Mediterranean Sea and Black Sea	GFCM		GSA 20	GTR	Demersal fish	GTR_DEF_>=16_0_0	L_3	Concurrent-at-market	2	408828	0		192	192	0		
GRE	GRE		Mediterranean Sea and Black Sea	GFCM		GSA 20	LLS	Demersal fish	LLS_DEF_0_0_0	L4	Concurrent-at-market	2	91684	0		160	160	0		
GRE	GRE		Mediterranean Sea and Black Sea	GFCM		GSA 20	OTB	Demersal fish	OTB_DEF_>=40_0_0	I_5	Concurrent-at-market	2	6753	0				0		0
GRE	GRE		Mediterranean Sea and Black Sea	ICCAT		GSA 20	LLD		LLD_LPF_0_0_0 (SWO)		Concurrent-at-market	2	1708	0		90	90	0		
	GRE		Mediterranean Sea and Black Sea	GFCM		GSA 20	GNS	Demersal fish	GNS_DEF_>=16_0_0	L1	Concurrent-at-sea	1	183834	0	48		48	0		
GRE	GRE	2012	Mediterranean Sea and Black Sea	GFCM		GSA 20	PS	Small pelagic fish	PS_SPF_>=14_0_0	1_2	Concurrent-at-sea	1	5197	0	80		80	0		
GRE	GRE		Mediterranean Sea and Black Sea	GFCM		GSA 20	GTR	Demersal fish	GTR_DEF_>=16_0_0	I_3	Concurrent-at-sea	1	408828	0	80		80	0		
GRE	GRE		Mediterranean Sea and Black Sea	GFCM		GSA 20	LLS	Demersal fish	LLS_DEF_0_0_0	L_4	Concurrent-at-sea	1	91684	0	60		60	0		
GRE	GRE	2012	Mediterranean Sea and Black Sea	GFCM		GSA 20	OTB	Demersal fish	OTB_DEF_>=40_0_0	1_5	Concurrent-at-sea	1	6753	0	128		128	0		
GRE	GRE		Mediterranean Sea and Black Sea Mediterranean Sea and Black Sea	ICCAT		GSA 20 GSA 22	LLD		LLD_LPF_0_0_0 (SWO) PS_SPF >=14_0_0		Concurrent-at-sea	1	1708 38980	0	10	80	10	0		
GRE	GRE			GFCM			PS	Small pelagic fish			Concurrent-at-market	2				80	80	<u> </u>		1
GRE	GRE GRE		Mediterranean Sea and Black Sea Mediterranean Sea and Black Sea	GFCM GFCM		GSA 22 GSA 22	OTB GNS	Demersal fish Demersal fish	OTB_DEF_>=40_0_0 GNS_DEF_>=16_0_0	A_2 A 3	Concurrent-at-market	2	50571 301246	0		192	192	0		
	GRE			GFCM		GSA 22 GSA 22	GNS		GNS_DEF_>=16_0_0 GTR_DEF_>=16_0_0	A_3 A 4	Concurrent-at-market	2		0		192	192 288	0		
GRE			Mediterranean Sea and Black Sea					Demersal fish			Concurrent-at-market		1010851	0				0		
GRE	GRE		Mediterranean Sea and Black Sea	GFCM		GSA 22	LLS	Demersal fish	LLS_DEF_0_0_0	A_5	Concurrent-at-market	2	290583	0		192	192	0		
GRE	GRE		Mediterranean Sea and Black Sea	GFCM		GSA 22	FPO	Demersal fish	FPO_DEF_0_0_0	A_6	Concurrent-at-market	2	64318			36	36	0		
GRE	GRE		Mediterranean Sea and Black Sea	GFCM		GSA 22	PS	Small pelagic fish	PS_SPF_>=14_0_0	A_1	Concurrent-at-sea	1	38980	0	108		108	0		
GRE	GRE		Mediterranean Sea and Black Sea	GFCM		GSA 22	OTB	Demersal fish	OTB_DEF_>=40_0_0	A_2	Concurrent-at-sea	1	50571	0	190		190	0		
GRE	GRE		Mediterranean Sea and Black Sea	GFCM		GSA 22	GNS	Demersal fish	GNS_DEF_>=16_0_0	A_3	Concurrent-at-sea	1	301246	0	40		40	0	_	1
GRE	GRE		Mediterranean Sea and Black Sea	GFCM		GSA 22	GTR	Demersal fish	GTR_DEF_>=16_0_0	A_4	Concurrent-at-sea	1	1010851	0	216		216	0	0	0
GRE	GRE		Mediterranean Sea and Black Sea	GFCM		GSA 22	LLS	Demersal fish	LLS_DEF_0_0_0	A_5	Concurrent-at-sea	1	290583	0	80		80	0	0	0
GRE	GRE		Mediterranean Sea and Black Sea	GFCM		GSA 22	FPO	Demersal fish	FPO_DEF_0_0_0	A_6	Concurrent-at-sea	1	64318	0	15		15	0	0	0
GRE	GRE		Mediterranean Sea and Black Sea	GFCM		GSA 23	GTR	Demersal fish	GTR_DEF_>=16_0_0	C_1	Concurrent-at-market	2	44373	0		72	72	0	0	0
GRE	GRE		Mediterranean Sea and Black Sea	GFCM		GSA 23	OTB	Demersal fish	OTB_DEF_>=40_0_0	C_2	Concurrent-at-market	2	1272	0				0	0	0
GRE	GRE		Mediterranean Sea and Black Sea	GFCM		GSA 23	PS	Small pelagic fish	PS_SPF_>=14_0_0	C_3	Concurrent-at-market	2	1055	0		48	48	0	0	0
	GRE		Mediterranean Sea and Black Sea	GFCM		GSA 23	LLS	Demersal fish	LLS_DEF_0_0_0	C_5	Concurrent-at-market	2	14588	0		72	72	0	0	0
GRE	GRE		Mediterranean Sea and Black Sea	GFCM		GSA 23	GNS	Demersal fish	GNS_DEF_>=16_0_0	C_6	Concurrent-at-market	2	10513	0		72	72	0	0	0
GRE	GRE		Mediterranean Sea and Black Sea	GFCM		GSA 23	GTR	Demersal fish	GTR_DEF_>=16_0_0	C_1	Concurrent-at-sea	1 1	44373	0	60		60	0	0	0
GRE	GRE	2012	Mediterranean Sea and Black Sea	GFCM		GSA 23	OTB	Demersal fish	OTB_DEF_>=40_0_0	C_2	Concurrent-at-sea	1 1	1272	0	60		60	0	0	0
GRE	GRE	2012	Mediterranean Sea and Black Sea	GFCM		GSA 23	PS	Small pelagic fish	PS_SPF_>=14_0_0	C_3	Concurrent-at-sea	1	1055	0	48		48	0	0	0
GRE	GRE	2012	Mediterranean Sea and Black Sea	GFCM		GSA 23	LLS	Demersal fish	LLS_DEF_0_0_0	C_5	Concurrent-at-sea	1 1	14588	0	48		48	0	0	0
GRE	GRE	2012	Mediterranean Sea and Black Sea	GFCM		GSA 23	GNS	Demersal fish	GNS_DEF_>=16_0_0	C_6	Concurrent-at-sea	1	10513	0	48		48	0	0	0
GRE		0010		10017		BIL95				A7.C4	Concurrent		8355	5575	86	168	254	62	18	44
GKE	ESP-FRA-ITA-MT	2012	Mediterranean Sea and Black Sea	ICCAT		BIL95	LLD	Large pelagic fish	LLD_LPF_0_0_0 SWO	A7,C4	Concurrent	1	8355	5575	86	168	254	62	18	44
-				-									ļ		-					
				_								_								
				_								_								
	-							1		1	ļ		L		l					

NP years 2011-2013

Table III.C.4 - Metier sampling strategy

Table III.	C.4 - Metier s	ampling st	rategy																		NP years	2011-:	
MS	MS participating in sampling	Sampling year	Region	RFMO	Sampling frame code	Sampling frame (fishing activities)	Sampling frame (geographical location)	Sampling frame (seasonality)	Sampling strategy	Sampling scheme	Type of data collection scheme	Average total no. of trips in the reference years		trips to be sampled at	Planned no. trips sampled on shore by MS	Planned total no. trips to be sampled by MS	Time stratification	Achieved number of trips	Achieved no. trips at sea	Achieved no. trips landings on shore	% achieved number of	% achieved number of trips at sea A/P*100	% achieved number of trips on shore
GRE	GRE	2012	Mediterranean Sea and Black Sea	GFCM	L1	Set gillnets targeting DEF	GSA 20	All year	Concurrent-at-market	2	В	183834	0		96	96	Q	0	0	0	0%		
GRE	GRE	2012	Mediterranean Sea and Black Sea	GFCM	L2	Purse seines targeting SPF	GSA 20	All year (except December 16 - February 28)	Concurrent-at-market	2	В	5197	0		80	80	Q	0	0	0	0%		
GRE	GRE	2012	Mediterranean Sea and Black Sea	GFCM	I_3	Trammel nets targeting MCI	GSA 20	All year	Concurrent-at-market	2	В	408828	0		192	192	Q	0	0	0	0%		
GRE	GRE	2012	Mediterranean Sea and Black Sea	GFCM	L4	Set longlines targeting DEF	GSA 20	All year	Concurrent-at-market	2	В	91684	0		160	160	Q	0	0	0	0%		
GRE	GRE	2012	Mediterranean Sea and Black Sea	GFCM	I_5	Trawlers targeting DEF	GSA 20	All year (except June 1 - September 30)	Concurrent-at-market	2	В	6753	0				Q	0	0	0			
GRE	GRE	2012	Mediterranean Sea and Black Sea	ICCAT	I_6	LLD targeting LPF	GSA 20	All year	Concurrent-at-market	2	В	1708	0		90	90	Q	0	0	0	0%		
GRE	GRE	2012	Mediterranean Sea and Black Sea	GFCM GFCM	L1 L2	Set gillnets targeting DEF  Purse seines targeting SPF	GSA 20 GSA 20	All year All year (except December 16 -	Concurrent-at-sea Concurrent-at-sea	1	В	183834	0	48		48 80	Q Q	0	0	0	0%		
			Mediterranean Sea and Black Sea		_			February 28)				5197	_	80									
GRE	GRE	2012	Mediterranean Sea and Black Sea	GFCM	I_3	Trammel nets targeting MCI	GSA 20	All year	Concurrent-at-sea	1	В	408828	0	80		80	Q	0	0	0	0%		
GRE	GRE	2012	Mediterranean Sea and Black Sea	GFCM	L_4	Set longlines targeting DEF	GSA 20	All year	Concurrent-at-sea	1	В	91684	0	60		60	Q	0	0	0	0%		
GRE	GRE	2012	Mediterranean Sea and Black Sea	GFCM	I_5	Trawlers targeting DEF	GSA 20	All year (except June 1 - September 30)	Concurrent-at-sea	1	В	6753	0	128		128	Q	0	0	0	0%		
GRE	GRE	2012	Mediterranean Sea and Black Sea	ICCAT GFCM	L_6 A_1	LLD targeting LPF  Purse seines targeting SPF	GSA 20 GSA 22	All year All year (except December 16 -	Concurrent-at-sea Concurrent-at-market	2	В	1708	0	10		10	a a	0	0	0	0%		
GRE	GRE	2012	Mediterranean Sea and Black Sea  Mediterranean Sea and Black Sea	GFCM	A_2	Travelare torresting DEE	GSA 22	February 28) All year (except June 1 - September 30)	Concurrent-at-market	2	В	38980 50571	0		80		Q	0	0	0			
GRE	GRE	2012	Mediterranean Sea and Black Sea	GFCM	A 3	Trawlers targeting DEF Set gillnets targeting DEF	GSA 22	All year	Concurrent-at-market	2	В	301246	0	_	192	192	0	0	0	0	0%		
GRE	GRE	2012	Mediterranean Sea and Black Sea	GFCM	A 4	Trammel nets targeting MCI	GSA 22	All year	Concurrent-at-market	2	B	1010851	0		288	288	o o	0	0	0	0%		
GRE	GRE	2012	Mediterranean Sea and Black Sea	GFCM	A 5	Set longlines targeting DEF	GSA 22	All year	Concurrent-at-market	2	В	290583	0		192	192	ā	0	0	0	0%		
GRE	GRE	2012	Mediterranean Sea and Black Sea	GFCM	A_6	Pots-Traps targeting MCF	GSA 22	All year	Concurrent-at-market	2	В	64318	0		36	36	q	0	0	0	0%		
GRE	GRE	2012	Mediterranean Sea and Black Sea	GFCM	A_1	Purse seines targeting SPF	GSA 22	All year (except December 16 - February 28)	Concurrent-at-sea	1	В	38980	0	108		108	Q	0	0	0	0%		
GRE	GRE	2012	Mediterranean Sea and Black Sea	GFCM	A_2	Trawlers targeting DEF	GSA 22	All year (except June 1 - September 30)	Concurrent-at-sea	1	В	50571	0	190		190	Q	0	0	0	0%		
GRE	GRE	2012	Mediterranean Sea and Black Sea	GFCM	A_3	Set gillnets targeting DEF	GSA 22	All year	Concurrent-at-sea	1	В	301246	0	40		40	Q	0	0	0	0%		
GRE	GRE	2012	Mediterranean Sea and Black Sea Mediterranean Sea and Black Sea	GFCM GFCM	A_4 A 5	Trammel nets targeting MCI	GSA 22 GSA 22	All year All year	Concurrent-at-sea Concurrent-at-sea	1	В	1010851 290583	0	216 80		216 80	Q	0	0	0	0%		
GRE	GRE	2012	Mediterranean Sea and Black Sea Mediterranean Sea and Black Sea	GFCM	A_5 A 6	Set longlines targeting DEF Pots-Traps targeting MCF	GSA 22 GSA 22	All year	Concurrent-at-sea Concurrent-at-sea	1	В В	290583 64318	0	15		15	Q O	0	0	0	0%		
GRE	GRE		Mediterranean Sea and Black Sea	GFCM	C 1	Trammel nets targeting MCI		All year	Concurrent-at-market	2	B	44373	0	13	72	72	Ö	0	0	0	0%		
GRE	GRE	2012	Mediterranean Sea and Black Sea	GFCM	C_2	Trawlers targeting DEF	GSA 23	All year (except June 1 - September 30)	Concurrent-at-market	2	В	1272	0				Q	0	0	0			
GRE	GRE	2012		GFCM	C_3	Purse seines targeting SPF	GSA 23	All year (except December 16 -	Concurrent-at-market	2	В		0		48	48	Q				0%		
CDE	GRE	2012	Mediterranean Sea and Black Sea Mediterranean Sea and Black Sea	GFCM	C 5	Set longlines targeting DEF	GSA 23	February 28) All year	Concurrent-at-market			1055 14588	0		48 72	72	0	0	0	0	0%		
GRE	GRE	2012	Mediterranean Sea and Black Sea	GFCM	C_5	Set gillnets targeting DEF	GSA 23	All year	Concurrent-at-market	2	B	10513	0		72	72	0	0	0	0	0%		
GRE	GRE	2012	Mediterranean Sea and Black Sea	GFCM	C 1	Trammel nets targeting MCI	GSA 23	All year	Concurrent-at-sea	1	B	44373	0	60		60	Q	0	0	0	0%		
GRE	GRE	2012	Mediterranean Sea and Black Sea	GFCM	C_2	Trawlers targeting DEF	GSA 23	All year (except June 1 - September 30)	Concurrent-at-sea	1	В	1272	0	60		60	Q	0	0	0	0%		
GRE	GRE	2012	Mediterranean Sea and Black Sea	GFCM	C_3	Purse seines targeting SPF	GSA 23	All year (except December 16 - February 28)	Concurrent-at-sea	1	В	1055	0	48		48	q	0	0		0%		
GRE	GRE	2012	Mediterranean Sea and Black Sea Mediterranean Sea and Black Sea	GFCM	C 5	Set longlines targeting DEF	GSA 23	All year	Concurrent-at-sea	1	B	14588	0	48	1	48	0	0	0	0	0%		
GRE	GRE		Mediterranean Sea and Black Sea	GFCM	C 6	Set gillnets targeting DEF	GSA 23	All year	Concurrent-at-sea	1	В	10513	0	48	1	48	a	0	0	0	0%		
GRE	ESP-FRA-ITA-		Mediterranean Sea and Black Sea	ICCAT	A7.C4	LLD targeting LPF	GSAs 22&23	All year	Concurrent at landings and at sea	182	В	8355	5575	86	168	254	Q	62	18	44	24%	21%	26%
GKL	LOF-FRA-ITA-	2012	mediterranean 348 and black 348	ICCAI	A7,C4	LLD targetting LPF	00M0 22023	All year	Concurrent at landings and at sea	102		0333	33/3	00	100	234	۷.	02	10		2476	2170	2076

Ten E	i. Etanji	ing inner	dy to kept suspection															W part	
	-	_						F				Е		Terror Tr.	Part No.	Tanan Pi		***	are Attento
_		1	Name .	_	tanapas	4,000	tunna	Payment and Parameters of the	other se	**********	#14.14.14.14.14.14.14.14.14.14.14.14.14.1		-	nette entire	=		Fine business	- Access	No. occupied
		111			MAIN MAIN	ton one		10 10	-	FREE PROPERTY.	-	÷	÷		÷				
Ē		111		ш	90.0 90.0			10	Ē		-	÷	÷		÷				
Ē		111			Marie Marie	AND THE REAL PROPERTY.		10 10	÷	Part of the control	÷	÷	÷		÷				
	111	111	Address bearing to	111	Maria Maria		+	10		Part of the control Part of the control					÷				
Ē		111		ш	90.0 90.0	Parisa mena Parisa mena Parisa Mari		10 10 10	-		-	÷	÷		÷				
Ē		1111			9018 9018 9018		=	10 10	-	Per a transport	-	1	÷		÷		÷		
		111		1	MALE MALE	epite de de departe part descrito pass		10	Ē	Part of the conflict Part of the conflict Part of the conflict	ž	÷	÷		÷		-		
Ē	-	1111			MAIN MAIN	incom one spinetus one spinetus one spinetus		10 10 10	÷	Part of the control o	ž	Ė	÷		÷				
		ш		ш	Marie Marie	CONTRACTOR		10.		Per a terramonia Per a terramonia	111	-					-		
E		111	Address been but be Address been but be Address been but be		9018 9018 9018			10 10	-	FREE EXTREME		÷	÷		÷				
Ē		1111		Ē	Maria Maria	Control of the Contro	÷	10 10	-	Part of the control	ž	÷	÷		÷		÷		
		ш		ш	Marie Marie			10.	-	Per a terration for a terration		-					-		
Ē		111		ш	90.0 90.0	Application of the second		10				÷	÷		÷				
E		1111			MARK MARK MARK	toni am	-	10	-	-		÷	÷		÷		÷		
		111		***	MAIN MAIN	Total place Total posterior		10	-	Part of the conflict Part of the conflict Part of the conflict	ž	÷	÷		÷		-		
Ē		111		ш	90.0 90.0	Aprilland Aprilland Aprilland Aprilland		10 10 10	i	FOR A STATE OF THE PARTY OF THE	ž	÷	÷		÷				
E		111	Administration for an infection of the contract for an infection o	Ξ	Marie Marie	April Ann		10	Ē	Per a terretor for a terretor for a terretor	ž	÷	÷		÷				
	-	111	inferious beneffen for inferious beneffen for inferious beneffen for		90.0 90.0	entent ententent	=	10	-	÷		÷	÷		÷				
E		111			90.0 90.0	Appellus della	=	10 10 10	-	For a transfer	-	÷	÷		÷				
		111		1111	90.0 90.0	TOTAL SECTION	-	10	-	AND A THE OWNER OF	-						-		
		111		1	MALE MALE	especial especial especial	$\equiv$	10	-	Fig. 1 No. 10 Co.	ž	÷	÷		÷		-		
E		111			90.0 90.0 90.0	Carlo Carlo	=	100 100 100	÷	Per a transfer Per a transfer Per a transfer	ž	÷	÷		÷				
	**	111		111	90.0 90.0	Sales Carlos Sales Carlos Sales Sales Sales Sales	1	10	111	THE PERSONNEL PROPERTY AND ADDRESS OF THE PERSONNEL PROPERTY AND ADDRE	111						-		
	-	111	delication bear that he delication bear that he delication bear that he	1	900.0 900.0	frigat farmen. Safata ballatura Safata ballatura	- 1	10	-	PART A TAXABLE PART A		÷	÷		÷		-		
Ē		111		ш	90.0 90.0	Control of the Contro		10 10 10	-	THE RESIDENCE THE RESIDENCE THE RESIDENCE	ž	÷	÷		÷				
	111	111	Address to a first to Address to a first to	111	MARK MARK	digital sepata di territoria di territoria	1	30.	-	FOR A STATE OFFICE AND ADDRESS OF THE ADDRESS OF TH		-					-		
		111	inferious beneffen for inferious beneffen for inferious beneffen for		90.0 90.0			10	÷	Part of the control for a fine control	ž	ì	÷		÷				
E	**	111		-	90.0 90.0	CONTRACTOR OF THE PARTY OF THE		10	÷	Part of the contract from at the contract from at the contract	i	÷	÷		÷				
		111		1111	90.0 90.0	Secretarias	-	10	-	Part of the control	111						-		
		111		1	MALE MALE	Specialist Special disputation Straphologists		10	-	THE RESIDENCE THE PERSONNEL PROPERTY.	-	÷	÷		÷		-		
Ē		111			Marie Marie			10		Part of the control	-	÷	÷		÷				
Ē		1111		Ξ	MARKET STATES	nymente pro-	=	10 10	-	And a state of the	-	÷	÷		÷		÷		
	-	111	delication beautiful for delication beautiful for delication beautiful for	1	90.0 90.0	Calculus da Calculus da Calculus da	- 1	10	-	FOR STREET,	ž	÷	÷		÷		-		
		111		111	MALE MALE	op oper		100 100	-	-	-	÷					÷		
Ē		1111			90.0 90.0 90.0		-	10 10	-	PART OF THE PART O	-	÷	÷		÷		÷		
		111			90.0 90.0	THE TATAL THE STREET		10	_		_	÷	÷		÷				
		111	Address been but to	111	90.0 90.0	distant personal distant significant distant sengene		100 100	-	Part of the conflict Part of the conflict	ž	÷			÷				
E		1111			90.0 90.0 90.0	Company Co.	-	10	-	- TO -	-	÷	÷		÷		÷		
E	-	111			90.0 90.0 90.0	Constant Con		10 10	-	THE PERSON NAMED IN	-	÷	÷		÷				
		111	inferious beneffen for inferious beneffen for inferious beneffen for		90.0 90.0	COLUMN STREET, STREET, STREET, STREET, STREET, STREET, STREET, STREET, STREET, STREET, STREET, STREET, STREET, STREET, STREET, STREET, STREET, STREET, STREET, STREET, STREET, STREET, STREET, STREET, STREET, STREET, STREET, STREET, STREET, STREET, STREET, STREET, STREET, STREET, STREET, STREET, STREET, STREET, STREET, STREET, STREET, STREET, STREET, STREET, STREET, STREET, STREET, STREET, STREET, STREET, STREET, STREET, STREET, STREET, STREET, STREET, STREET, STREET, STREET, STREET, STREET, STREET, STREET, STREET, STREET, STREET, STREET, STREET, STREET, STREET, STREET, STREET, STREET, STREET, STREET, STREET, STREET, STREET, STREET, STREET, STREET, STREET, STREET, STREET, STREET, STREET, STREET, STREET, STREET, STREET, STREET, STREET, STREET, STREET, STREET, STREET, STREET, STREET, STREET, STREET, STREET, STREET, STREET, STREET, STREET, STREET, STREET, STREET, STREET, STREET, STREET, STREET, STREET, STREET, STREET, STREET, STREET, STREET, STREET, STREET, STREET, STREET, STREET, STREET, STREET, STREET, STREET, STREET, STREET, STREET, STREET, STREET, STREET, STREET, STREET, STREET, STREET, STREET, STREET, STREET, STREET, STREET, STREET, STREET, STREET, STREET, STREET, STREET, STREET, STREET, STREET, STREET, STREET, STREET, STREET, STREET, STREET, STREET, STREET, STREET, STREET, STREET, STREET, STREET, STREET, STREET, STREET, STREET, STREET, STREET, STREET, STREET, STREET, STREET, STREET, STREET, STREET, STREET, STREET, STREET, STREET, STREET, STREET, STREET, STREET, STREET, STREET, STREET, STREET, STREET, STREET, STREET, STREET, STREET, STREET, STREET, STREET, STREET, STREET, STREET, STREET, STREET, STREET, STREET, STREET, STREET, STREET, STREET, STREET, STREET, STREET, STREET, STREET, STREET, STREET, STREET, STREET, STREET, STREET, STREET, STREET, STREET, STREET, STREET, STREET, STREET, STREET, STREET, STREET, STREET, STREET, STREET, STREET, STREET, STREET, STREET, STREET, STREET, STREET, STREET, STREET, STREET, STREET, STREET, STREET, STREET, STREET, STREET, STREET, STREET, STREET, STREET, STREET, STREET, STREET,		10	Ē	Part of the owner.	ž	÷	÷		÷				
Ē		111		ш	90.0 90.0	Aprilanta Aprilanta Aprilanta Aprilanta		10 10 10	i	FOR A STATE OF THE PARTY OF THE	ž	÷	÷		÷				
E	-	1111			90.0 90.0 90.0			10 10 10	÷	-	÷	Ė	Ė		Ė	E	Ė		E
		111		1111	90.0 90.0	CONTROL OF THE PARTY OF T	-	10	-	AND A STATE OF THE PARTY OF THE							-		
Ē	-	111	Adenia bisi Babba Adenia bisi Babba Adenia bisi Babba	1	90.0 90.0	Maria Name Maria Name Maria Name	÷	10 10	-	Per a transfer	-	÷	÷		÷		÷		
E	Ē	1111		E	90.0 90.0 90.0	A COLUMN TO SERVICE A SERV	Ħ	10 10 10	i	See a terresidado See a terresidado See a terresidado See a terresidado	i	Ė	Ė		Ė	E	Ė		Ē
	111	111	Address to a first to Address to a first to	111	MARK MARK	Control Control		30.	-	FOR A THE OWNER.		-					-		
		1111	Andreas de contra des Andreas de contra des Andreas de contra des	Ē	90.0 90.0	Called Codes Called Codes Codes Codes	÷	10 10 10	i		ž	÷	÷		÷		÷		
Ē	***	1111		-	MARK MARK	Same Same		10 10 10	Ē		ž	÷	÷		÷				
Ē		1111			90.0 90.0 90.0	Spinores	Ŧ	10 10 10	Ξ	THE PERSONNEL PROPERTY AND ADDRESS OF THE PERSONNEL PROPERTY AND ADDRESS OF THE PERSON	Ξ	Ξ	÷	Ħ	Ē	E	Ξ		E
	-	111	Adenius benedies be- folgenes benedies be- folgenes benedies be-		MAIN MAIN		÷	10 10 10	-	Per a transfer	-	÷	÷		÷		÷		
Ē	Ė	1111		Ē	90.0 90.0 90.0		Ė	10 10 10	È		Ė	Ė	i		Ė		Ė		
Ē	-	1111			MALE MALE MALE		÷	10 10 10	÷	Part of the control o	-	Ė	÷		Ė	Ē	÷		Ē
		1111			MALE MALE MALE		÷	10 10 10	i		ž	÷	i		i		÷		
Ē	Ė	1111		Ē	90.0 90.0 90.0	enterior	Ė	10 10 10	È		Ė	Ė	i		Ė		Ė		
Ē		1111			MALE MALE MALE		Ħ	10 10 10	Ė	Part of the contract Part of the contract Part of the contract Part of the contract	i	Ė	i		i	Ē			Ē
		1111			MAIN MAIN MAIN	epitatian park	÷	10 10 10	÷	-	ž	÷	÷		÷		÷		
Ē	-	1111			W-1	Total Spinster	÷	10 10 10	÷	Part of the control o	ž	i	÷		÷		÷		
Ē		1111			MALE MALE MALE		Ė	10 10 10	÷	Res of Section 1	÷	Ë	Ė		Ė	Ē	Ė		Ē
Ē		1111			MARK MARK MARK	ORGANISMO	Ħ	10 10	Ε	THE RESIDENCE OF THE PERSON NAMED IN COLUMN 1	Ε	Ε	Ē	Ħ	Ē	Ē	Ē	Ħ	Ē
Ē	Ē	1111		É	90.0 90.0 90.0	Page 10 Table 10 Tabl	Ė	#0 #0	Ė	=	É	Ė	Ė		Ė		Ė		
_		anna	Automore beautiful for		-	College actions		300		the extended						_			

MO.

800

			Authorizonal Sanocratical Services			NAMES OF TAXABLE	700	•	First or Navional Con-	į	•	٠	٠			
		ì		į		rhighter eight man	ś				•	٠	٠			
			Andrews Security Sec		900.0	Separate day	30	-	DO STANSON	-		-				
		ī	Andrews Security Sec		900.0		30	-	DO STANSON			-				
					900.0	Territoria del		-	DO STANSON			-				
				-												
						-	ś	ŧ	•			٠	٠			
									-							
				-		DOM:NOT	30	-	DO A THUMBOUT	-		-	-			
	1		ed sufferness to contract to			***********	ś		•							
							30									
												-				
			ed sufferness to contract to			Street or or the	ś	ı	First or Navional Con-	į	•		٠			
									First or Navional Con-							
			the rest secretary to		-		70		-			-				
						dynam years										
					1241230000											
Ш	П	ı														
Ш												_	_	_		
		Ш														=

Papiti

Table III.C.6 - Achieved length sampling of catches, landings and discards by metier and species

Table III.C.	6 - Achieved le	ngth samp	oling of cate	ches, landings and discards I	y metier and spec	ies						NP years	2011-2013
		•	•	, •								AR year	2012
											Achie	ved length sampling	
MS	MS partcipating in sampling	Bilateral agreement	Sampling Year	Region	RFMO	Fishing ground	Species	Species Group	Metier level 6	From the unsorted catches	From the retained catches and/or landings	From the discards	Achieved no of fish measured at a national level by metier (= J + K + L)
GRE	ESP-FRA-ITA-MTI	No	2012	Mediterranean Sea and Black Sea	ICCAT	BIL95	Xiphias gladius	1	LLD_LPF_0_0_0 SWO	266			266

aviè III.	E.I E LIST OF required	d stocks (Appendix VII)					NP years AR year	2011-2013	
MS	Species	Region	RFMO	Area / Stock	Species Group	Average landings 	Share in EU TAC 	Share in EU landings 	Selected for sampling
GRE	Alopias superciliosus	Maditanaanaa Can and Black Can	GFCM	GSA20, GSA22, GSA23	1	tons 0	% None	0	No
GRE	Alopias vulpinus	Mediterranean Sea and Black Sea  Mediterranean Sea and Black Sea	GFCM	GSA20, GSA22, GSA23	1	0	None	0	No
GRE	Anguilla anguilla	Mediterranean Sea and Black Sea	GFCM	GSA20, GSA22, GSA23	1	6	None	67,5	Yes
GRE	Aristeomorpha foliacea	Mediterranean Sea and Black Sea	GFCM	GSA20, GSA22, GSA23	1	0	None	0	No
GRE	Aristeus antennatus	Mediterranean Sea and Black Sea	GFCM	GSA20, GSA22, GSA23	1	0	None	0	No
GRE GRE	Boops boops Carcharinus plumbeus	Mediterranean Sea and Black Sea Mediterranean Sea and Black Sea	GFCM GFCM	GSA20, GSA22, GSA23 GSA20, GSA22, GSA23	2	7964	None None	68,1	Yes
GRE	Carcharias taurus	Mediterranean Sea and Black Sea	GFCM	GSA20, GSA22, GSA23	1	Ö	None	0	No
GRE	Centrophorus Cetorhinus maximus	Mediterranean Sea and Black Sea Mediterranean Sea and Black Sea	GFCM GFCM	GSA20, GSA22, GSA23 GSA20, GSA22, GSA23	1	0	None None	0	No No
GRE	Coryphaena hippurus	Mediterranean Sea and Black Sea	GFCM	GSA20, GSA22, GSA23	2	4	None	0,1	No
GRE	Coryphaena equiselis Dalatias licha	Mediterranean Sea and Black Sea Mediterranean Sea and Black Sea	GFCM GFCM	GSA20, GSA22, GSA23 GSA20, GSA22, GSA23	1	0	None None	0	No No
GRE GRE	Dicentrarchus labrax Dipturus batis	Mediterranean Sea and Black Sea Mediterranean Sea and Black Sea	GFCM GFCM	GSA20, GSA22, GSA23 GSA20, GSA22, GSA23	2	145	None None	24,7	No No
GRE	Dipturus oxyrhincus	Mediterranean Sea and Black Sea	GFCM	GSA20, GSA22, GSA23	1	0	None	0	No
GRE GRE	Eledone cirrosa Eledone moschata	Mediterranean Sea and Black Sea Mediterranean Sea and Black Sea	GFCM GFCM	GSA20, GSA22, GSA23 GSA20, GSA22, GSA23	2	<200 486	None None	<10% 10.6	No Yes
GRE	Engraulis encrasicolus	Mediterranean Sea and Black Sea	GFCM	GSA20, GSA22, GSA23	1	20481	None	21,8	Yes
GRE GRE	Etmopterus spinax Eutrigla gurnardus	Mediterranean Sea and Black Sea Mediterranean Sea and Black Sea	GFCM GFCM	GSA20, GSA22, GSA23 GSA20, GSA22, GSA23	2	0	None None	0	No No
GRE	Galeorhinus galeus	Mediterranean Sea and Black Sea	GFCM	GSA20, GSA22, GSA23	1	0	None	0	No
GRE GRE	Galeus melastomus Gymnura altavela	Mediterranean Sea and Black Sea Mediterranean Sea and Black Sea	GFCM GFCM	GSA20, GSA22, GSA23 GSA20, GSA22, GSA23	1	0	None None	0	No No
GRE	Heptranchias perlo	Mediterranean Sea and Black Sea	GFCM	GSA20, GSA22, GSA23	1	0	None	0	No
GRE GRE	Hexanchus griseus Illex spp., Todarodes	Mediterranean Sea and Black Sea Mediterranean Sea and Black Sea	GFCM GFCM	GSA20, GSA22, GSA23 GSA20, GSA22, GSA23	2	0 1752	None None	23,9	No Yes
GRE GRE	Istiophoridae	Mediterranean Sea and Black Sea Mediterranean Sea and Black Sea	GFCM GFCM	GSA20, GSA22, GSA23 GSA20, GSA22, GSA23	2	0	None None	0	No No
GRE	Isurus oxyrinchus Lamna nasus	Mediterranean Sea and Black Sea	GFCM	GSA20, GSA22, GSA23	1	0	None	0	No
GRE	Leucoraja circularis	Mediterranean Sea and Black Sea	GFCM	GSA20, GSA22, GSA23	1	0	None	0	No
GRE GRE	Leucoraja melitensis Loligo vulgaris	Mediterranean Sea and Black Sea Mediterranean Sea and Black Sea	GFCM GFCM	GSA20, GSA22, GSA23 GSA20, GSA22, GSA23	2	1072	None None	29,8	No Yes
GRE GRE	Lophius budegassa	Mediterranean Sea and Black Sea Mediterranean Sea and Black Sea	GFCM GFCM	GSA20, GSA22, GSA23 GSA20, GSA22, GSA23	2	2578	None	50,3	Yes No
GRE	Lophius piscatorius Merluccius merluccius	Mediterranean Sea and Black Sea	GFCM	GSA20, GSA22, GSA23	1	12386	None None	0 37,9	Yes
GRE GRE	Micromesistius Mugilidae	Mediterranean Sea and Black Sea Mediterranean Sea and Black Sea	GFCM GFCM	GSA20, GSA22, GSA23 GSA20, GSA22, GSA23	2	400 141	None None	5,2 4,2	No No
GRE	Mullus barbatus	Mediterranean Sea and Black Sea	GFCM	GSA20, GSA22, GSA23	1	4048	None	27,1	Yes
GRE GRE	Mullus surmuletus Mustelus asterias	Mediterranean Sea and Black Sea Mediterranean Sea and Black Sea	GFCM GFCM	GSA20, GSA22, GSA23 GSA20, GSA22, GSA23	2	2458 0	None None	37,8 0	Yes No
GRE	Mustelus mustelus	Mediterranean Sea and Black Sea	GFCM	GSA20, GSA22, GSA23	1	0	None	0	No
GRE GRE	Mustelus punctulatus Myliobatis aquila	Mediterranean Sea and Black Sea Mediterranean Sea and Black Sea	GFCM GFCM	GSA20, GSA22, GSA23 GSA20, GSA22, GSA23	1	0	None None	0	No No
GRE	Nephrops norvegicus	Mediterranean Sea and Black Sea	GFCM	GSA20, GSA22, GSA23 GSA20, GSA22, GSA23	1	1007	None	17,9	Yes
GRE	Octopus vulgaris Odontaspis ferox	Mediterranean Sea and Black Sea Mediterranean Sea and Black Sea	GFCM GFCM	GSA20, GSA22, GSA23 GSA20, GSA22, GSA23	2	4853	None None	45,5	Yes
GRE	Oxynotus centrina	Mediterranean Sea and Black Sea	GFCM	GSA20, GSA22, GSA23	1	Ö	None	0	No
GRE GRE	Pagellus erythrinus Parapenaeus longirostris	Mediterranean Sea and Black Sea Mediterranean Sea and Black Sea	GFCM GFCM	GSA20, GSA22, GSA23 GSA20, GSA22, GSA23	1	1487 4206	None None	43,6 26.8	Yes Yes
GRE	Penaeus kerathurus	Mediterranean Sea and Black Sea Mediterranean Sea and Black Sea	GFCM GFCM	GSA20, GSA22, GSA23 GSA20, GSA22, GSA23	2	2832	None	79,1	Yes No
GRE	Prionace glauca Pristis pectinata	Mediterranean Sea and Black Sea Mediterranean Sea and Black Sea	GFCM	GSA20, GSA22, GSA23 GSA20, GSA22, GSA23	1	0	None None	0	No
GRE	Pristis pristis	Mediterranean Sea and Black Sea	GFCM	GSA20, GSA22, GSA23	1	0	None	0	No
GRE GRE	Pteroplatytrygon violacea Raja asterias	Mediterranean Sea and Black Sea Mediterranean Sea and Black Sea	GFCM GFCM	GSA20, GSA22, GSA23 GSA20, GSA22, GSA23	1	0	None None	0	No No
GRE GRE	Raja clavata Raja miraletus	Mediterranean Sea and Black Sea Mediterranean Sea and Black Sea	GFCM GFCM	GSA20, GSA22, GSA23 GSA20, GSA22, GSA23	1	378	None None	50,0	No No
GRE	Raja undulata	Mediterranean Sea and Black Sea	GFCM	GSA20, GSA22, GSA23	1	0	None	0	No
GRE	Rhinobatos cemiculatus Rhinobatos rhinobatos	Mediterranean Sea and Black Sea Mediterranean Sea and Black Sea	GFCM GFCM	GSA20, GSA22, GSA23 GSA20, GSA22, GSA23	1	0	None None	0	No No
GRE	Rostroraja alba	Mediterranean Sea and Black Sea	GFCM	GSA20, GSA22, GSA23	1		None	ō	No
GRE GRE	Sarda sarda Sardina pilchardus	Mediterranean Sea and Black Sea Mediterranean Sea and Black Sea	GFCM GFCM	GSA20, GSA22, GSA23 GSA20, GSA22, GSA23	2	1316 20388	None None	40,5 28,7	Yes Yes
GRE	Scomber spp.	Mediterranean Sea and Black Sea	GFCM	GSA20, GSA22, GSA23	2	4148	None	27	Yes
GRE GRE	Scyliorhinus canicula Scyliorhinus stellaris	Mediterranean Sea and Black Sea Mediterranean Sea and Black Sea	GFCM GFCM	GSA20, GSA22, GSA23 GSA20, GSA22, GSA23	1	0	None None	0	No No
GRE	Sepia officinalis	Mediterranean Sea and Black Sea	GFCM	GSA20, GSA22, GSA23	2	3553	None	26,2	Yes
GRE GRE	Shark-like Selachii Solea vulgaris	Mediterranean Sea and Black Sea Mediterranean Sea and Black Sea	GFCM GFCM	GSA20, GSA22, GSA23 GSA20, GSA22, GSA23	1	636 1460	None None	24,7 37,2	No Yes
GRE	Sparus aurata	Mediterranean Sea and Black Sea	GFCM	GSA20, GSA22, GSA23	2	101	None	15,3	No
GRE GRE	Sphyrna lewini Sphyrna mokarran	Mediterranean Sea and Black Sea Mediterranean Sea and Black Sea	GFCM GFCM	GSA20, GSA22, GSA23 GSA20, GSA22, GSA23	1	0	None None	0	No No
GRE GRE	Sphyrna tudes	Mediterranean Sea and Black Sea	GFCM GFCM	GSA20, GSA22, GSA23 GSA20, GSA22, GSA23	1	0	None	0	No No
GRE	Sphyrna zygaena Spicara spp.	Mediterranean Sea and Black Sea Mediterranean Sea and Black Sea	GFCM	GSA20, GSA22, GSA23	2	4816	None None	66,5	No Yes
GRE GRE	Squalus acanthias	Mediterranean Sea and Black Sea	GFCM GFCM	GSA20, GSA22, GSA23 GSA20, GSA22, GSA23	1	0	None None	0	No No
GRE	Squalus blainvillei Squatina aculeata	Mediterranean Sea and Black Sea Mediterranean Sea and Black Sea	GFCM	GSA20, GSA22, GSA23	1	ō	None	ō	No
GRE GRE	Squatina oculata Squatina squatina	Mediterranean Sea and Black Sea Mediterranean Sea and Black Sea	GFCM GFCM	GSA20, GSA22, GSA23 GSA20, GSA22, GSA23	1 1	0	None None	0	No No
GRE	Squilla mantis	Mediterranean Sea and Black Sea	GFCM	GSA20, GSA22, GSA23	2	116	None	1,7	No
GRE	Thunnus alalunga Thunnus thynnus	Mediterranean Sea and Black Sea Mediterranean Sea and Black Sea	GFCM GFCM	GSA20, GSA22, GSA23 GSA20, GSA22, GSA23	2	236 159	None 300*	4,9	Yes Yes
GRE	Torpedo marmorata	Mediterranean Sea and Black Sea	GFCM	GSA20, GSA22, GSA23	1	0	None	0	No
GRE GRE	Trachurus Trachurus trachurus	Mediterranean Sea and Black Sea Mediterranean Sea and Black Sea	GFCM GFCM	GSA20, GSA22, GSA23 GSA20, GSA22, GSA23	2	0 7047	None None	0 35,9	Yes Yes
GRE	Trigla lucerna	Mediterranean Sea and Black Sea	GFCM	GSA20, GSA22, GSA23	2	81	None	17,8	No
GRE GRE	Veneridae Xiphias gladius	Mediterranean Sea and Black Sea Mediterranean Sea and Black Sea	GFCM GFCM	GSA20, GSA22, GSA23 GSA20, GSA22, GSA23	2	0 1192	None None	12.8	No Yes
-/			G, GM	22. 40, OU/42, GOA23		1102	TWITE	12,0	
				+			1	1	

Stocks not sampled should be shaded in grey
\*TAC is for all Greek seas

<sup>(1)</sup> The reference period of landings and share in EU landings is 2005-2007) (2) Percentage contribution of MS to Mediterranean landings

Table III.E.2 - Long-term planning of sampling for stock-based variables

	3	gpg																															
																						A	R yea	ar							2012		
MS	Species	Region	RFMO	Area / Stock	Species Group			Αç	ge					Weight					Sex	ratio				Sex	cual i	naturi	ity			F	ecundit	у	
						2008	2009	2010	2011	2012	50 13	2008	2009	2010	2012	2013	2008	2009	2010	2011	2012	2013	2008	2009	2010	2011	2012	2013	2008	2009	2010	2012	2013
GRE	Anguilla anguilla	Mediterranean Sea and Black Sea	GFCM	GSA20, GSA22, GSA23	1	Х				X )	X				Х	Χ					Х	Х					Х	Х		No	t applica	ble	
GRE	Boops boops	Mediterranean Sea and Black Sea	GFCM	GSA20, GSA22, GSA23	2																									No	t applica	ble	
GRE	Eledone moschata	Mediterranean Sea and Black Sea	GFCM	GSA20, GSA22, GSA23	2																									No	t applica	ble	
GRE	Engraulis encrasicolus	Mediterranean Sea and Black Sea	GFCM	GSA20, GSA22, GSA23	1	Х				X )	Χ :	X			Х	Χ	Х				Х	Х	Х				Х	Х		No	t applica	ble	
GRE	Illex spp., Todarodes	Mediterranean Sea and Black Sea	GFCM	GSA20, GSA22, GSA23	2																									No	t applica	ble	
GRE	Loligo vulgaris	Mediterranean Sea and Black Sea	GFCM	GSA20, GSA22, GSA23	2																									No	t applica	ble	
GRE	Lophius budegassa	Mediterranean Sea and Black Sea	GFCM	GSA20, GSA22, GSA23	2																									No	t applica	ble	
GRE	Merluccius merluccius	Mediterranean Sea and Black Sea	GFCM	GSA20, GSA22, GSA23	1	Χ				)		X				Χ	Χ						Х					Χ			t applica		
GRE	Mullus barbatus	Mediterranean Sea and Black Sea	GFCM	GSA20, GSA22, GSA23	1	Х				)	Κ :	Χ				Χ	Χ					Х	Х					Χ		No	t applica	ble	
GRE	Mullus surmuletus	Mediterranean Sea and Black Sea	GFCM	GSA20, GSA22, GSA23	2					)	`					Χ						Х						Х			t applica		
GRE	Nephrops norvegicus	Mediterranean Sea and Black Sea	GFCM	GSA20, GSA22, GSA23	1							X				Χ	Χ					Х	Χ					Х			t applica		
GRE	Octopus vulgaris	Mediterranean Sea and Black Sea	GFCM	GSA20, GSA22, GSA23	2																										t applica		
GRE	Pagellus erythrinus	Mediterranean Sea and Black Sea	GFCM	GSA20, GSA22, GSA23	2																										t applica		
GRE	Parapenaeus	Mediterranean Sea and Black Sea	GFCM	GSA20, GSA22, GSA23	1							X				Χ	Х					Χ	Х					Χ			t applica		
GRE		Mediterranean Sea and Black Sea	GFCM	GSA20, GSA22, GSA23	2																										t applica		
GRE	Sarda sarda	Mediterranean Sea and Black Sea	GFCM	GSA20, GSA22, GSA23	2					)	`					Χ						Χ						Χ			t applica		
GRE	Sardina pilchardus	Mediterranean Sea and Black Sea	GFCM	GSA20, GSA22, GSA23	1	Х				X )	Χ :	X			Х	Χ	Х				Х	Χ	Х				Χ	Χ			t applica		
GRE	Scomber spp.	Mediterranean Sea and Black Sea	GFCM	GSA20, GSA22, GSA23	2																										t applica		
GRE	Sepia officinalis	Mediterranean Sea and Black Sea	GFCM	GSA20, GSA22, GSA23	2																										t applica		
GRE	Shark-like selachii	Mediterranean Sea and Black Sea	GFCM	GSA20, GSA22, GSA23	1						_																				t applica		
GRE		Mediterranean Sea and Black Sea	GFCM	GSA20, GSA22, GSA23	1	Χ				)	Χ .	X				Χ	Χ					Х	Х					Х			t applica		
GRE	Spicara spp.	Mediterranean Sea and Black Sea	GFCM	GSA20, GSA22, GSA23	2						_																				t applica		
GRE	Thunnus alalunga	Mediterranean Sea and Black Sea	GFCM	GSA20, GSA22, GSA23	2	L				)					1	Χ			<u> </u>			Х						Х			t applica		
GRE	Thunnus thynnus	Mediterranean Sea and Black Sea	GFCM	GSA20, GSA22, GSA23	1	Χ				)	X					Χ			<u> </u>			Х						Х			t applica		
GRE	Trachurus	Mediterranean Sea and Black Sea	GFCM	GSA20, GSA22, GSA23	2														<u> </u>												t applica		
GRE	Trachurus trachurus	Mediterranean Sea and Black Sea	GFCM	GSA20, GSA22, GSA23	2														<u> </u>												t applica		
GRE	Xiphias gladius	Mediterranean Sea and Black Sea	GFCM	GSA20, GSA22, GSA23	1					X )	X					Χ					Χ	Χ					Χ	X		No	t applica	ble	

NP Years

2011-2013

Table III.I	L3 - Sampl	ling inten	sity for stock-based	variabl														MP Years	2011-0013
											Employ	Flanned minimum	Flammed minimum. No	Ashironi		Ashironi Na of	Ashirved No. of	All Tree	2012
ws	participating in sampling	Sampling year	Species	Eponios Group	Region	RPMO	Finiting ground	Area/ Steek	Variable (1)	Date sources	president larger (CH)	No of individuals to be measured at a national level	of individuals to be measured at the regional bree!	presision target (CII)	in terget presisten achtered at a regional level?	individuals at a national level	Individuals at the regional level	Number and at material (WSM)	% advisorment regional (100°M/N)
088	Chit	2012	Small emile				All GSAs	Medienerer se	Defrant after sit		(6.8)	a national level Defend after site	regional level	(ca)	reparation.		reportation:		
088	CPE	2012	dimensioners.	2	Stationaram Sea and State Sea	GPOM	GSA 22	GSA 20	way	dauch Louis	2,0%	600							
988	ON	3012	Einders muschale	2	Verlandreen Dealerd Kest Deal	GPCM	08A 22	055.20	-	samples disserts & marke	12.8%	600							
ONE	CPU	3012	Enrada exceptada		Verlandreen Dealerd Kest Deal	GPOM	GSA.22	08A 20		samples dissamb E-marke	2,8%	1000							
ONE	CPE	3012	Storage, Testerolinings	2	Verlandreen Dealerd Kest Deal	GPCM	GSA 22	GSA 20	-	samples dissents E-marke	12,8%	400							
GAR	CPE	3012	allipholiae		Sedenarum Dea and Stath Dea	GPCM	GSA 22	GSA 20	-	samples Strands E-marke	2,0%	Zana or low							
ONE	CPU	3012	Ledge subjects	2	Sediment Tea and Soit Tea	GPOM	GSA 32	08A 20	-	samples dissamb E-marke	12,8%	Sentrosi) 400							
ONE	CPE	3012	Legition busingsman	2	Verlandreen Dealerd Kest Deal	GPCM	GSA 22	GSA 20	-,-	samples dissents E-marke	2,6%	600							
ONE	CPE	3012	Melionia melionia	1	Verlandreen Dealerd Kest Deal	GPCM	GSA 22	GSA 20	-,-	samples Strands E-marke	2,6%	1000							
ONE	CPE	3012	Malan Installar	1	Verlandreen Dealerd Kest Deal	GPOM	GSA 22	GSA 20	-,-	samples dissents E-marke	2,6%	400							
ONE	CPE	3012	Make surroleton	2	Stedismanum Sea and Stack Sea	GPOM	GSA 22	GSA 20	-,-	samples dissents E-marke	2,6%	300							
GNE	CPE	3012	Signifrages manusopirum	1	Stedismanus Dealand Stath Deal	GPOM	GSA 22	08A 20		samples dissamb E-marke	12,8%	790							
ONE	CPE	3012	Onlegeus analyses	2	Stedismanus Dealand Stath Deal	GPOM	GSA 22	GISA 20		deservice E-market	12,8%	500				-			
ONE	CPE	3012	Pagella aydrina	2	Verlandreen Dealerd Kest Deal	GPCM	GSA 22	GSA 20	-,-	samples dissents E-marke	2,6%	400							
ONE	CPE	3012	Paraparana larginario	1	Verlandreen Dealerd Kest Deal	GPOM	GSA 22	GSA 20	-	samples dissents E-marke	12,8%	500							
ONE	CPE	3012	Persona heraltuna	2	Sedimenson Sea and Righ Sea	GPOM	GSA 22	GISA 20	-	samples dissands E-marke	12,0%	500							
GRE	ESP-FRACTS	3012	Earnin survin	2	Sedimenson Sea and South Sea	ICCAT	All GSAs	Medienesen sei	-	samples dissamb E-marke	2,8%	30	130						
ONE	CPS CPS	3012	Sandra plichandus		Stellersman Sea and State Sea	GPCM	OSA 22	GSA 20		samples dissents E-marke	2,6%	1000	-						
GAR	CPE	3012	Source up.	2	Sedimenson Sea and South Sea	GPCM	GSA 22	GSA 20		samples Strands E-marke	2,0%	400	-						
GAR	CPE	3012	Depte officinals	2	Sedimenson Sea and South Sea	GPOM	GSA 22	GSA 20	-	samples	12,8%	260	-						
ONE	CPE	3012	Durb the selector		Stedienaneen Dealerd Nech Dealer	GPOM	GSA 22	GSA 20	-	samples dissants E-marke	12,8%	Zenanchow	-						
ONE	CPE	3012	Solve sulperis		Stationers Deared State Los	GPCM	GSA 32	GSA 20		samples dissamis E-marke	2,6%	Sentrosi) soo							
088	ONE	2012	Soiner son	2	Stationaram Sea and State Sea	GPOM	GSA 22	084.20	-	samples Essenti E-marke	2.0%	600							
088	HIP PRACTI	2012	Demonstrate	2	Stationaram Sea and State Sea	GPOM IGEAT	All GSAs	Medienerer se	_	samples Essenti E-marke	2.0%	- 10	201						
ONE	EIP-FIA.CH	3012	Thomas dynnus		Verlandreen Dealerd Kest Deal	ICCAT	All GSAs	Medienesen sei	_	samples dissamb E-marke	2,8%	30	1967						
988	ONE OF	3012	Danton and Santa	2	Vestimanum Des and Stack Des	GPCM	08A 22	055.20		samples dissents & marke	2.0%	600							
ONE	CPE	3012	Debos tebos	2	Stationaram Sea and State Sea		OSA 22	GSA 20		samples dissamis E-marke	2,6%	600							
988	Care .	3012	Small emile		Stationaram Sea and State Sea	GPOM	AR GISAs	Medienerer se	Defruit after sit	samples	80	Defend after site							
ONE	SAE .	3012	dimensioners.	2	Stationaran Sea and State Sea	GPOM	GSA 20	GSA 20	way	dissands E marke	2,0%	400 400							
	GAE .	3012	Enrada exceptada	1	Verlandreen Dealerd Kest Deal	GPCM	GSA 20	GSA 30	-	samples dissamb E-marke	2,8%	800							
088	GAE .	3012	hiteholise		Verlandreen Dealerd Kest Deal	GPCM	GSA 20	055.20	-	samples deceals I made	2,0%								
ONE	SAE .	3012	Ledge subperio	2	Stationaran Sea and State Sea	GPOM	088.20	GSA 20		samples dissands E-marke	12,0%	Zero or low innings) 200							
ONE	SAE .	3012	Lordina budramar	3	Sedenaran Sea and Sash Sea		GSA 30	GSA 20		samples dissamis E-marke	2,6%	300							
988	GAE .	3012	Metania metania		Verlandreen Dealerd Kest Deal	GPOM	051.20	055.20		samples dissents & marke	2.0%	500							
ONE	GAE .	3012	Malan Installan		Verlandreen Dealerd Kest Deal	GPCM	GSA 20	GSA 20		samples Streets E-marke	2,6%	400							
080	GNE GNE	3012	Make surroleton	2	Verlandreen Dealerd Kest Deal	GPCM	GSA 20	GSA 20	-,-	samples dissents E-marke	2,6%	300							
080	SAE .	3012	Orbert ruberts	2	Stationaran Sea and State Sea	GPOM	088.20	GSA 20	-	samples dissamis E-marke	12,0%	300							
ONE	OM ONE	3012	Paraparana larginairis		Sedenaran Sea and Sash Sea	GPCM	GSA 30	GSA 20		samples dissamis E-marke	12,8%	500							
988	EP-PACE	3012	Sanda sanda	2	Sedimenson Sea and Kinth Sea	ICEAT	All GSAs	Medienanan sa	-	samples dissents & marke	2.0%	Zenarios	120						
ONE	eat FILACIA	3012	Cardina plinhandus	١.	Stedisonarum Dea and Mark Dea	GPCM	058.20	GSA 20		samples dissands E-marke	2,0%	(antique)							
ONE	OME	3012	Country up.	3	Stedisonarum Dea and Mark Dea	GPOM	084.30	GSA 20	-	samples dissents E-marke	2,6%	1000							
ONE	and .	3012	Espie officinals	2	Stellersman Sea and State Sea	GPOM	GSA 20	GSA 20	-	samples dissamb E-marke	12,8%	200	-						
ONE	and .	3012	Dark the selector	1	Stellersman Sea and State Sea	GPOM	GSA 20	GSA 20	-	samples dissents & marke	12,8%	Zenarko	-						
ONE	OME	3012	Springer top.	2	Stedisonarum Dea and Mark Dea	GPOM	084.30	GSA 20		samples dissamb E-marke samples	2,6%	(antings)							
ONE	GRE ESP-PNA(D)	3012	Dumus dynnus	1	Stedismanus Dea and State Dea	GPCM ICEAT	AR CITA	Mediananan sa	-	samples dissands E-marke	2,0%	400 20	1967						
ONE	eat FIA.CO	3012	Dantona maliaranaa	2	Stellersman Sea and State Sea	GPCM	GSA 20	GSA 20		samples dissents & marke	2,0%	20	1967						
GAS GAS GAS	one		Desturas Herburas	2	Sediment Tea and Set Tea Sedimental Tea and Set Tea	GPOM	GEA 20	GEA 20		samples	2.5%		-						
	OME	3012 3012	dissperiment	2	Stedienanean Dealand State Deal	GPCM	GSA 23	GSA 20		dissands E-marke samples	2,6%	400							
GAS	OME	3013	hitsphoridae	1	Stationarum Seauni Sent Sen	агсм	GSA 23	GSA 29		dissands E-market samples	2,6%	Zancorles (antires)							
ONE	OME	3012	Melionio melonio	1	Stedismanus Dealand State Deal	GPCM	GSA 23	GSA 29		dissands E-marke samples	2,6%	800				0			
OME	ONE	3012	Multie herbeise	1	Medienanan Dea and Black Dea	огом	GSA 23	GSA 29		dissands E-market summires	2,0%	400							
ONE	OME	3013	Make surrouteture	2	Understand Sea and Services	GPCM	GSA 23	GSA 29		dissants E-market samples	2,0%	200							
ONE	OME	3013	Paraparanus impirativis	1	Understand Sea and Services	GPCM	GSA 23	GSA 29		dissants E-market samples	12,8%	800							
ONE	EP-PACE	3012	Carolic survisio	2	Understand State of Section	ICCAT	AD CITAL	Mediananan sa	-	Manarak E marke samples	2,0%	Zero or low texture)	130						
GAS	GME .	3013	Dark the selecti	1		огом	GSA 23	GSA 29	-	dissands & market	13,8%	Zenovice							
ONE	OME	3012	Spinerrope.	2	and the last last last last last last last last	GPOM	GSA 23	GSA 29	-,-	daunis E male	2,0%	anings)							
ONE	EP-PACE	3012	Dumus dynnus	1	Management Sea and Mark Sea	ICCAT	AD COSAs	Medienese se	-	samples Essends E marke samples	2,0%	20	1967						
ONE	ONE	3012	Darbona madamenaa	2	Challenger Donat Red Co.	GPOM	GSA 23	GSA 29	-,-	dissands & marke	2,0%								
GAE	CIP-PIACE	3613	Xiphias gladius			ICCAT	NLM .	08403401		Commercial	2,0%	м						mec	
GRE	ED-PLACE				Stationarum Dea and State Dea	ICCAT		68A3A3				36	CSA	-				mes.	
				_	THE RESERVE THE PARTY OF THE PA														

The matter than the second of the second of

Region

Mediterranean Sea and Black Sea

MS

GRE

Variable

group

Capacity

Capacity

Effort

Landings

Landings

Landings

Landings

	NP years	2011-2013
	AR Year	2012
Achieved sample rate (c )	Response rate (c )	CV (c )
0%		
0%		
0%		
0%		
0%		
0%		
0%		
0%		
0%		
0%		
0%		
0%		
0%		

0%

0%

0%

0%

0%

Type of data

collection

scheme (b)

Α

Α

Α

В

В

В

В

В

В

N/A

В

В

В

В

В

В

В

В

Reference

year

Fleet segments

Data sources

Questionnaires

Questionnaires

Questionnaires

Questionnaires

Questionnaires

Questionnaires

N/A

Questionnaires

Questionnaires

Questionnaires

Questionnaires

Questionnaires

Questionnaires

Questionnaires

Questionnaires

ICCAT conversion factors

Fleet register

Fleet register

Fleet register

ND --- --- 0044 0040

Variables

Number of vessels

Number of vessels

kW \* Fishing days

GT \* Fishing days

Numbers of fishing operations

Price by commercial species

Conversion factor per spieces

Numer of hooks, Numbers of lines

Value of landings totale and per comm. species

Live weight of landings total and per specie

Numbers of nets/Length

Numbers of pots, traps

Number of trips

Number of rigs

Soaking time

Days at sea

Hours fished

Fishing days

GT, kW, Vessel Age

<sup>(</sup>b) A - Census; B - Probability Sample Survey; C - Non-Probability Sample Survey

<sup>(</sup>c) DCF data quality requirements have not to be addressed for data which is mandatory to be collected under a different EU legislation. This applies in particular to all capacity data, which are regulated under Commission Regulation No 26/2004, and to the data that are derived from logbooks and sales notes, which are regulated under Council Regulation (EC) No 1224/2009.

Table II	I.F.2 - Conversion factors	NP years	2011-2013
		AR year	2012
MS	Species	Presentation	Conversion factor
GRE	Xiphias gladius	Gilled and gutted	1,12
GRE	Thunnus thynnus	Gilled and gutted	1,13

#### Table III.G.1- List of surveys

AR Year 2012 Year of the survey Relevant international Upload in international Days at sea Max. days Type of Sampling Planned target % achievement no days ---- A/P % % achievement target ---- A/P % Area(s) Period Ecosystem Achieved Achieved MS Name of survey Aim of survey 2011 2012 2013 Мар covered (Month) planned eligible activities ndicators collecte Days at sea Target planning group Mediterranean International Trawl Survey (MEDITS)

Trends of abundance of demersal species GRE 180 0% GSA 20, 22, 23 May-July Fish Hauls Coordination Committee GRE Pan-Mediterranean Pelagic Survey (MEDIAS) Abundance of anchovy and sardine GRE Pan-Mediterranean Pelagic Survey Abundance of anchovy and sardine December 40 fig2 MEDIAS 27% MEDIAS GSA 22 December 70 Echo Km² 31885 fig1 NA 33% 5% Х 40 13 1719 GSA 22 December GRE Pan-Mediterranean Pelagic Survey Abundance of anchovy and sardine Χ 40 70 CTD stations 158 fig1 MEDIAS NA 13 33% 16% 25

NP years

2011-2013

Table IV.A.1 - General overview of aquaculture activities

Table I	IV.A.1 - General overview of	f aquaculture	e activities					NP years	2011-2013
								AR gear	2012
			Fish farming	g techniques			Shellfish farm	ing technique	es
		La	and based farr	ns	Cages				
	Species	Hatcheries	On growing	Combined	Cages	Rafts	Long line	Bottom	Other
MS		and							
		Nurseries							
GRE	Salmon (a)	No	(Yes)	Yes	No				
GRE	Eel (b)	No	No	No	No				
GRE	Sea bass and Sea Bream (c)	Yes	(Yes)	(Yes)	Yes				
GRE	Other marine fish (d)	Yes	(Yes)	(Yes)	Yes				
GRE	Tuna (e)	No	No	No	No				
GRE	Haddock (f)	No	No	No	No				
GRE	Turbot (g)	No	No	No	No				
GRE	Cod (h)	No	No	No	No				
GRE	Mussel (i)	No	No	No	No	Yes	Yes	No	No
GRE	Oyster (j)	No	No	No	No	No	(Yes)	No	No
GRE	Clam (k)	No	No	No	No	No	No	No	No
GRE	Other shellfish (I)	No	No	No	No	No	No	No	No
GRE	Fresh water fish (m)	No	Yes	(Yes)	No				
GRE	Trout (n)	(Yes)	(Yes)	Yes	No				
GRE	Carp (o)	(Yes)	(Yes)	Yes	No				
c) Dicer d) This e) Thun f) Melar g) Psett h) Gadu	no salar ilia anguilla ntrarchus labrax and Sparus aurata row contains all other not listed ma inus thynnus nogrammus aeglefinus ta maxima us morhua is edulis, Mytilus galoprovincialis								
	a edulis, Crassostrea gigas								
	is verucosa or Veneridae								
,									

- (i) Ostrea edulis, Crassostrea gigas
  (k) Venus verucosa or Veneridae
  (l) This row contains all other not listed shellfish species
- (m) This row contains all other not listed fresh water species
- (n) Salmo trutta and ....
- (o) Latin name

(YES)= Segments for which no separate and distinct data exists under existing reporting system, but will be treated and presented separately

Table IV.A.2 - Population segments for collection of aquaculture data

									AR Year	2012
MS	Segment	Reference year	Total population no. (a)  N	Frame population no.  F	Planned sample no. (a)  P	Planned sample rate  P/F*100 (%)	Type of data collection scheme (b)	Achieved no.sample	Achieved Sampled rate  A/F	Achieved Sample rate / Planned sampled rate
GRE	Cages - sea bass & sea bream	2011	318	318	318	100	Α	0		
GRE	Land based farms - Hatcheries & Nurseries- sea bass & seabream	2011	39	39	39	100	Α	0		
GRE	Cages - other marine fish	2011	1	1	1	100	Α	0		
GRE	Land based farms - On growing - Other fresh fish	2011	14	14	8-12	57-86	В	0		
GRE	Land based farms - combined - Carp	2011	9	9	9	100	Α	0		
GRE	Land based farms - combined - Salmon	2011	5	5	5	100	Α	0		
GRE GRE	Land based farms - combined - Trout	2011	94	94	70-80	74-85	В	0		
GRE GRE	Rafts/ Long line - Mussel	2011	553	553	300-400	54-72	В	0		
GRE	Extensive farming -estuaries & lagoons	2011	72	72	30	42	Fixed Panel	0		
			·				·			

NP years

2011-20

<sup>(</sup>a) planned sample can be modified based on updated information on the total population

<sup>(</sup>b) A - Census; B - Probability Sample Survey; C - Non-Probability Sample Survey

<sup>(</sup>c) name of the survey as reported in the NP if applicable. Not mandatory

_	V.A. of Sampling strategy	Aspers	inera menter			_		alt par alt par	eroes en
	ranama ja neud najpede		Betweene	THE RESIDENCE	ATTERNATION OF	Property life	-	Marrianny Marrianno	Suprama (4)
		_					_		Topic and the Assets
									arterior money
							Н		Topic other menution
			-				Н		STATE OF THE REAL PROPERTY.
1	-	21	-						000
									and transference contracts
									Tital Official to Manua
				Redpor				magaza	-
									Service services and a
							Н		Tope of controls
	Newton		Autority words						100 Table 100
			The Contract of the Contract o						
				:			_		rine rine
				Rest poor				Stranger III	reason being above
									Service services and
							Н		Tope of contracts
	Marriera								
			-						
ı									rise one-ray to Asses
		_		Rest parer			_	mangaras.	gen
							_		TOWNS THE
	Trape & Sente	-	-						10
							_		OFFICE STREET
				÷			=		rina Maring to Mana
ı		_		Rest pare			_	manger to	-
		l	l						and the same of the same
		l	l						-
	-		The state of the s		-				10
		l	l	-			H		
		l	l	-			Ħ		Maria de Maria
		Н	$\vdash$	And part				mang-m	_
		l	l	L.			Н		
		l	l						The Table Tol.
ı			-				H		
							-		Service Service
				Autor			Н	Tomaca.	referring to: Mana Francis Service advances
					-		н		ope are to be a
ı									Security, soften & collect reper ofter mercelan
							_		ON THE REAL PROPERTY.
	Table 100		-				Н		-
				American Company			_	mangras	Color on the State of
ı							Н		representation contents
	Name of Street						_		Participan No.
							_		rise rise may be from
				Redpor				magaza	-
ı									Service services and a
									organistic records organization for pro-
١	No. of Concession	-	The Street						70
							-		-
ı				•	-		н		ristarioni dei Atama Pristario Serrey advader
							=		=
ı				*					Special solvent color
ı				٠			_		CONTRACTOR OF PROPERTY
١	The quantum and	***	- marian				-		-
									THE RESERVE THE PARTY OF THE PA
				- American			_	Nonprin.	Colored to Many Colored temp analog
							Н		and the later to the later
ı		l	l	<u> </u>			Ħ		age of a series to part
J	Nonces and		-				Н		THE TAX IN .
1		1							
Į		l	l				Ē		int
		Ш		Paul paul				Stangerine .	American Street
ı		Ι.	l						
ı		l	l				f		THE RESERVE OF THE PARTY OF THE
-	Francis Trans, or			A					70
ı							_		and the contract of the contra
		l	l	Ė			E		de de la composition della com
-		_		Read party				Strangeries	=
				*	-				Security to the second
									one ten se
		877	- Marie and a second				_		TO SECURE AND ADDRESS.
	Territoria de la constanta de						Н		-
	Telephone de la constante de l						н		riskring to Alexa riskring to Alexa riskring bridgy allows
	THE WAY FROM			Part war		_	=		em
	Newson			And pare					Secure secure services
	Normani			Audjanor					
	No de Prese								en ton to
	Normal Printers			*					NAME OF THE PARTY
	Minusers Advances	-		A					The Table 18.
	November (man)	-	Maryan, willows (seekings)					napa.	AND SEASON OF THE PERSON OF TH
	Monthle			A A A A A A A A A A A A A A A A A A A				Sungeras .	and search to peak to the first
	Ministration	-	Minjery will self- symbol and symbol and self- symbol and symbol and self- symbol and symbol	A A A A A A A A A A A A A A A A A A A				Province in	and bearings on your and bearings on the party of the par
	National rivers	-		A A A A A A A A A A A A A A A A A A A					AND SEASON OF THE SEASON OF TH
	Not man of man.  Material to the second of t			* * * * * * * * * * * * * * * * * * *				Strategy (Mr.	and familiary to give the familiary to give the familiary to the familiary to give the given t
	Not made of most			A A A A A A A A A A A A A A A A A A A				many to	And Security of the Security o
	Mariana di Anna							make m	and the control of th
	Market Pales			A A A A A A A A A A A A A A A A A A A				Society in	And make the property of the p
	Not stated the state of the sta			* * * * * * * * * * * * * * * * * * *				State of the state	And with the billion of the billion
	Not contact to		respectation of the control of the c	* * * * * * * * * * * * * * * * * * *				Southprise Contraction of the Co	And with the billion of the billion
	Not seem of the se	-		* * * * * * * * * * * * * * * * * * *					And the state of t
	Not make a finish			A A A A A A A A A A A A A A A A A A A				Translage on	
	Not stated to the state of the			A A A A A A A A A A A A A A A A A A A					And the second s

									Day No. 10.
-	1000000		-						-
-	100-100-2-100-2	41	THE SAME				-		NO.
									Tale
									referring to Manar referred being about
				Asstpace				типрит	
-							_		-
									Territor series a sen representation de pro-
	Andrew Special States of S		-						THE RESERVE AND ADDRESS OF THE PERSON NAMED IN
_				-			_		
					_	_	-	_	AND DESCRIPTION OF THE PERSON NAMED IN
									Title
									referring to Mone referring to Money asked
		-							
									TOWNS THE THE
									and seasons to come
-	PR New W				_		-		ner
									and teachers come
							_		Official to from
									manus broop actor
-							_		_
			ACTION NAME.						
-	Name de repose	40.0	Policy						All outpracts

Table I	V.B.1 - Processing industry	NP years	1							
									AR year	
MS	Segment (a)	Reference year	Total population no.  N	Frame population no. F	Planned sample no.  P	Planned sample rate  P/F*100 (%)	Type of data collection scheme (b)	Achieved no. sample	Achieved Sampled rate  A/F	Achieved Sample rate / Planned sampled rate
GRE	Fish Processing Industry	2011	160	160	160	100%	Α	152	95%	95,00%

<sup>(</sup>a) in case of no stratification, put all the population

<sup>(</sup>b) A - Census; B - Probability Sample Survey; C - Non-Probability Sample Survey

<sup>(</sup>c) name of the survey as reported in the NP if applicable. Not mandatory

Table	IV.B.2 Ë Sampling strategy - Processing indus	try						NP years	2011-2013
								AR Year	2012
MS	Variables (as listed in Appendix XII)	Reference year	Data sources	Type of data collection scheme (a)	Achieved sample rate	Response rate	CV (d)	Other variability indicators (b)	Segments (c)
GRE	Turnover	2011	quest/fin-acc	A	95%	90%			all segments
GRE	Subsidies	2011	quest/fin-acc/ National Authority**	А	95%	90%			all segments
GRE	Other income	2011	quest/fin-acc		90%	90%			all segments
GRE	Wages and salaries of staff	2011	quest/fin-acc		95%	90%			all segments
GRE	Energy costs	2011	questionnaires	В	85%	90%			all segments
GRE	Purchase of fish and other raw material for production	2011	quest/fin-acc/ National Authority**	Α	95%	90%			all segments
GRE	Other operational costs	2011	quest/fin-acc	В	92%	90%			all segments
GRE	Depreciation of Capital	2011	quest/fin-acc	А	95%	90%			all segments
	Financial costs, net	2011	quest/fin-acc	А	95%	90%			all segments
	Extraordinary costs, net	2011	quest/fin-acc	А	95%	90%			all segments
GRE	Total value of assets	2011	quest/fin-acc	A	95%	90%			all segments
GRE	Net Investments	2011	quest/fin-acc	A	95%	90%			all segments
GRE	Debt	2011	quest/fin-acc	A	95%	90%			all segments
	Number of persons employed total	2011	quest/fin-acc/ National Authority**	A	100%	100%			all segments
	Number of persons employed by gender	2011	quest/fin-acc/ National Authority**	A	100%	100%			all segments
	FTE National	2011	quest/fin-acc/ National Authority**	A	100%	100%			all segments
	Number of enterprices (total)	2011			95%	95%			all segments
GRE	1. Ö10	2011	quest/fin-acc/ National Authority**	A	85%	85%			all segments
	2. 11-49	2011	quest/fin-acc/ National Authority**	A	100%	100%			all segments
GRE	3. 50-249	2011	quest/fin-acc/ National Authority**	A	100%	100%			all segments
	4. >250*								
*· Fish n	processing companies with more than 250 employers are not $\epsilon$	visting in Greec	<u> </u>	I.					
	Authority** :Prefectural Chambers of Commerce;Prefectural			nal Food Control Agency	(FFFT):the Hellenic Mini	stry of Rural Developme	ent and Food		
rationa	Additional in Torontal and Thambers of Commerce; Forestata	Directorates or r	Shortes and vetermary corvides, ratio	nari oca control rigoloy	(ET ET), and Figure 10 in the initial	only of Harar Developing	Citt dila i coa		
				<del> </del>					
				<del> </del>					
		<b>†</b>	<del> </del>	<u> </u>					
-		<u> </u>							
-		<u> </u>							
<b>-</b>									
		+		<u> </u>					
				<u> </u>					
		<b>†</b>	<del> </del>	<u> </u>					
<b> </b>		<b>†</b>		<u> </u>					

<sup>(</sup>a) A - Census; B - Probability Sample Survey; C - Non-Probability Sample Survey

<sup>(</sup>b) only in case of Non Probability Sampling, measures of variability other than CV could be provided and explained in the text

<sup>(</sup>c) segments can be reported as "all segments" in the case the sampling strategy is the same for all segments, otherwise MS should specify the segments for which a specific sampling strategy has been used

<sup>(</sup>d) If data are used from SBS (Structural Business Statistics) and CV is not available for some variables, please indicate this by 'N.A. SBS'.

Table V.1 - Indicators to measure the effects of fisheries on the marine ecosystem

MS	Region	Code specification	Indicator	Data required	Data collection
GRE	Mediterranean Sea and Black Sea	1	Conservation status of fish species	Species, length and abundance from surveys	Υ
GRE	Mediterranean Sea and Black Sea	2	Proportion of large fish	Species, length and abundance from surveys	Υ
GRE	Mediterranean Sea and Black Sea	3	Mean maximum length of fishes	Species, length and abundance from surveys	Υ
GRE	Mediterranean Sea and Black Sea	4	Size at maturation of exploited fish species	Individual measurements of age, length, sex and maturity from surveys	N
GRE	Mediterranean Sea and Black Sea	5	Distribution of fishing activities	Position and vessel registration	N
GRE	Mediterranean Sea and Black Sea	6	Aggregation of fishing activities	Position and vessel registration	N
GRE	Mediterranean Sea and Black Sea	7	Areas not impacted by mobile	Position and vessel registration	N
GRE	Mediterranean Sea and Black Sea	8	Discarding rates of commercially exploited species	Species of catches and discards	N
GRE	Mediterranean Sea and Black Sea	8	Discarding rates of commercially exploited species	length of catches and discards	N
GRE	Mediterranean Sea and Black Sea	8	Discarding rates of commercially exploited species	abundance of catches and discards	N
GRE	Mediterranean Sea and Black Sea	9	Fuel efficiency of fish capture	Value of landings and cost of fuel.	N

NP years	
AR Year	
Effective time lag for availability	Time interval for position reports
6 months	NA
6 months	NA
6 months	NA

VI.1 Ë Achieved Data transmission											NP y	years	2011-	2013							
																AR `	<b>Year</b>	20	12		
										Types	of data	a trans	mitted								
MS	Expert group or Project	Species or Fleet segment	Area / Stock	Effort	Species specific effort	Quantities landed	Quantities discarded	CPUE data	Survey data	Length comp landings	Age comp landings	Length comp discards	Age comp discards	Growth	Sexual maturity	Fecundity	Sex ratios	Economic data fleets	Fish processing industry		
GRE																					
GRE																					
GRE																					
GRE															4			-11			
GRE	No doto trans	<del>nission occured for r</del>	nost of the	call.	Data	for p	roces	<b>sing</b> i	ndus	try w	ill be	subm	ittea	tnen	tnere	WIII	je a q	,ali			
GRE	No uata tialisi	IIISSIGII GOGAIGA ISI																			
GRE																					
GRE																					
GRE																					
GRE																					
GRE																					
GRE																					
GRE																					
GRE																					